

Township of King

Zoning By-law for the Schomberg and King City Urban Areas

By-law No. 2017-66

Consolidation – July 3, 2018

Adopted by Council on June 26, 2017

Prepared by WSP for the Township of King

wsp

NOTE: The portions of Zoning By-law 2017-66 that are covered with a blue tone are under appeal to the Local Planning Appeal Tribunal (LPAT Case No.: PL170869) and are not in force. In addition, the entirety of the By-law is under appeal on a site-specific basis limited to the following lands: (1) 13245 Jane Street; (2) 6365 Highway 9; and (3) all of the lands marked as "F- Future Use" on the Schedules.

Preamble (How to Use this By-law)

This Preamble does not form a part of the Zoning By-law but is provided for convenience purposes only.

1. Overview of Zoning By-laws

A Zoning By-law is a detailed municipal by-law that regulates:

- a) the types of land uses and activities that may occur on a property or within buildings; and
- b) the height, location, massing and character of buildings and structures.

The specific matters that may be regulated by a Zoning By-law are outlined in Section 34 of the Ontario <u>Planning Act</u>, as amended. Zoning By-laws are used by most municipalities in Ontario to manage land use compatibility and manage the character and appearance of neighbourhoods and communities. Zoning By-laws are also prepared to implement the policies of a municipality's Official Plan, which establishes goals and policies respecting the types of permitted land uses and desired built form within different geographic areas of the municipality. The Zoning By-law is used to translate these policies into more specific permitted land uses, and requirements for lot and buildings.

A Zoning By-law is primarily implemented through the Building Permit application process. Where a property owner or occupant wishes to construct something on their property, and applies for a Building Permit, the proposal must be consistent with the provisions of the Zoning By-law. If the proposal is not consistent, the applicant can:

- a) rework their proposal so that it complies with the Zoning By-law;
- b) apply for a minor variance to seek relief from the provisions of the Zoning By-law; or
- c) apply for a rezoning (Zoning By-law Amendment) to change their zone or seek major relief from the provisions of the Zoning By-law.

2. Overview of the Zoning By-law for the Schomberg and King City Urban Areas

This Zoning By-law regulates the use of land and buildings and the massing, location, height and character of buildings and structures for all lands within the Schomberg and King City Urban Areas, as designated by the applicable Official Plan.

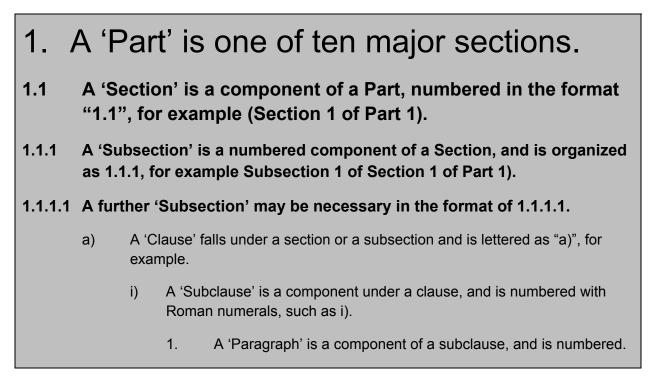
All properties in the Urban Areas of Schomberg and King City, shown on Schedule "A" as the "defined area", are subject to the provisions of this Zoning By-law. The remainder of lands within the municipality is subject to Zoning By-law 74-53, and any amendments passed since that By-law was originally passed in 1974. The Nobleton Urban Area is subject to Zoning By-law 2016-71, as amended.

The Zoning By-law for the Schomberg and King City Urban Areas is structured similarly to other comprehensive Zoning By-laws in Ontario. It contains the following components:

- 1. Administrative provisions are outlined in Part 1. This includes penalties where someone contravenes the requirements of the Zoning By-law, and clauses to govern how the Zoning By-law is to be read and interpreted.
- 2. **Definitions to assist in interpreting the By-law** are contained in Part 2. Definitions are critical to ensuring the Zoning By-law is interpreted consistently and can be understood by all. Accordingly, the Zoning By-law contains hundreds of definitions.
- 3. **General provisions** are provided in Part 3. These provisions will apply depending on the proposed use, or on the characteristics and context of the lot. These provisions include detailed requirements for swimming pools, home occupations, accessory buildings (e.g., detached garages), and many more subjects that will be applicable depending on the context.
- 4. **Parking and loading requirements** are outlined in Part 4, including bicycle parking requirements. Most uses are required to have a certain number of parking spaces provided to accommodate vehicles. Some uses are required to have loading spaces to accommodate. In this By-law, some uses are also required to provide and maintain a certain number of bicycle parking spaces.
- 5. **Part 5 defines the 'zones.'** Part 5 goes hand in hand with Schedule "A", the Zoning Schedule. All lands subject to the By-law are shown on Schedule "A". All lands are also subject to a "zone" which defines permitted uses and lot and building requirements. Other special provisions are shown on Schedule "A".
- 6. Parts 6 through 9 provide the **permitted uses, lot and building requirements** for the Residential Zones, Commercial Zones, Employment Zones and Other Zones, respectively, as delineated on Schedule "A".
- 7. Part 10 includes provisions that bring the Zoning By-law into effect.

All provisions of the By-law are intended to be read in conjunction with one another. It is always important, when reading a Zoning By-law, to identify all applicable provisions throughout the document.

The headings, sections and provisions of this By-law are organized in a hierarchy, as follows:



3. Checking the Zoning and Applicable Provisions for a Property

Zoning By-law users are a diverse audience. Some readers will want to examine how the Zoning By-law addresses a certain issue or regulates a certain use (e.g., how does the Zoning By-law regulate home occupations? In which Zones are apartment buildings permitted?) Other users are responsible for administering the By-law and must understand it in great detail.

Most readers, however, will use a Zoning By-law in order to determine what they are permitted to do on their property. Following is an outline of the steps one may typically take to determine what types of regulations apply to their property:

 Identify a property of interest on Schedule "A": A good first step is to locate the property on Schedule "A". Schedule "A" consists of six maps, including an index map (Schedule A), and the Schedules "A1" to "A6", which illustrate the zoning within one portion of Schomberg (Schedules "A1" and "A2"); and King City (Schedules "A3" through "A6").

To locate a property's zoning, start by identifying the applicable urban area (Schomberg or King City) and refer to the index map (Schedule "A") to identify which of the subsequent maps (Schedule "A1" through "A6") are likely to illustrate the zoning for the property.

Note that the provisions of Section 5 will assist in reading and interpreting Schedule "A".

If the property of interest is not included within the defined area of this By-law, then it is subject to Zoning By-law 74-53, as amended, and not subject to this Zoning By-law. Lands located within Nobleton's Urban Area are subject to By-law 2016-71, as amended.

2. Make a note of what zoning applies to the property on Schedule "A": Once the applicable map included within Schedule "A" is identified, the applicable zoning may now be identified. The zones are identified within thick black boundaries and are also colour-coded in the legend. Make a note of the property's applicable zone symbol (e.g., "R1").

In some cases, the property may have suffices applying to the zone symbol (e.g., a holding symbol (H) or an exception zone, as denoted by a dash followed by a number). Make a note of any suffices that apply.

The property might also fall within an "overlay" – a black hatched area represents that your property is subject to the Regulated Area of either the Toronto and Region Conservation Authority or the Lake Simcoe Region Conservation Authority.

- 3. Check if the property is affected by Schedule "B": Schedule "B" illustrates the wellheads in the urban areas, along with significant threat areas. If the property is within a "Significant Threat Area", make a note of it. There are two maps that form Schedule B: Schedule B1 addresses Schomberg, and Schedule B2 addresses King City. The intent of Schedule "B" is to implement Ontario's <u>Clean Water Act</u> and the applicable Source Protection Plans.
- 4. Check if the property is affected by Schedule "C" (Oak Ridges Moraine Special Provisions for King City). Schedule "C" consists of a series of maps that illustrate special provisions applying to portions of King City. If the property is in Schomberg, it will not be affected by Schedule "C". These schedules relate to provisions for lands affected by the Oak Ridges Moraine Conservation Plan, which is a Provincial Plan aimed at conserving the Oak Ridges Moraine landform. The provisions of Section 3.21 apply to lands affected by these maps.
- 5. Check the permitted uses and regulations applying to your zone: Every property has some base zone applying to it (e.g., R1). For Residential Zones (e.g., R1, R1A, R1B, etc.), there is a list of uses that are permitted on the property in Section 6. For Commercial Zones (e.g., CAS, C1, C2, etc.) there is a list of permitted uses and lot and building requirements in Section 7. For Employment Zones (E1 and E2), the list of permitted uses, lot and buildings requirements are under Section 8, and for all other Zones, these requirements are included in Section 9.

Many properties are subject to a site-specific exception zone, as represented by a dash and a number (e.g., R1-4 is an exception zone). If this is the case, the property has special provisions that apply. These provisions will supersede all other provisions of the Zoning By-law. To find the applicable special provisions, refer to Section 6.5 for Residential zones, 7.5 for Commercial zones, 8.5 for Employment zones and 9.5 for Other zones, and locate the exception number that corresponds with the symbol shown on the property.

If the property's zoning was subject to a holding symbol (H), refer to Section 5.3. A holding symbol indicates that permitted uses will be limited until the holding symbol is lifted by by-law, and this will require the owner to meet certain conditions.

If the property's zoning was subject to the suffix "-SPA", refer to Section 5.4. Special provisions apply to these lands, which are generally in the vicinity of Schomberg's downtown (core) area.

6. **Understanding permitted uses and lot and building requirements:** The permitted uses for each zone are organized in a matrix. The uses permitted on the property are represented by a dot corresponding with the applicable zone symbol. Similarly, the lot and building requirements are organized in a matrix. For each zone, the requirements for lot frontage, front yard setback, rear yard setback, maximum building height, and other requirements are identified.

It is important to read the definitions associated with the terminology used in this Bylaw. All of the uses permitted in this By-law are associated with a definition. Many technical terms are also defined, such as lot frontage, lot coverage, and front yard setback, for example. Where a term is defined, you will see it appear in *italics* in the text for convenience.

7. Locate the other provisions that may apply: The types of uses permitted and lot and building requirements are principally regulated by the zone requirements. However, Section 3 contains provisions that apply to certain permitted uses. For example, there are provisions that are specifically applicable to swimming pools, accessory buildings, home occupations, automobile service stations, and many other uses.

Further, if the property of interest was included in a Significant Threat Area as shown on Schedule "B" (Step 3 outlined previously), the associated general provisions will apply. These provisions restrict the use of certain chemicals and limit land uses and activities in order to help protect our drinking water.

8. **Consider the administrative provisions of the Zoning By-law:** Section 1 of the Zoning By-law contains some provisions that can help the reader understand how to read and use the By-law and what the penalties are for contravening the Zoning By-law. The reader should be familiar with these provisions as they may be essential depending on the specific circumstance.

4. Confirming with the Township

It is always a good idea to consult with the Township about a construction project, as Township staff will help determine whether a proposed project will comply with the applicable provisions of the Zoning By-law. For significant developments, consultation with the Township may also be required.

5. Relationship to Other By-laws, Regulations, Legislation, etc.

The Zoning By-law does not supersede or trump any other legislation, regulations or municipal by-laws. In fact, depending on the proposal or the use of your property, other laws may apply. It is the property owner's responsibility to understand what laws will apply to their land use or their construction project.

The municipality administers other by-laws that are related to this Zoning By-law. For example, the Township administers a sign by-law to regulate signs. This Zoning By-law does not regulate signage. The Township administers a by-law that regulates and provides a process for licensing certain businesses, subject to conditions, such as the Township's Kennel By-law. These by-laws essentially 'build' on the Zoning By-law's requirements, and should be considered "in addition to" the Zoning By-law's requirements.

The laws and regulations of the Province, the Federal Government and other agencies may also apply. Some uses may be subject to Provincial/Federal licensing or regulation. It is not the role of the Zoning By-law to integrate with the regulations or laws of other government. The Township can help to identify what other laws and regulations might apply to a proposed project.

Table of Contents

Pream	ble (H	ow to Use this By-law)	. i
Table o	of Con	itents	/ii
Part 1	Adm	inistration	1
1.1	Title.		1
1.2	Defin	ed Area	1
1.3	Zonir	ng Administration	1
1.4	Com	pliance with this By-law	1
1.5	Certi	ficate of Occupancy	1
1.6	Appli	cations and Plans	1
1.7	Rem	edies	2
1.8	Seve	rability	2
1.9	Inspe	ection of Land, Buildings and Structures	3
1.10	Pena	Ity	3
1.11	Scop	e	3
1.12	Certa	ain Words	3
		eviations	
	-	rams and Illustrations	
		lict	
		tionship to Other By-laws, Legislation, etc	
		sition	
1.1	17.1	Building Permits	
1.1	7.2	Planning Applications	4
1.1	17.3	Automatic Lapse of Transition Provisions	4
1.18	Tech	nical Revisions	4
Part 2	Defir	nitions	6
2.1	Interp	pretation	6
2.2	Defin	ed Terms	6
Part 3	Gene	eral Provisions	47
3.1	Acce	ssory Dwelling Unit	47
3.2	Acce	ssory Uses, Buildings and Structures	18
3.2	2.1 C	General	48

3.2	.2	Setbacks	48
3.2	.3	Height	48
3.2	.4	Lot Coverage	49
3.3	Ame	nity Area Required	49
3.4	Anci	llary Retail	49
3.5	Auto	mobile Service Stations	50
3.6	Auto	mobile Washing Establishment	50
3.7	Bed	and Breakfast	51
3.8	Build	lings to be Moved	51
3.9	Com	mercial Vehicles, Recreational Vehicles and Trailers in Residential Zones	51
3.10	Com	munity Garden	52
3.11	Drive	e-Through	52
3.12	Fron	tage on a Street	53
3.13	Grou	p Homes and Institutional Residences	53
3.14	Heig	ht Exceptions	53
3.15	Hom	e Occupation	54
3.16	Mini	mum Front Yard Setback Reduction in Single Detached Residential Zones	55
3.17	Mod	el Homes	55
3.18	Mult	iple Uses on One Lot	56
3.19	Non	-Conformity and Non-Compliance	56
3.20	Num	ber of Detached Dwellings on One Lot	57
3.21	Oak	Ridges Moraine Conservation Plan Area Special Provisions (Schedule "C")	57
3.2	1.1	General, Transition and Existing Uses	57
3.2	1.2	Area of Influence (Schedule "C1")	60
3.2	1.3	Landform Conservation Area Provisions (Schedule "C2")	60
3.2	1.4	Areas of High Aquifer Vulnerability (Schedule "C3")	61
3.2	1.5	Oak Ridges Moraine Wellhead Protection Areas (Schedule "C4")	61
3.22	Оре	n Product Display	62
3.23	Оре	n Storage	63
3.24	Patio)	63
3.25	Pet I	Day Care	64
3.26	Planting Strips		
3.27	Priva	ate Home Day Care	65

3.28	8 Public Uses Permitted		65
3.29	Renewable Energy Undertaking6		
3.30	Replacement of Existing Single Detached Dwelling68		
3.31	Residential Lot		
3.32	Sea	asonal Commercial Use	66
3.33	Se	cond Dwelling Unit	67
3.34	Sig	ht Triangle	68
3.35	Sw	imming Pools	68
3.36		mporary Construction Uses Permitted	
3.37	Thr	rough Lot	69
3.38	TR	CA and LSRCA Regulated Areas (Schedule "A" Overlay)	69
3.39		es Prohibited	
3.40	Wa	iste Storage	71
3.41	We	ellhead Protection Areas – Clean Water Act (Schedule "B")	71
3.42	Yaı	rd and Setback Encroachments Permitted	75
Part 4	Pai	rking and Loading Requirements	77
4.1	Pa	rking Space Requirements	77
4.2	Ca	Iculation of Required Parking Spaces	82
4.2	2.1	Rounding	82
4.2	2.2	Multiple Uses on a Lot	82
4.2	2.3	Driveways Used as Parking Areas	82
4.2	2.4	Building Additions	82
4.3	De	signation of Accessible Parking Spaces	
4.4		rking Area and Driveway Requirements	
4.4		Parking Space Dimensions and Requirements	
4.4	1.2	Driveways	
4.4		Parking Area Aisles	
4.4		Parking Area Surface	
4.4		Illumination	
4.4		Parking Area Location and Planting Strip	
4.4		Use of Parking Spaces and Areas	
4.5	-	ecial Parking Requirements in the Core Area Zones (CAS and CAK)	
4.6	Loa	ading Area Requirements	86

	4.0		Constal	00
	4.6		General	
	4.6	.2	Rounding	87
	4.6	.3	Multiple Uses on a Lot	87
	4.6	.4	Access	87
	4.6	.5	Loading Space Surface	87
	4.6	.6	Loading Space Location	87
	4.6	.7	Building Additions	88
4	.7	Bicy	cle Parking Requirements	88
	4.7	'. 1	General	88
	4.7	.2	Rounding	88
	4.7	.3	Multiple Uses on a Lot	88
	4.7	.4	Building Additions	89
	4.7	.5	Bicycle Space and Parking Area Requirements	89
Par	t 5	Zon	e Classifications and Zone Maps	90
5	.1	Esta	ablishment of Zones and Zone Symbols	90
5	.2	Zon	ing Map	92
5	.3	Holo	ding (H) Symbol	92
5	.4	Spe	cial Policy Area (-SPA) Suffix (Schomberg)	93
5	.5	Zon	ing Map Interpretation	94
	5.5	5.1	Zone Symbols	94
	5.5	.2	Site Specific Exception Zones (-X)	94
	5.5	.3	Conservation Authority Regulation Limit Overlay on Schedule "A"	94
	5.5	.4	Zone Boundaries	95
Par	t 6	Res	idential Zones	96
6	.1	List	of Residential Zones	96
6	.2	Per	mitted Uses	97
6	.3	Lot	and Building Requirements	99
6	.4	Res	idential Zone Provisions 1	03
	6.4	.1	Special Attached Garage Requirements in the R1A Zone 1	03
6	.5	Res	idential Zone Exceptions 1	04
Par	t 7	Con	nmercial Zones 1	30
7	.1	List	of Commercial Zones 1	30

7.2	Pe	rmitted Uses	130
7.3	Lot	and Building Requirements	134
7.4	Со	mmercial Zone Provisions	135
7.4	4.1	Lot Area Exception (C2 Zone)	135
7.4	4.2	Yard Exception Buffering (C3 Zone)	135
7.5	Со	mmercial Zone Exceptions	136
Part 8	Em	iployment Zones	150
8.1	Lis	t of Employment Zones	150
8.2	Pe	rmitted Uses	150
8.3	Lot	and Building Requirements	152
8.4	Em	ployment Zone Provisions	152
8.4	4.1	Parking Restricted	152
8.4	1.2	Yard Abutting Residential Zone	152
8.4	1.3	Residential Use Prohibited	153
8.4	1.4	Gate House (E2 Zone Only)	153
8.5	Em	ployment Zone Exceptions	153
Part 9	Otł	ner Zones	161
9.1	Lis	t of Other Zones	161
9.2	Pe	rmitted Uses	161
9.3	Lot	and Building Requirements	163
9.4	Oth	ner Zone Provisions	164
9.4	4.1	Existing Uses in the F Zone	164
9.4	1.2	Existing Uses to Continue (EP Zone)	164
9.5	Oth	ner Zone Exceptions	164
Part 10) E1	ffective Date	167
10.1	By-	-laws Repealed	167
10.2	Eff	ective Date	167

Part 1 | Administration

1.1 Title

This By-law may be cited as the "Zoning By-law for the Schomberg and King City Urban Areas."

1.2 Defined Area

- a) This By-law applies to all lands designated on Schedule "A."*
- b) The lands subject to this By-law, as delineated on Schedule "A"*, are hereinafter referred to as the *defined area*. The *defined area* is considered to consist of lands within the urban area boundaries of Schomberg and King City.

*NOTE: The delineation of the F (Future Use) zone and all provisions which apply to the F (Future Use) zone remain under appeal.

LPAT Appeal: PL170869

1.3 Zoning Administration

This By-law shall be administered by a *person* designated from time to time by *Council*.

1.4 Compliance with this By-law

- a) No *person* shall *use* any land, *building* or *structure*, or *erect* any *building* or *structure*, except in accordance with the provisions of this By-law.
- b) No *person* shall change the purpose of which any land or *building* is *used* or *erect* any new *building* or *addition* to any existing *building* or sever any lands from an existing parcel if the effect of such action is to cause the original adjoining or remaining *buildings* or lands to be in contravention of this By-law.

1.5 Certificate of Occupancy

No change may be made in the *use* of any land or the *use* of any *building* or *structure* unless a Certificate of Occupancy is obtained from the *Municipality*.

1.6 Applications and Plans

A Certificate of Occupancy shall be applied for, and coincident with, every application for a building permit, in accordance with the following provisions:

a) Every application for a Certificate of Occupancy shall be accompanied by plans, in duplicate, drawn to an appropriate scale as required by the building inspector or other

designated official of the *Municipality* based upon an actual survey by an Ontario Land Surveyor showing:

- i) the true shape and dimensions of the *lot* to be *used*, and upon which it is proposed to *erect* any *building* or *structure*;
- ii) the proposed location, *height* and dimensions of the *building*, *structure* or work in respect of which the permit is applied for;
- iii) the location of every *building* or *structure* already erected on or partly on such *lot*, and the location of every *building* upon contiguous *lots*;
- iv) the proposed location of *parking spaces*, *loading spaces*, bicycle parking areas, *driveways* and *landscaping* areas including *planting strips*; and
- v) other such information as may be necessary to determine whether or not every such *building*, *structure* and work conforms with the requirements of this By-law.
- b) Every such application shall be signed by the registered owner of the *lot* or by the owner's agent duly authorized thereunder in writing and by the *building inspector* or other designated official of the *Municipality*, and every application shall set forth in detail the current and proposed *use* of the *lot* and any *building* or *structure* thereon, together with all information necessary to determine whether or not every such proposed *use* of *land*, *building* or *structure* conforms with the requirements of this By-law.

1.7 Remedies

In case any *building* or *structure* is or is proposed to be *erected*, *altered*, reconstructed, *extended* or *enlarged*, or any *building* or *structure* or part thereof is or is proposed to be *used*, or any land is or is proposed to be *used*, in contravention of any requirements of this By-law, such contravention may be restrained by action at the instance of any ratepayer of the *Municipality* pursuant to the provisions of the <u>Planning Act</u>, as amended, in that behalf.

1.8 Severability

If any section, subsection, clause or other provision of this By-law including anything contained in the Schedules attached hereto, is for any reason declared by a court of competent jurisdiction to be invalid, the same shall not affect the validity of the By-law as a whole or any part thereof other than the section, subsection, clause or other provision so declared to be invalid and it is hereby declared to be the intention that all the remaining sections, subsections, clauses and other provisions of this By-law shall remain in full force and effect until repealed, notwithstanding that one or more provisions thereof shall have been declared to be invalid.

1.9 Inspection of Land, Buildings and Structures

The *building inspector* and *by-law enforcement officer* are hereby authorized to enter at all reasonable hours for the purposes of inspection upon any property or *premises*.

1.10 Penalty

Every *person* who contravenes a provision of this By-law and, if the *person* is a corporation, every director or officer of this corporation who knowingly concurs in the contravention, is guilty of an offence and on conviction is liable to fines under the <u>Planning Act</u>, as amended.

1.11 Scope

In their interpretation and application, the provisions of this By-law shall be held to be the minimum requirements adopted for the promotion of the public health, safety convenience or general welfare.

1.12 Certain Words

In this By-law, words used in the present tense include future; words in the singular number include the plural; words in the plural include the singular number; and the word "used" includes "arranged, designed or intended to be used"; the word "shall" is mandatory and not directory.

1.13 Abbreviations

In this By-law:

- a) "m" means metres;
- b) "ha" means hectares; and
- c) "m²" means square metres.

1.14 Diagrams and Illustrations

Unless explicitly stated otherwise, diagrams and illustrations used in this By-law are provided for convenience purposes only and do not form part of this By-law.

1.15 Conflict

In the event of a conflict or difference between any provisions of this By-law, then the provisions that are most restrictive shall apply.

1.16 Relationship to Other By-laws, Legislation, etc.

a) Nothing in this By-law shall serve to relieve any *person* from any obligation to comply with the requirements of any other By-law of the *Municipality* or any law or regulations

of the *Region*, the Toronto and Region Conservation Authority, the Lake Simcoe Region Conservation Authority, the *Province* or the Government of Canada.

- b) In the event of conflict between this By-law and any other by-law, regulation or law, the more restrictive requirements shall apply.
- c) Where there is a conflict between this By-law and the <u>Oak Ridges Moraine</u> <u>Conservation Act</u> or the Oak Ridges Moraine Conservation Plan (Ontario Regulation 140/02 or its successor), the Oak Ridges Moraine Conservation Plan and Act prevails.

1.17 Transition

1.17.1 Building Permits

- a) Nothing in this By-law shall prevent the *erection* of a *building* or *structure* in accordance with a building permit application submitted prior to the date of passing of this By-law, provided the building permit is in accordance with all prior zoning by-laws that affected the *lot* before this By-law came into effect.
- b) This By-law is deemed to be modified to the extent necessary to permit a *building* or *structure* that is *erected* in accordance with clause a) of this subsection.

1.17.2 Planning Applications

- a) Nothing in this By-law shall prevent the *erection* of a *building* or *structure* in accordance with any minor variance, site plan, consent, plan of subdivision or plan of condominium that has been submitted and deemed complete by the *Municipality*, or approved or conditionally approved by the relevant approval authority before the passing of this By-law, provided the application complies with all prior zoning by-laws that affected the *lot* before this By-law came into effect.
- b) This By-law is deemed to be modified to the extent necessary to permit a *building* or *structure* that is *erected* in accordance with clause a) of this subsection.

1.17.3 Automatic Lapse of Transition Provisions

a) Section 1.17 shall lapse and is deemed to be deleted three years after the date of passing of this By-law. For clarity, this provision shall not require an amendment to this By-law to take effect.

1.18 Technical Revisions

Provided the purpose, effect, intent and meaning of this By-law are in no way altered or affected, the following technical revisions to this By-law are permitted without a Zoning By-law Amendment:

- a) Additions to and revisions of technical information on the schedules, including but not limited to: topographic information, road labels, notes, legends, colours, shading and title blocks;
- b) Corrections to punctuation, grammar, typographic, spelling or mathematical calculation errors;
- c) Changes to illustrations and diagrams which do not form an operative part of the Bylaw as provided by Section 1.14; and
- d) To give effect to the lapse of transitional provisions in accordance with subsection 1.17.3 of this By-law.

Part 2 | Definitions

2.1 Interpretation

- a) For the purpose of this By-law, all words shall carry their customary meaning, as defined in the Webster's New World Dictionary, except for those defined hereinafter in section 2.2.
- b) In the event of conflict, *Council*, in consultation with the *Zoning Administrator*, shall have sole discretion for interpreting the meaning of words.
- c) For convenience purposes only, the terms defined in section 2.2 are *italicized* throughout this By-law.

2.2 Defined Terms

The following index is provided for convenience only and does not form part of this By-law.

A
Abattoir 10
Accessory Building or Structure 10Accessory
Use 10
Addition 10
Adult Entertainment Establishment 10
Agricultural Use 11
Alter 11
Alternative Energy Facility 11
Amenity Area 11
Ancillary Retail 11Area of High Aquifer
Vulnerability 11
Area of Influence 11
Art Gallery 12
Attached 12
Automobile Body Repair Garage 12
Automobile Repair Garage 12
Automobile Sales and Service
Establishment 12
Automobile Service Station
Automobile Washing Establishment 12

Bake Shop	12
Bakery	

В

13
13
13
13
13
13
14

С

Carport	
Cemetery	14
Child Care Centre	14
Clinic	14
Club	14
Cogeneration Facility	14
Commercial Greenhouse	
Commercial School	15
Commercial Use	15
Commercial Vehicle	15
Committee of Adjustment	15
Community Centre	
Community Garden	15
Conservation Use	
Convenience Retail Store	15
Council	15
Custom Workshop	
•	

D

Day Spa	
Deck	
Defined Area	
Dense Non Aqueous Phase Liquid	
District Energy Facility	
Drive-through	
Driveway	
Drugless Practitioner	
Dry Cleaning Distribution Depot	
Dry Cleaning Establishment	
	•
Accessory Dwelling Unit	17
Apartment Dwelling	
Apartment Dwelling Unit	18
Cluster Townhouse Dwelling	
Duplex Dwelling	
Duplex Dwelling Unit	
Dwelling Unit	
Linked Dwelling	
Live-Work Dwelling Unit	18
Second Dwelling Unit	18
Semi-Detached Dwelling	19
Semi-Detached Dwelling Unit	19
Single Detached Dwelling	19
Street Townhouse Dwelling	19
Townhouse Dwelling	
Townhouse Dwelling Unit	19
Triplex Dwelling	
Triplex Dwelling Unit	19

Ε

Encroach Enlargement	19
Erect	19
Established Grade	-
Existing	20
Extension	

Feed Mill	20
Financial Establishment	21
First Storey	21
Fitness Centre	21
Floodproofing Standard	21
Floor Area	21

Floor Space Index21G

Garden and Nursery Sales and Supply	
Establishment	22
Grade	22
Gross Floor Area	22
Ground Floor Area	22
Group Home	22

Н

Hazardous Lands	22
Hazardous Sites	22
Hazardous Substances	22
Hazardous Waste	23
Heavy Industrial Use	23
Heavy Manufacturing Establishment	23
Heavy Service Shop	23
Height	24
Home Occupation	
Hospital	24
Hotel	25
Hydrologically Sensitive Feature	25

I, J

Institutional Residence25	5
---------------------------	---

Institutional Use	25K
Kennel	25
Key Natural Heritage Feature	26

L

Landform Conservation Area	26
Landscaping	26
Light Industrial Use	26
Light Manufacturing Establishment	26
Light Service Shop	27

27
27
27
28
28
28
28
28
28
29
29
29
29
29
30
30
30
30

Μ

Main Building	30
Main Wall	31
Major Recreational Use	31
Medical Practitioner	31
Mixed-Use Building	31
Mobile Home	31
Model Home	31
Motel	31
Motor Vehicle	31
Municipality	31

Ν

Non-complying	32
Non-conforming	
Nursery	32

0

Oak Ridges Moraine Conservation Plan

Area	. 32
Obnoxious Use	. 32
Office	. 32
Open Product Display	. 32
Open Storage	. 32

Organic Solvent	32
-----------------	----

P, Q

Parking Aisle	
Parking Area	
Parking Space	
Patio	
Pavilion	
Person	
Personal Service Shop	34
Pervious Surface	
Pet Day Care	34
Pet Grooming Establishment	
Place of Assembly	34
Place of Entertainment	35
Place of Worship	35
Planting Strip	35
Porch	35
Porte Cochère	35
Power Generation Facility	35
Premises	36
Principal	36
Printing Establishment	36
Private Garage	36
Private Home Day Care	36
Private Park	36
Private School	36
Province	36
Public Authority	36
Public Park	37
Public Parking Lot	37
Public School	37

R

Recreational Use	37
Recreational Vehicle	37
Region	37
Reserve	37
Residential Use	38
Restaurant	38
Retail Store	38
Retail Warehouse	38
Retirement Home	38

Part 2 | Definitions

Risk Management	Plan	38
-----------------	------	----

S

Sanitary Sewer
Seasonal Commercial Use
Settlement Area
Shopping Centre
Sight Triangle
Significant Threat Area
Site Alteration
Site Plan
Special Policy Area
Stacking Lane
Stacking Space
Step Back
Storage Depot
Storey
Storm Sewer or Drainage 41
Street
Street Line
Structure
Studio
Supermarket
Swimming Pool
5Winning 1 001

Т

Take-out Restaurant	42
Taxi Dispatch Office	42
Taxi Station	42
Terrace	43
Tourist Information Centre	43Trail
	43
Trailer	43
Transportation, Infrastructure and Ut	tilities
43Truck or B	us Terminal
	44

U

Undertaking Establishment	44
Use	44

V	
Veterinary Clinic	.44

W, X

Walkout Basement	44
Warehouse	44
Waste Containment Structure	45
Waste Disposal Facility	45
Water Supply	45
Watercourse	45
Wayside Pit or Wayside Quarry	45
Wellhead Protection Area	45

Υ

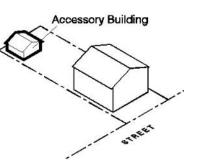
Yard	45
Exterior Side Yard	45
Front Yard	46
Interior Side Yard	46
Rear Yard	46
Side Yard	46

Ζ

Zone	46
Zoning Administrator	46

In this By-law, unless the context otherwise requires,

- **1. Abattoir:** means *premises* where animals are slaughtered for the purposes of processing or rendering.
- 2. Accessory Building or Structure: means a detached *building* or *structure* that is not *used* for human habitation, but the *use* of which is naturally and normally incidental to, subordinate to or exclusively devoted to a *principal use* or *building* and located on the same *lot* therewith, and includes a detached *private garage* or a *carport*.
- 3. Accessory Dwelling Unit: see dwelling.
- 4. Accessory Use: means a *use* naturally and normally incidental to, subordinate to, and exclusively devoted to, a *principal use* and located on the same *lot* as the *principal use*.
- **5. Addition:** means, in reference to a *building* or *structure*, an expansion of the *building* or *structure*.
- 6. Adult Entertainment Establishment: means *premises* or part thereof, used in the pursuance of a trade, calling, business or occupation, if:
 - a) goods or services appealing to or designed to appeal to erotic or sexual appetites or inclinations, and shall include, without limiting the generality of the foregoing, the sale of goods, services or entertainment in which partial or complete nudity is a feature or characteristic; and/or
 - b) services appealing to or designed to appeal to erotic or sexual appetites or inclinations, including body rubs, but excluding any services offered or solicited for the purpose of medical or therapeutic treatment and performed or offered by persons otherwise duly qualified, licensed or registered to do so under the laws of the *Province*.



- 7. Agricultural Use: means growing crops, including nursery and horticultural crops; raising livestock and other animals, including poultry and fish, for food and fur; raising equines; animal hospitals, kennels and boarding stables; aquaculture; and agro-forestry and maple syrup production. For the purposes of clarity, an *agricultural use* does not include a *garden and nursery sales and supply establishment* or any other *use* that is defined separately by this By-law.
- 8. Alter: means, in reference to a *building* or *structure*, any change in a bearing wall or partition column, beam, girder or other supporting member of a *building* or *structure* or any increase in the area or cubic contents of a *building* or *structure*. Alteration shall have a corresponding meaning.
- 9. Alternative Energy Facility: means a facility for the generation of energy from sources of energy or energy conversion processes that significant reduce the amount of harmful emissions to the environment (air, earth and water) when compared to conventional energy systems.
- 10. Amenity Area: means an outdoor space, unobstructed by *buildings* or *structures*, which is directly accessible to the *dwelling*, is not located in the *front yard* or *exterior side yard*, and is designed and intended to be used as passive or active recreational space for the residents of a *dwelling unit* or provided for communal use by residents of a *dwelling*. This may include a private or communal *deck*, *seating area*, *patio*, *balcony*, *terrace*, play area, sports facility such as a tennis court, fitness area, lounge and *swimming pool*. No portion of an *amenity area* shall be used as a *parking area* or as a *driveway*.
- **11. Ancillary Retail:** means the part of a *building* or *structure* used for the *accessory* retail sale of goods or items produced on the *premises* in accordance with the provisions of this By-law.
- **12. Apartment Dwelling:** see *dwelling*.
- **13.** Area of High Aquifer Vulnerability: means an area of high aquifer vulnerability as described by the Oak Ridges Moraine Conservation Plan and as delineated on Schedules "C3" of this By-law.
- **14. Area of Influence:** means lands within the *Oak Ridges Moraine Conservation Plan Area* that relate to *key natural*

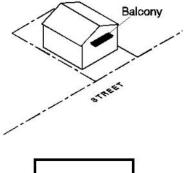
heritage features or *hydrologically sensitive features* as defined herein and as delineated on Schedule "C1" of this By-law.

- **15. Art Gallery:** means *premises* or part thereof used for the display or sale of finished artwork.
- **16. Attached:** means a *building* or *structure* that is otherwise complete in itself, which has a wall or walls shared in common with an adjacent *building* or *buildings* and/or depends upon an adjacent *building* or *buildings* for structural support.
- 17. Automobile Body Repair Garage: means a *building* or place used as a *motor vehicle* repair shop including auto body repairs and spray painting and where automobile fuels or lubricants may be stored or kept for sale and where mechanical repairs may be carried on and which may include an *automobile washing establishment* as an *accessory use*. An automobile body repair garage shall not include the sale of *motor vehicles*.
- **18. Automobile Repair Garage:** means a *building* or place *used* for the mechanical repair of *motor vehicles* is carried out and where the provision of fuels or lubricants is incidental to the *principal use* and which may include an *automobile washing establishment* as an *accessory use*.
- **19. Automobile Sales and Service Establishment:** means *premises used* for the display, sale, lease or rental of new and/or used *motor vehicles*, and which may include an *automobile washing establishment* and *automobile repair garage* as *accessory uses*. An automobile sales and service establishment shall not include a *scrap yard*.
- 20. Automobile Service Station: means *premises* where gasoline or other motor fuels are kept for sale and for delivery directly into a *motor vehicle* and which may include a *convenience retail store*, *automobile washing establishment* and/or *take-out restaurant* as *accessory uses*. An automobile service station shall not include the sale of *motor vehicles*.
- 21. Automobile Washing Establishment: means a *building* or part thereof used for the operation of automobile washing equipment which is automatic, semi-automatic and/or coin operated.
- **22. Bake Shop:** means a *building* or part thereof wherein the *principal* activity is the retailing of baked goods, including

incidental baking of products for retail sale on the *premises* only.

- 23. Bakery: means a *building* or part thereof wherein the *principal* activity is the baking of goods, including the preparation, storage, wrapping and packing and other activities associated with the preparation for sale and distribution.
- 24. Balcony: means a platform with or without roofs and with or without foundation *attached* to, and extended horizontally from, one or more *main walls* of a *dwelling* with access to the platform exclusively from within the *dwelling*.

25. Basement: means one or more *storeys* of a *building* located below the *first storey*. See also the definition for *walkout basement*.

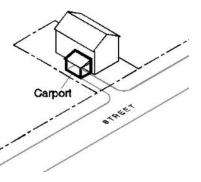




26. Bed and Breakfast: means an accessory use within an existing single detached dwelling that is the principal residence of the proprietor of the establishment that provides sleeping accommodation (including breakfast and other meals, services, facilities and amenities for the exclusive use of guests) for the traveling or vacationing public in up to three guest rooms.

- 27. Building: means any *structure* whether temporary or permanent, *used* or built for the shelter, accommodation or enclosure of persons, animals, materials or equipment. Any tent, awning, bin, bunk or platform, silo, vessel or vehicle used for any of the said purposes shall be deemed a *building*.
- 28. Building Inspector: means the officer or employee of the *Municipality* from time to time charged by the *Municipality* with the duty of administrating the provisions of the Building By-law and/or the <u>Building Code Act</u>, 1992, as amended.
- **29.** Building Supply and Equipment Depot: means *premises used* for the storage, sale, rental and lease of equipment and supplies used in construction.

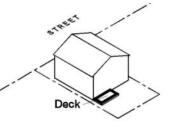
- **30. By-law Enforcement Officer:** means the officer or employee of the *Municipality* from time to time charged by the *Municipality* with the duty of administering and/or enforcing the provisions of all municipal by-laws.
- **31. Carport:** means a roofed *structure* intended for the temporary storage of a *motor vehicle* built in conjunction with and *attached* to a *dwelling*. No more than two (2) sides may consist of a solid or enclosed wall, nor shall there be any type of door where the automobile enters. A carport shall only be attached to the *dwelling* on one side, and for the purposes of clarity, a breezeway, *porte cochère* or similar architectural feature of a *building* shall not be considered a carport.
- **32. Cemetery:** means a cemetery as defined by the <u>Funeral</u>, <u>Burial and Cremation Services Act</u>, 2002, as amended.
- **33.** Child Care Centre: means a child care centre as defined in the <u>Child Care and Early Years Act</u>, 2014, as amended.
- **34. Clinic:** means *premises used* by qualified *medical practitioners*, dentists, osteopaths or other *drugless practitioners*, having treatment rooms, laboratories, administrative *offices*, waiting rooms and facilities for at least one practitioner and used for the public or private medical, surgical, physio-therapeutic or other human health purpose.
- **35. Club:** means *premises used* as a meeting place for members of an organization and includes a lodge, athletic or recreational club, social club, a fraternity or sorority house, legion and a labour union hall.
- **36.** Cluster Townhouse Dwelling: see *dwelling*.
- **37. Cogeneration Facility:** means a *building* or *structure* or parts thereof *used* for the generation of electricity or mechanical power and thermal energy (heating or cooling) from one fuel source in the same facility.
- **38. Commercial Greenhouse:** means a *building* for the growing of flowers, fruits, vegetables, plants, shrubs, trees and similar vegetation which are not necessarily transplanted outdoors on the same *lot* containing such commercial greenhouse, but are sold directly from such *lot* at wholesale or retail. **See also the definition for Farm** *Greenhouse.*



- **39. Commercial School:** means a *school* of seven or more pupils conducted for gain in such fields as academics, arts, crafts, *motor vehicle* driving, language, 15odeling, hairdressing, gymnastics, beauty, culture, dancing, music, golf, yoga, martial arts, photography, business or trade, engineering, computer technology and any other such specialized school conducted for gain. A commercial school does not include any other *use* as defined herein.
- **40. Commercial Use:** means the *use* of land, *buildings* or *structures* for the purpose of buying and selling commodities, and supplying of services as distinguished from such *uses* as manufacturing or assembling of goods, warehousing, transport terminals, construction and other similar *uses*.
- **41. Commercial Vehicle**: means a *motor vehicle* having permanently attached thereto a truck or delivery body and includes ambulances, hearses, casket wagons, fire apparatus, buses and tractors used for hauling purposes.
- **42. Committee of Adjustment:** means the Committee of Adjustment for the *Municipality* as constituted by the By-law of Council pursuant to Section 44 of the <u>Planning Act</u>, as amended.
- **43. Community Centre:** means any tract of land, or *building* or *buildings* or any part of any *buildings used* for community activities whether *used* for commercial purposes or not.
- 44. **Community Garden:** means a communal garden provided for the sole use of the public to produce flowers, herbs, fruits or vegetables and activities associated with gardening, but does not include any processing or packaging, commercial sales, or the raising of livestock or animals including poultry.
- **45. Conservation Use:** means the *use* of land dedicated towards the protection, stewardship and management of natural heritage features and functions, hydrological features and functions, ecological features and functions, and for the purposes of this By-law, includes the *structures* of a *public authority used* only for managing the resource and for managing natural hazards, such as flood and slope control.
- **46. Convenience Retail Store:** means a *retail store* serving the daily or occasional needs of the residents in the immediate area with a variety of goods such as groceries, meats, beverages, dairy products, patent medicines, sundries, tobacco, stationary, hardware, magazines and newspapers.

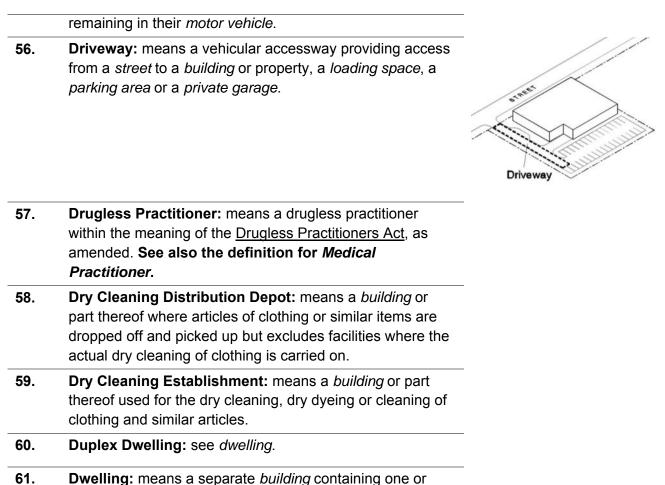
47. Corner Lot: see *lot*.

- **48. Custom Workshop:** means *premises* where the design and/or custom production of clothing articles, drapes and slipcovers, venetian blinds, handmade leather goods, millinery, orthopedic and prosthetic appliances, weaving, awnings, signs, gold and silver engraving and other non-offensive, non-dangerous custom production of any article or thing, but does not include any factory production or any shop or factory otherwise classified or defined in this By-law.
- **49. Council:** means the Council of the Corporation of the Township of King.
- **50. Day Spa:** means a type of *personal service shop* used for therapeutic treatment of persons, such as massages, beauty treatment, hairdressing services and may include the retail sale of goods incidental to the services of the day spa.
- **51. Deck:** means an *attached* or freestanding platform or series of platforms not covered by a roof or *building* and which has direct access to the ground.



- **52. Defined Area:** means all lands subject to this By-law as delineated on Schedule "A".
- 53. Dense Non Aqueous Phase Liquid (DNAPL): means chemicals that are both denser than water and do not dissolve readily in water, and therefore tend to sink below the water table and only stop when they reach impenetrable bedrock. DNAPLs include, for example: 1, 4-Dioxane, Tetrachloroethylene/ Perchloroethylene (PCE), Trichloroethylene (TCE), Vinyl Chloride (VC) and Polycyclic Aromatic Hydrocarbons (PAHs).
- **54. District Energy Facility:** means a centrally located facility or linked facilities including pipeline distribution system for the production and distribution of thermal energy (heating or cooling) with or without cogeneration and that is distributed to users at a community scale.
- **55. Drive-through:** means land and associated *structures* used to take orders or provide a service to patrons while

Part 2 | Definitions



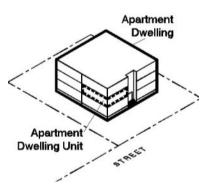
more dwelling units.

a) Accessory Dwelling Unit: means a *dwelling unit* that is *accessory* to a non-*residential use* on a *lot*.

b) Apartment Dwelling: means a *building* with four or more *dwelling units* which have a common entrance from the *street* level and the occupants of which have the right to use in common, halls and/or stairs and/or elevators and yards. An *apartment dwelling unit* shall correspondingly mean a *dwelling unit* contained in an *apartment building* or a *dwelling unit* contained as part of a *building used* for a mix of *residential uses* and non-*residential uses*.

c) Apartment Dwelling Unit: means a *dwelling unit* contained in an *apartment dwelling* or a *dwelling unit* contained as part of a *mixed-use building*.

d) Cluster Townhouse Dwelling: means a *townhouse dwelling* that does not have individual *frontage* on a public



street. See also Street Townhouse Dwelling.

e) Duplex Dwelling: means a *building* that is divided horizontally into two *dwelling units* each of which has an independent entrance either directly or through a common vestibule.

f) Duplex Dwelling Unit: means a *building* that is divided horizontally into two *dwelling units* each of which has an independent entrance either directly or through a common vestibule.

g) Dwelling Unit: means one or more habitable rooms, occupied or capable of being occupied as an independent and separate housekeeping establishment, in which separate kitchen and sanitary facilities are provided for the exclusive use of the occupant, and which has a private entrance from outside the *building* or from a common hallway or stairway inside the *building* but does not include a tent, cabin, *trailer*, or a room or suite of rooms in a *hotel* or *motel*. A *dwelling unit* may contain a *second dwelling*, in accordance with the provisions of this By-law.

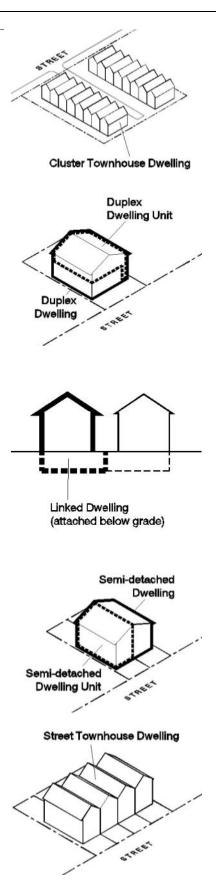
h) Linked Dwelling: means a *dwelling unit* that is *attached* to another *dwelling unit* below *grade* but is not *attached* above *grade*.

i) Live-Work Dwelling Unit: means any type of *dwelling unit* that is *used*, or may be *used*, jointly as a *dwelling unit* and a business as principal uses. This shall not include a *dwelling unit* with an accessory *home occupation use*.

j) Second Dwelling Unit: means a *dwelling unit* that is secondary to a *single detached dwelling*, *linked dwelling*, *semi-detached dwelling unit* or a *townhouse dwelling unit*, and is maintained as a self-contained unit with food preparation and sanitary facilities, and in accordance with the provisions of this By-law.

k) Semi-Detached Dwelling: means a *building* that is divided vertically into two *dwelling units* each of which has an independent entrance.

I) Semi-Detached Dwelling Unit: means a *dwelling unit* within a *semi-detached dwelling*.



m) Single Detached Dwelling: means a completely detached *dwelling unit*.

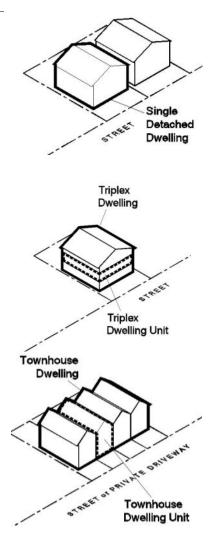
n) Street Townhouse Dwelling: means *townhouse dwellings*, each of which has individual *frontage* on a public *street*. See also *Cluster Townhouse Dwelling*.

o) Townhouse Dwelling: means a *building* that is divided vertically into at least three (3) but not more than six (6) *dwelling units*, each of which has independent entrances, to a *front yard* and *rear yard* immediately abutting the front and rear walls of each *dwelling unit*. **See also** *Cluster* **Townhouse Dwelling and Street Townhouse Dwelling**.

p) Townhouse Dwelling Unit: means a *dwelling unit* within a *townhouse dwelling*.

q) Triplex Dwelling: means a *building* that is divided horizontally into three *dwelling units*, each of which has an independent entrance either directly or through a common vestibule.

r) Triplex Dwelling Unit: means a *dwelling unit* within a *triplex dwelling*.



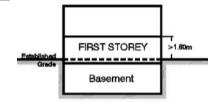
62.	Encroach: means an intrusion of a building or structure
	into a required minimum yard, as explicitly permitted by this
	By-law. Encroach and encroached shall have a
	corresponding meaning.

- **63. Enlargement:** means any *alteration* or change to an *existing structure* resulting in an increase in the existing *floor area.* Enlarge and enlarged shall have a corresponding meaning.
- 64. Erect: means to build, construct, reconstruct, *alter* or relocate, and without limiting the generality of the foregoing shall be taken to include any preliminary physical operations, such as excavating, berming, grading, piling, cribbing, filling or draining, structurally *altering* any *existing building* or *structure* by an *addition*, deletion, *enlargement*

	or extension.
65.	Established Grade: means with reference to a <i>building</i> or <i>structure</i> , means the average level of proposed or finished ground adjoining a <i>building</i> at all exterior walls. See also the definition for <i>Grade</i> .
66.	Existing: means as legally existing as of the date of the final passing of this By-law.
67.	Extension: means an expansion of a <i>use</i> or <i>enlargement</i> of a <i>building</i> or <i>structure</i> beyond its existing dimensions.
68.	Exterior Side Lot Line: see lot line.
69.	Exterior Side Yard: see yard.
70.	Farm Greenhouse: means a <i>building</i> for the growing of plants, shrubs, trees and similar vegetation which are transplanted outdoors on the same <i>lot</i> containing such greenhouse. See also the definition for <i>Commercial Greenhouse</i> .
71.	Farm Implement Dealer: means <i>premises used</i> for the repair and sale of agricultural equipment including the sale of fuel, lubricants and related items for agricultural equipment on the same <i>premises</i> .
72.	Farm Produce Stand: means a <i>use accessory</i> to a principal <i>agricultural use</i> which consists of the retail sale of agricultural products predominately produced on the <i>lot</i> where such farm produce stand is located.
73.	Farmer's Market: means <i>premises</i> where opened spaces or stalls or sale areas, are leased, rented or otherwise provided to individual vendors principally for the sale of locally sourced agricultural products, including fruit, vegetables, meat, poultry, fish, dairy products, as well as plants and flowers and which may include the accessory sale of a limited range of canned or preserved products or other food products requiring minimal processing such as maple syrup, cheese, butter, refreshments or baked goods to the general public as well the sale of handmade crafts and art, but shall not include any other <i>use</i> as defined herein.
74.	Feed Mill: means <i>premises</i> in which animal feed or grain

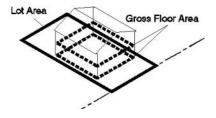
intended for livestock is stored or packaged for shipment and in which animal feeds may be prepared.

- **75. Financial Establishment:** means an establishment which provides money management services directly to the public, and shall include a bank, trust company, credit union, securities dealer, finance company or stock broker.
- **76. First Storey:** means the *storey* that has its floor closest to *established grade* and its ceiling more than 1.8 m above *established grade*.



- 77. Fitness Centre: means a *building* in which facilities and exercise equipment are provided for recreational and athletic activities and which may include exercise classes. For clarity, and without limiting the generality of the foregoing, this definition shall not include any *uses* listed in the definition for a *place of entertainment*.
- **78. Floodproofing Standard:** means the combination of measures incorporated into the basic design and/or construction of *buildings*, *structures* or properties to reduce or eliminate flooding hazards along river, stream and small inland lake systems.
- 79. Floor Area: means with reference to a *building*, the total habitable floor area within a *building* which area is measured between the exterior faces of the exterior walls or from the centre line of a common or party wall, but excluding any *private garage*, breezeway, *porch, balcony*, sun room, attic, or *basement*, except that where the natural terrain permits a *walkout basement*, 25% of the floor area of the *walkout basement* shall be included in the calculation of *floor area*. See also the definition for *Gross Floor Area* and *Ground Floor Area*.
- 80. Floor Space Index: means the ratio of a *building's gross* floor area to the lot area. For clarity, the floor space index is calculated by dividing the gross floor area by the lot area. The gross floor area and lot area must be measured with the same units (e.g., square metres).

Floor Space Index = Gross Floor Area/Lot Area



81. Front Lot Line: see lot line.

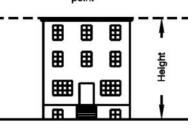
Part 2 | Definitions

82.	Front Yard: see yard.
83.	Garden and Nursery Sales and Supply Establishment: means a retail establishment devoted primarily to the sale of nursery stock and may also include the sale of related <i>accessory</i> supplies.
84.	Grade: means the level of proposed or finished ground. See also the definition for <i>Established Grade</i> .
85.	Gross Floor Area: means the aggregate of the <i>floor areas</i> of all the <i>storeys</i> of a <i>building</i> including the <i>floor area</i> of any <i>basement</i> , where the <i>floor areas</i> are measured between the exterior faces of the exterior walls of the <i>building</i> at each floor level but excluding <i>parking areas</i> within the <i>building</i> . See also the definition for <i>Floor Area</i> and <i>Ground Floor Area</i>.
86.	Ground Floor Area: means the <i>floor area</i> of the <i>first storey</i> , which area is measured between the exterior faces of the exterior walls at the floor level of such <i>storey</i> , but excludes <i>parking areas</i> within the <i>building</i> .
87.	Group Home: means a <i>dwelling</i> occupied by not more than 10 <i>persons</i> exclusive of staff, who live as a single housekeeping unit in a facility licensed, approved and supervised in accordance with the requirements of the <i>Province</i> .
88.	Hazardous Lands: means property or lands that could be unsafe for <i>development</i> due to naturally occurring processes. Along river, stream and small inland lake systems, this means the land, including that covered by water, to the furthest landward limit of the flooding hazard or erosion hazard limits.
89.	Hazardous Sites: means property or lands that could be unsafe for <i>development</i> and site alteration due to naturally occurring hazards. These may include unstable soils (sensitive marine clays [leda], organic soils) or unstable bedrock (karst topography).
90.	Hazardous Substances: means substances which, individually, or in combination with other substances, are normally considered to pose a danger to public health, safety and the environment. These substances generally include a wide array of materials that are toxic, ignitable, corrosive, reactive, radioactive or pathological.


- **91. Hazardous Waste:** has the same meaning as hazardous waste as contained in O. Reg. 347 or its successor.
- 92. Heavy Industrial Use: means the use of building or structure for the purpose of manufacturing, processing, fabrication, assembly, treatment, packaging and incidental storage of goods and materials, and which may include open storage as an accessory use, and which may involve noise, vibration or emissions provided they are in accordance with the Province's guidelines. See also the definition for Light Industrial Use.
- **93. Heavy Manufacturing Establishment:** means the assembly or processing of component parts to produce finished products suitable for retail trade and which may include food, beverage, tobacco, rubber, leather, textile, wood, printing, metal fabricating and the manufacturing or processing of raw materials or similar industries in accordance with the *Province's* guidelines. A *heavy manufacturing establishment* may include *open storage* as an *accessory use*. A *heavy manufacturing establishment* may include *open storage* as an *accessory use*. A *heavy manufacturing establishment* may also include an *accessory retail use* of the goods manufactured on the same *lot* as the *principal use* in accordance with the provisions of this By-law. **See also** *Light Manufacturing Establishment*.
- 94. Heavy Service Shop: means a shop devoted to the servicing or repair of major appliances, heating/cooling systems, farm equipment and includes the business of renting *commercial vehicles*, light construction or lawn care equipment, and includes the regular place of business of a master electrician, plumber or other similar tradesperson or contractor. See also the definition for *Light Service Shop*.

- **95. Height:** means the vertical distance measured from the *established grade* to:
 - a) the highest point of the roof surface or the parapet, whichever is the greater, of a flat roof;
 - b) the deckline of a mansard roof; or
 - c) the mean level between eaves and ridge of a gabled, hip, gambrel roof or other type of pitched roof.

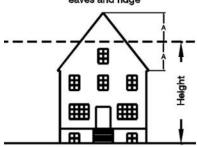
Flat Measured at highest point



Mansard Measured at deck line



Gabled or Hip Measured halfway between eaves and ridge



- **96. Home Occupation:** means any occupation which is carried on as an *accessory use* and in accordance with the provisions of this By-law.
- **97. Hospital:** means a private hospital as defined by the <u>Private Hospitals Act</u>, as amended, or a hospital as defined by the <u>Public Hospitals Act</u>, as amended.

- **98. Hotel:** means a *building* or part thereof used to accommodate a travelling public for gain or profit, by supplying them with sleeping accommodation (with or without meals) but without a stove, and which may include retail *uses*, a *restaurant*, meeting rooms, an exercise room and other amenities for use by guests and which are *accessory* to the hotel. The guest rooms of a hotel are accessed by common corridors, and direct access to the rooms is not provided from the outside. A hotel does not include any other *use* otherwise defined in this By-law.
- **99. Hydrologically Sensitive Feature:** means permanent and intermittent streams, wetlands, kettle lakes, seepage and springs, and as further defined and described in accordance with the Oak Ridges Moraine Conservation Plan.
- **100. Institutional Residence:** means a *group home* containing or intended to contain more than 10 or more residents, and licensed, approved and supervised in accordance with the requirements of the *Province*.
- **101. Institutional Use:** means the *use* of land for noncommercial and non-residential purposes, and shall include *public or private schools, places of worship, child care centres, long-term care homes,* fire stations, police stations, ambulance dispatch office, ambulance terminals, *Provincial, Regional,* Federal or municipal government *offices,* libraries, museums, *public parks* and *community centres.*
- **102.** Interior Lot: see *lot*.
- **103.** Interior Side Lot Line: see lot line.

104. Interior Side Yard: see yard.

- **105. Kennel:** means a *structure*, shelter, *building* or collection of *buildings*, a run, or other small *structures*, separate from and not including the residential *dwelling*, in which animal(s) are kept and includes those parts of a property referenced, in which dog(s) are housed, maintained, bred, boarded, trained and groomed, but does not include a *pet day care* or a location where four (4) or fewer dog(s) are kept and the dogs are licensed and owned by the *person* residing at that property.
- 106. Key Natural Heritage Feature: means wetlands,

significant portions of the habitat of endangered, rare and threatened species, fish habitat, areas of natural and scientific interest (life science), significant valleylands, significant woodlands, significant wildlife habitat, sand barrens, savannahs and tall grass prairies, as further defined and described by the Oak Ridges Moraine Conservation Plan.

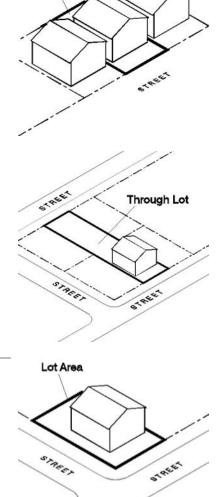
- **107.** Landform Conservation Area: means a landform conservation area as described by the Oak Ridges Moraine Conservation Plan and as delineated on Schedules C2 of this By-law.
- **108.** Landscaping: means any combination of trees, shrubs, flowers, grass or other horticultural elements, together with decorative stonework, screening or other architectural elements, and which does not include *parking areas*, *patios*, walkways, *decks*, *porches*, *balconies*, *driveways* or ramps.
- 109. Light Industrial Use: means the use of building or structure for the purpose of manufacturing, processing, fabrication, assembly, treatment, packaging and incidental storage of goods and materials, provided that all activities are conducted within a wholly enclosed building, and that the operations do not involve any furnaces or machinery that emit noxious fumes or gases, discharge dirt, dust or particle matter into the air or result in noise or vibration. See also the definition for heavy industrial use.
- 110. Light Manufacturing Establishment: means the assembly or processing of component parts to produce finished products suitable for retail trade and does not include food, beverage, tobacco, rubber, leather, textile, wood, printing, concrete or asphalt batching or recycling plant, metal fabricating and the manufacturing or processing of raw materials or similar industries if these operations involve furnaces or machinery that emit noxious fumes or gases, discharge dirt, dust or particle matter into the air or result in noise or vibration beyond the limits of the property in excess of the Province's guidelines or if these operations involve stamping presses. All manufacturing or assembly activities shall be conducted entirely within one or more wholly enclosed buildings. A light manufacturing use may also include an accessory retail use of the goods manufactured on the same lot as the principal use in accordance with the provisions of this By-law. See also

	Heavy Manufacturing Establishment.	_
111.	Light Service Shop: means a <i>use</i> devoted to the service and repair of small appliances, home and office electronics clothing/shoe/repair, bicycle repair, jewelry repair or repair and servicing of other small tools and appliances. See also the definition for <i>Heavy Service Shop</i> .	
112.	Linked Dwelling: see dwelling.	
113.	Liquid Industrial Waste: has the same meaning as hazardous waste as contained in O. Reg. 347 or its successor.	
114.	 Loading Space: means an unencumbered area of land which is provided and maintained upon the same <i>lot</i> or <i>lots</i> upon which the <i>principal use</i> is located and which area: a) is provided for the temporary parking of one <i>commercial vehicle</i> while merchandise or materials are being loaded or unloaded from such vehicle, and such parking shall not be for the purpose of sall or display; b) is suitable for the temporary parking of one <i>commercial vehicle</i>; c) is not upon or partly upon any <i>street</i> or lane; and d) has adequate access to permit ingress and egress of a <i>commercial vehicle</i> from a <i>street</i> by means of <i>driveways</i>, <i>parking aisles</i>, maneuvering areas or similar areas, no part of which shall be <i>used</i> for the temporary parking or storage of one or more <i>motor vehicles</i>. 	Loading Spaces
115.	Long-Term Care Home: means a long-term care home as defined in the <u>Long-Term Care Homes Act</u> , 2007, as amended.	
116.	 Lot: means a parcel or tract of land capable of being conveyed as a separate parcel pursuant to the provisions of the <u>Planning Act</u>, as amended, but shall not include a right-of-way, easement or <i>reserve</i>. a) Corner Lot: means a <i>lot</i> situated at the intersection of the provision of the provision of the provision of the provision of the planet. 	Corner Lot
	and abutting on two or more <i>streets</i> provided that the angle of intersection of such <i>streets</i> is not more than 135 degrees.	
	b) Interior Lot: means a lot situated between adjacent lots	

and having access to one street.

c) Through Lot: means a *lot* bounded on two opposite sides by *streets*, provided, however, that if any *lot* qualifies as being both a *corner lot* and a *through lot* as defined by this By-law, such *lot* shall be deemed a *corner lot* for the purposes of this By-law.

117. Lot Area: means the total horizontal area within the *lot lines* of a *lot*.



Interior Lot

118. Lot Coverage: means the percentage of the *lot area*, covered by all *buildings* and *structures* above *grade*, and shall not include the portion of such *lot area* which is occupied by a *structure* or portion thereof which is completely below *grade*, and for the purposes of this definition, the *lot coverage* in each *zone* shall be deemed to apply only to that portion of such *lot* which is located within said *zone*.

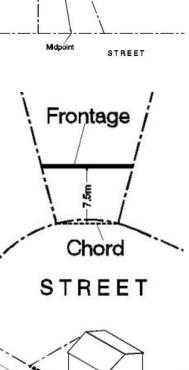
Part 2 | Definitions

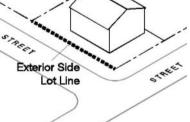
- 119. Lot Depth: means the horizontal distance between the front and rear lot lines. Where these lot lines are not parallel, the *lot depth* shall be the length of a line joining the 四四 mid points of the front and rear lot lines. Where there is no rear lot line, the lot depth shall be measured from the midpoint of the front lot line to the converging point of the side lot lines. Mdpoint 120. Lot Frontage: means the horizontal distance between the side lot lines measured at right angles, but excluding therefrom any distance between the side lot lines traversed by a right-of-way or easement or adjacent to or abutting a reserve. Where the front lot line is not a straight line, or where the side lot lines are not parallel, the lot frontage shall be measured by a line 7.5 m back from and parallel to
 - the chord of the lot frontage. For the purposes of this Bylaw, the chord of the lot frontage is a straight line joining the two points where the *side lot lines* intersect the *front lot lines*.
- 121. Lot Line: means any boundary of a lot.

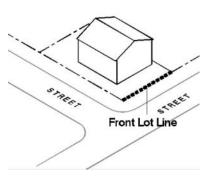
a) Exterior Side Lot Line: means a *side lot line* which abuts the *street* on a *corner lot*.

b) Front Lot Line: means the *lot line* that divides the *lot* from the *street*, but,

- in the case of a *corner lot* with two *street lines* of unequal lengths, the *lot line* which is the shorter of the two *lot lines* shall be deemed to be the front lot line, and in the case of both streets being under the same jurisdiction, or of the same width, the *Municipality* may designate either *street line* as the front lot line;
- ii) in the case of a *corner lot* with two *street lines* of equal lengths, the *lot line* that abuts the wider *street* or abuts a Regional or Provincial road or highway shall be deemed to be the front lot line, and in the case of both *streets* being under the same







jurisdiction, or of the same width, the *Municipality* may designate either *street line* as the front lot line;

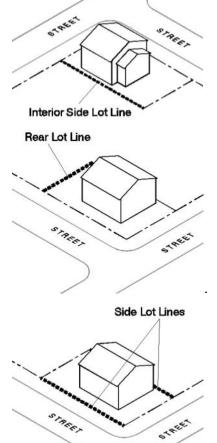
- iii) in the case of a *corner lot* abutting a 0.3 m reserve, the *lot* so abutting the 0.3 m reserve shall be deemed an *exterior side lot line* and the other *lot line* abutting the *street* shall be deemed the front lot line;
- in the case of a *through lot*, the longer
 boundary dividing the *lot* from the *street* shall
 be deemed to be the front lot line and the
 opposite shorter boundary shall be deemed
 to be the *rear lot line*. In case each of such
 lot lines should be equal length the
 Municipality may designate either *street line* as the front lot line.

c) Interior Side Lot Line: means any side lot line that is not an exterior side lot line.

d) Rear Lot Line: means the *lot line* opposite the *front lot line*. In the case of a triangular *lot*, the *rear lot line* refers to the point of intersection of the *side lot lines*.

e) Side Lot Line: means the *lot line* other than a *front* or *rear lot line*.

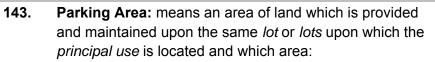
- **122.** Low Intensity Recreational Use: means recreational uses which have minimal impact on the natural environment and require little terrain or vegetation modification and few buildings or structures, including but not limited to non-motorized trail uses, natural heritage appreciation, unserviced camping on public and institutional land, and accessory uses to the foregoing.
- **123. Main Building:** means the *building* in which the *principal use* of the *lot* or *building* is carried out.
- **124. Main Wall:** means the exterior front, side or rear wall of a *building*, and all structural members essential to the support of a fully or partially enclosed space or roof, where such members are closer to a *lot line* than the said exterior wall.
- **125. Major Recreational Use**: means recreational *uses* that require large-scale modification of terrain, vegetation or both and usually also require large-scale *buildings* or



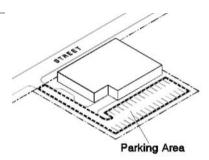
	<i>structures</i> , such as golf courses, serviced playing fields, serviced campgrounds, ski hills and other similar <i>uses</i> .		
126.	Medical Practitioner: means a medical practitioner within the meaning of the <u>Canada Health Act</u> , 1985, as amended. See also the definition for <i>Drugless Practitioner</i> .		
127.	Mixed-Use Building: means a <i>building</i> used for any combination of permitted <i>commercial uses</i> and <i>residential uses</i> , but shall not include <i>residential uses</i> in the <i>first storey</i> .		
128.	Mobile Home: means a prefabricated <i>building</i> which is designed to be towed on its own chassis (notwithstanding that its running gear is or may be removed), and is designed and equipped for year round occupancy and containing facilities for cooking or for the installation of cooking equipment, as well as sanitary facilities including a flush toilet and shower or bathtub.		
129.	Model Home: means a <i>building</i> which is <i>used</i> on a temporary basis as a sales office and/or as an example of the type of <i>dwelling</i> that will be for sale in a related development and which is not occupied or <i>used</i> for human habitation.		
130.	Motel: means a <i>building</i> or <i>buildings</i> or part thereof on the same site used to accommodate the travelling public for gain or profit, by supplying them with sleeping accommodation, with or without meals. The guest rooms of a motel are accessed directly from the outside and may or may not be accessed from common corridors. A <i>motel</i> does not include any other <i>use</i> otherwise defined in this By-law.		
131.	Motor Vehicle: means an automobile, a motorcycle, a motor-assisted bicycle, and any other vehicle propelled or driven otherwise than by muscular power.		
132.	Municipality: means the Corporation of the Township of King.		
133.	Non-complying: means a <i>lot</i> , <i>building</i> or <i>structure</i> which does not comply with one or more of the provisions of this By-law as of the date of the final passing thereof.		
134.	Non-conforming: means a <i>use, building or structure</i> which does not conform to the permitted <i>uses</i> of this By-law as of the date of the final passing thereof.		
	· •		

- **135. Nursery:** means *premises* where young trees or other plants are grown for transplanting and/or for sale.
- 136. Oak Ridges Moraine Conservation Plan Area: means the area of land designated by Ontario Regulation 1 / 02 or its successor as being the Oak Ridges Moraine Area, comprising the land lying within the Oak Ridges Moraine Conservation Plan Area Boundary, as indicated by Schedule "C" of this By-law.
- **137. Obnoxious Use:** means a *use* which, from its nature or operation creates a nuisance or is liable to become a nuisance or offensive by the creation of noise or vibration, or by reason of the emission of gas, fumes, dust, contaminants or objectionable odours, or by reason of the unsightly storage of goods, wares, merchandise, salvage, refuse matter, waste or other material, but nothing herein shall be deemed to prohibit animal waste disposed of in accordance with normal farming practices and in accordance with the requirements of the *Province*.
- **138. Office:** means a room or rooms where business may be transacted, a service performed or consultation given but shall not include the manufacturing of any product.
- **139. Open Product Display:** means an area outside of a *building* or *structure*, used in conjunction with a business located on the same *lot*, for the orderly display of completely assembled or finished products, merchandise, or the supply of services, made available for sale or rent in conjunction with the *principal use* on the *lot*.
- **140. Open Storage:** means an open area of land *used* for the temporary storage of materials, equipment, shipping containers or finished goods which are associated with the *principal use* of the *lot. Parking areas* shall not be considered *open storage*.
- **141. Organic Solvent:** means a substance, usually a liquid, capable of dissolving another liquid and includes but is not limited to carbon tetrachloride, chloroform, methylene chloride (dichloromethane) and pentachlorophenol.

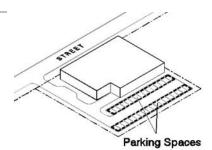
142. Parking Aisle: means that portion of a *parking area* which is provided and maintained to be used by vehicles to access individual *parking spaces*.



- a) comprises all *parking spaces* of at least the minimum number required according to the provisions of this By-law, and all *driveways*, *parking aisles*, maneuvering areas, entrances, exits, and similar areas used for the purpose of gaining access to or egress from the said *parking spaces*,
- b) does not include the storage of *motor vehicles* for sale; and
- c) is provided and maintained in accordance with all applicable provisions of this By-law.
- **144. Parking Space:** means an area of land which is provided and maintained for the purpose of temporary storage of a *motor vehicle* or *commercial vehicle*.



Parking Aisle



4.40				
	restaurant, take-out restaurant or bake shop.			
	covered, used for the accommodation of patrons of a			
145.	Patio: means an unenclosed outdoor space, whether or not			

- **146. Pavilion:** means an enclosed *structure* having a roof, for the purpose of providing shelter from the elements during recreational activities such as picnics.
- **147. Person:** means an individual, association, firm, partnership, corporation, trust, incorporated company, corporation created under the <u>Condominium Act</u>, as amended, any organization, trustee or agent, and the heirs executors or other legal representatives of a person to

	whom the context can apply according to law.
148.	Personal Service Shop: means a <i>building</i> or part of a <i>building</i> in which persons are employed in furnishing services and otherwise administering to the individual and personal needs of persons, such as a hairdressing establishment, tattoo parlour, manicure/pedicure salon, coin-operated laundry, a <i>dry cleaning distribution depot</i> , a shoe repair and service shop, tailor shop, a <i>day spa</i> and other similar services. For clarity, and without limiting the generality of the foregoing, a personal service shop shall only include the retail sale of goods as an <i>accessory use</i> .
149.	Pervious Surface: means an uncovered area of land that is permeable and permits the infiltration of water. For the purposes of providing clarity to this definition and without limiting the generality of the foregoing, a pervious surface includes sod, soil, flower plantings, gardens, trees or shrubs. A pervious surface excludes anything that would be impervious to water infiltration, including but not limited to a

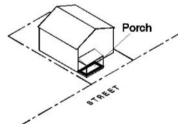
150. Pet Day Care: means premises where dog(s) and other domestic pets are boarded during which, the pet(s) are socialized with other pet(s) in an open (meaning without barriers), controlled and secure setting and typically the pet(s) are not kept in individual kennels and runs. The pets boarded in a pet day care are typically boarded for short periods of time and during the majority of the pet's stay the pets are socializing and playing with other pet(s), but does not include a *kennel* as defined herein or a location where four (4) or less dog(s) are kept and the pets are licensed and owned by the *person* residing at that property as required by the *Municipality* in accordance with all other by-laws.

rooftop, sidewalk, paved roadway, asphalt, interlocking brick or concrete *driveway*, walkway or *parking area*.

- **151. Pet Grooming Establishment:** means a *building* or part of a *building* used for the grooming of domestic pets as a commercial business, but does not include any veterinary service, *pet day care, kennel,* any overnight boarding of pets, or any other *use* defined in this By-law.
- **152. Place of Assembly:** means a *building* or part thereof used for the gathering of persons, and shall include a banquet hall, conference centre, auditorium, assembly hall, and similar *uses*, and which may include the incidental

preparation and sale of food and beverages on the *premises*.

- **153. Place of Entertainment:** means a *building* or part thereof used for providing entertainment, and shall include a cinema, theatre, concert hall, arcade, billiard hall, bowling alley or other indoor gaming facility, and which may include incidental preparation and sales of food and beverages on the *premises*, but does not include a casino or similar gambling facility and does not include an *adult entertainment establishment*.
- **154. Place of Worship:** means a *building* dedicated to religious worship and may include a mosque, synagogue, church or other such religious institution and may include *accessory uses* such as a *place of assembly*, auditorium, *private school*, convent, parish hall and/or manse, if the manse is located on the same *lot* as the place of worship.
- **155. Planting Strip:** means an area of land abutting a *lot line used* for no other purpose than *landscaping* and which may also include a fence. A *planting strip* may be traversed by walkways or *driveways*.
- **156. Porch:** means an unenclosed, covered platform with direct access to the ground that is *attached* to a *dwelling*.



- **157. Porte Cochère:** means a portico-like structure or architectural feature that enables vehicles to pass through a *building*, provide a temporary vehicle parking area and/or to enable passengers to be picked up or dropped off under shelter from the weather. A porte cochère shall be considered to form part of the associated *main building* and shall not be considered *accessory*.
- **158. Power Generation Facility:** means a facility:
 - a) used for generating electricity, including but not limited to a *cogeneration facility*, *district energy facility* and *alternative energy facility*, inclusive of any structures, equipment or things associated with the *facility*; or
 - b) for providing ancillary services necessary to maintain the reliability of the grid (such as frequency

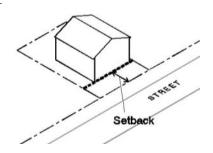
control, voltage control, reactive power and operating reserve services) as managed by an Independent Electricity System Operator as described in the <u>Electricity Act</u>, and excluding ancillary services provided by a transmitter or distributor through the operation of a transmission or distribution system.

- **159. Premises:** means the land, *buildings* or *structures* occupied, *used* or intended to be occupied or *used*.
- **160. Principal** or **Main:** means primary, as distinguished from accessory or incidental.
- **161. Printing Establishment:** means *premises* used for the primarily for printing, regardless of the method, and/or publishing of newspapers, periodicals, books, maps and similar publications.
- **162. Private Garage:** means a *building* or part thereof used for the temporary parking or storage of private passenger *motor vehicles* and wherein neither servicing or repairing is carried on for remuneration.
- **163. Private Home Day Care:** means a place wherein the temporary care of children is provided and is operated as an *accessory use* within a *dwelling* in accordance and licensed under the <u>Child Care and Early Years Act</u>, 2014, as amended, or any other applicable *Provincial* legislation, and the provisions of this By-law.
- 164. Private Park: means land *used* and maintained for active or passive outdoor recreational purposes, such as walking/hiking/cycling *trails*, picnic areas and sports fields, and which may include a refreshment stand, and which is not operated by a *public authority*. A *private park* shall not include a golf course or driving range. See also the definition for *Public Park*.
- 165. Private School: means a school other than a *Public* School or Commercial School. See also the definitions for Commercial School and Public School.
- **166. Province:** means the Queen in the right of the Province of Ontario. Provincial shall have a corresponding meaning.
- **167. Public Authority:** means Federal, *Provincial, Regional,* District or *Municipal* agencies and includes any commission, board, authority or department established by any such agency.

- 168. Public Park: means land owned, controlled and maintained by a *public authority* or by any board, commission or other authority established under any statutes of the *Province*, which is *used* and maintained for active or passive outdoor recreational purposes, such as walking/hiking/cycling *trails*, picnic areas and sports fields, and which may include a refreshment stand. A *public park* shall not include a golf course or driving range. See also the definition for *Private Park*.
- **169. Public Parking Lot** or **Public Parking Garage:** means a *parking area* that is the *principal use* of a *lot* and is operated to provide public parking whether or not for gain or profit.
- 170. Public School: means a public or separate school, a high school, a continuation school, a technical school, a college or university or any other school established and maintained by a *public authority*. See also the definitions for Commercial School and Private School.
- **171. Rear Lot Line:** see *lot line*.
- **172.** Rear Yard: see yard.
- **173. Recreational Use:** means the *use* of land for *public or private parks*, playgrounds, tennis courts, basketball courts, soccer fields, lawn bowling greens, indoor and outdoor skating rinks, athletic fields, picnic areas, *swimming pools* and similar *uses*, together with necessary and *accessory buildings* and *structures* which may include a refreshment booth and *pavilion*. A *recreational use* does not include a golf course or driving range.
- **174. Recreational Vehicle:** means a specially designed *vehicle* used for recreation purposes, whether or not it is required to be licensed, including an all-terrain vehicle, a snowmobile, a camper, a motor home, a boat or *trailer*.
- **175. Region:** means the Regional Municipality of York. Regional shall have a corresponding meaning.
- **176. Reserve:** means a 1 foot or 0.3 m wide strip of land conveyed to the *Municipality*, the *Region* or the *Province* for the purpose of preventing direct access to a public *street* from adjoining lands.
- **177. Residential Use:** means the *use* of land, *buildings* or *structures* for human habitation.

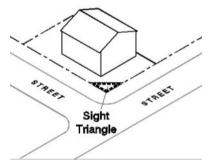
- **178. Restaurant:** means a *building* or *structure* or part thereof where food and beverages are prepared and offered for sale to the public principally for consumption within the *building* or *structure*. **See also the definition for** *take-out restaurant*.
- **179. Retail Store:** means a *building* or part thereof in which goods, wares, merchandise, substances, articles or things are offered or kept for sale directly to the public.
- **180. Retail Warehouse:** means a *building* or part thereof in which goods and merchandise are displayed, stored and sold in a warehouse format. A warehouse format means a configuration where there is integrated display, storage and sale of goods and merchandise, or a showroom with an associated warehouse component. A retail warehouse has a *gross floor area* of at least 300.0 m².
- **181. Retirement Home:** means a retirement home as defined in the <u>Retirement Homes Act</u>, 2010, as amended.
- **182. Risk Management Plan:** means a site specific document, approved by a Risk Management Official (RMO), as defined under Part IV of the <u>Clean Water Act</u>, 2006, as amended, that outlines actions required to address identified significant drinking water threats. A risk management plan regulates how significant drinking water threats are managed.
- **183. Sanitary Sewer:** means a system of underground pipe or conduits, operated by the *Municipality* and/or the *Region* and/or the *Province*, which carries sewage to an approved place of treatment.
- **184. Scrap Yard:** means *premises used* for the storage and/or handling of scrap, which may include waste paper, rags, bones, bottles, bicycles, vehicles, tires, metal and/or other scrap material and salvage.
- **185. Seasonal Commercial Use:** means an area of land *used* on a seasonal basis for retail display and sale, and may include such uses as a temporary outdoor garden centre, produce or other food sales or a display of finished merchandise.
- **186.** Semi Detached Dwelling: see dwelling.

187. Setback: means the distance between the *lot line* and the nearest *main wall* of any *building* or *structure* as indicated in the context in which the term is used.

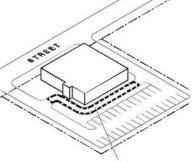


- **188. Settlement Area:** means a settlement area as designated by the Oak Ridges Moraine Conservation Plan and the Township of King Official Plan.
- **189.** Shopping Centre: means a group of *commercial uses*, which have been designed, developed and managed as a unit by a single owner or tenant, or a group of owners or tenants.
- **190.** Side Lot Line: see lot line.
- **191.** Side Yard: see yard.
- 192. Sight Triangle: means an area free of *buildings* or *structures*, and which area is to be determined by measuring, from the point of intersection of *street lines* on a *corner lot*, the distance required by this By-law along each such *street line* and joining such points with a straight line. The triangular-shaped land between the intersecting *street lines* and the straight line joining the points, the required distance along the *street lines* is the sight triangle.
- **193. Significant Threat Area:** means a geographic area designated on Schedule "B" of this By-law. Two such significant threat areas are described as follows:
 - a) Significant Threat Area 1: The geographic location of Wellhead Protection Area A (WHPA-A) representing a 100.0 m radius around a wellhead and portions of the wellhead protection area with a vulnerability score of 10.
 - b) Significant Threat Area 2: The geographic location of the area around a wellhead described as Wellhead Protection Area C (WHPA-C) and portions of a wellhead protection area with a vulnerability score of 8.

194. Single Detached Dwelling: see dwelling.

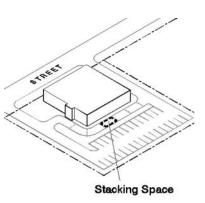


- **195. Site Alteration:** means activities such as filling, grading and excavation that would change the landform and natural vegetative characteristics of land, but does not include:
 - a) The construction of facilities for *transportation, infrastructure and utilities uses* by a public body, or
 - b) For greater certainty, the construction, repair or maintenance of a drain approved under the <u>Drainage Act</u> and in existence on November 15, 2001 or the carrying out of agricultural practices on land that was being *used* for *agricultural uses* on November 15, 2001.
- **196. Site Plan:** means a site plan as approved by or subject to approval by the *Municipality* in accordance with its Site Plan Control By-law, as may be amended from time to time.
- **197. Special Policy Area:** means an area that has historically existed in the flood plain and where site-specific policies, as approved by the *Province*, are intended to provide for the continuation of existing *uses* and other site alteration and *development* in accordance with the policies of the Official Plan and the provisions of this By-law.
- **198. Stacking Lane:** means a continuous on-site queuing lane that includes tandem *stacking spaces* for motorized vehicles which is separated from other vehicular traffic and pedestrian circulation, by barriers, markings or signs.



Stacking Lane

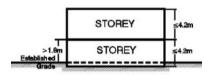
199. Stacking Space: means a portion of a *stacking lane* which provides standing room for *motor vehicles* in a queue and, without limiting the generality of the foregoing, includes any part of a queue for a *drive-through restaurant*, an *automobile washing establishment*, a *drive-through financial establishment* or a *drive-through* pharmacy where a *drive-through* is permitted by this By-law.

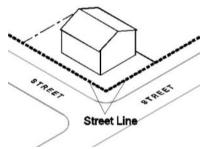


200. Step Back: means the portion of a *building* that is

horizontally recessed from the *main wall* that faces the *street*. The amount of the recess and the applicable portion of the *building* that is subject to the recess are specified in the provisions of this By-law.

- **201. Storage Depot:** means *premises used* for the storage of goods, materials, equipment and personal belongings in a wholly enclosed *building*, and which may include a commercial self-storage facility.
- **202. Storey:** means that portion of a *building* between any floor, ceiling or roof next above, provided that any portion of a *building* partly below *grade* level shall not be deemed a storey unless its ceiling is at least 1.8 m above *established grade*. Any portion of a storey exceeding 4.2 m in *height* shall be deemed an additional *storey* for each 4.2 m or fraction thereof in excess.
- **203.** Storm Sewer or Drainage: means a system of underground conduits or open ditches operated and/or maintained by the *Municipality* and/or the *Region*, which carries storm surface waters and natural drainage, but excludes sewage, household or industrial wastes.
- **204. Street:** means any common and public street, road, laneway, roadway or highway, assumed and maintained by the *Municipality*, the *Region* or the *Province* and shall include a street on a registered plan of subdivision, where the street has not yet been assumed by the *Municipality* but is being maintained pursuant to a subdivision agreement with a developer entered into pursuant to Section 50 of the <u>Planning Act</u>, as amended, and the developer is not in default of its obligations thereunder.
- **205. Street Line:** means the boundary line of a *street*, representing the dividing line between a *lot* and a *street*.



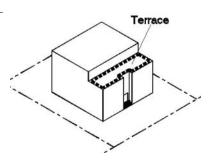


206. Street Townhouse Dwelling: see dwelling.

207. Structure: means anything that is *erected*, built or constructed of parts joined together or any such erection fixed to or supported by the soil and/or any other *structure*.

- **208. Studio:** means a *building* or part thereof used for the portrait and commercial photography, painting, sculpting, or other forms of art and craft making, and which may include the sale of art, crafts and photography created or developed on the *premises*, or the *ancillary retail* sale of equipment used by photographers or artists, and for the purposes of this By-law shall include an *art gallery*.
- **209. Supermarket:** means a retail food store with a *floor area* greater than 1,000.0 m² and which may include the sale of household goods, small appliances, clothing, small electronics, flowers and similar goods on an incidental basis.
- **210. Swimming Pool:** means a privately owned outdoor swimming pool which includes any body of water or pool located outdoors on privately owned property contained in part or in whole by artificial means and used for intended to be used for swimming, diving or bathing, but does not include a pond for decorative, landscape agricultural or storm water management facility or a body or water or pool that is less than 0.5 m in height or depth, or a combination thereof.
- 211. Take-out Restaurant: means a *building* or part thereof, designed, intended or *used* for the sale of food or refreshments to the general public and from which food or refreshment is made available to the customer from within the *building*, but is principally taken out and is not intended to be consumed in the *building*. A *take-out restaurant* shall not have more than 12 seats, inclusive of seats provided on a *patio*. See also the definition for *restaurant*.
- **212. Taxi Dispatch Office:** means a *building* or part thereof used as an *office* to dispatch taxis to their fares but does not include a *taxi station*.
- **213. Taxi Station:** means *premises used* for the parking, cleaning, and minor maintenance of a taxi or vehicle sharing service fleet, and which may include a *taxi dispatch office* as an *accessory use*.

214. Terrace: means an unenclosed portion of a rooftop used as an outdoor amenity space.



215. Through Lot: see lot.

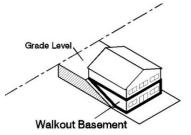
- **216. Tourist Information Centre:** means *premises* used for providing tourism information to the travelling public.
- 217. Townhouse Dwelling: see dwelling.
- **218. Trail:** means a pathway, whether or not paved, and intended to be used for passive, non-motorized recreational purposes such as walking, hiking, and cycling, and may include associated *accessory structures* such as signage, architectural entryway features, *landscaping* and benches.
- **219. Trailer:** means a vehicle that is at any time drawn upon a highway by a *motor vehicle*, except an implement of husbandry, another vehicle or any device or apparatus not designed to transport persons or property, temporarily drawn, propelled or moved upon such highway, and except a side car attached to a motorcycle, and shall be considered a separate vehicle and not part of the *motor vehicle* by which it is drawn.

220. Transportation, Infrastructure and Utilities: means
--

- a) streets and public highways;
- b) transit lines, railways and related facilities;
- c) gas and oil pipelines;
- d) sewage and water service systems and lines and stormwater management facilities;
- e) power transmission lines;
- f) telecommunications lines and facilities, including broadcasting towers;
- g) bridges, interchanges, stations, and other structures, above and below ground, that are required for the construction, operation or use of the facilities listed in clauses a) to f); and
- h) rights-of-way required for the facilities listed in clauses a) to g).

221. Triplex Dwelling: see dwelling.

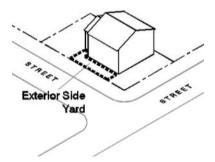
- 222. Truck or Bus Terminal: means *premises used* for the storing, parking, dispatching or loading of *commercial vehicles* and buses, including incidental maintenance and repair of the vehicles on the *premises* within a wholly enclosed *building*, and without limiting the generality of the foregoing, may include a ticket office, canteen, luggage checking facilities, parcel shipping facilities, storage facilities for the parking of the vehicles and ancillary *offices*, parking for passengers, but shall not include any other *uses* as defined herein.
- 223. Undertaking Establishment: means *premises* that are designed for the purpose of providing funeral services to the public and includes associated facilities for the purposes of conducting funeral services, and facilities intended for the preparation of deceased persons for internment or cremation, but does not include interment or cremation.
- **224. Use:** when used as a noun, means the purpose for which a *lot* or *building* or *structure* or any combination thereof, is designed, arranged, intended, occupied or maintained and "uses" shall have a corresponding meaning. "Use," when used as a verb, or "to use," shall have corresponding meanings.
- 225. Veterinary Clinic: means a *building* or part thereof where animals or pets are given medical or surgical treatment within which there may be limited shelter facilities provided for overnight treatment and where such a clinic is licensed by the College of Veterinarians of Ontario, but shall not include a *kennel* or include the treatment of farm animals, livestock or exotic pets.
- 226. Walkout Basement: means that portion of a *building* which is partly underground, but which has more than 50% of the *floor area* not greater than 0.6 m below *grade*, and which has an entrance and exit at *grade* level. This definition shall only apply in an area where natural terrain permits construction of a walkout basement. See also the definition for *basement*.
- **227.** Warehouse: means a *building* or part of a *building used* for the storage of goods, equipment or materials.



- 228. Waste Containment Structure: means an area of land used in conjunction with a *use* on the *lot* to store waste in bins or other receptacles and that is fully enclosed by an opaque screening of at least 1.8 m in *height*, and which may contain a gate for access.
- 229. Waste Disposal Facility: means *premises* used for the disposal of residential, commercial or industrial waste and includes a landfill, waste transfer station, recycling facility and processing facility.
- **230.** Watercourse: means a natural channel for a stream and, for the purpose of this By-law, includes a natural channel for an intermittent stream.
- 231. Water Supply: means a distribution system of underground piping and related storage, including wells, pumping and purification appurtenances owned and operated by the *Municipality*, the *Region* and/or the *Province* for public use.
- **232.** Wayside Pit or Wayside Quarry: means a temporary pit or quarry opened and *used* by a *public authority* solely for the purpose of a particular project or contract of road construction and not located on the right-of-way.
- 233. Wellhead Protection Area: means the surface and subsurface area surrounding a water well or a well field that supplies a municipal water system through which contaminants are reasonably likely to move so as to eventually reach the water well or well field.
- **234. Yard:** means an open, uncovered space on a *lot* appurtenant to a *main building* and unoccupied by *buildings* or *structures* except as specifically permitted elsewhere in this By-law. In determining yard measurements the minimum horizontal distance from the respective *lot lines* shall be used.

a) Exterior Side Yard: means the *side yard* of a *corner lot* which *side yard* extends from the *front yard* to the *rear yard* between the *street line* and the nearest wall of any *building* or *structure*. The minimum exterior yard means the minimum depth of an exterior side yard on a *lot* between the *exterior side lot line* and the nearest wall of any *building* or *structure* on the *lot*.

b) Front Yard: means a *yard* extending across the full

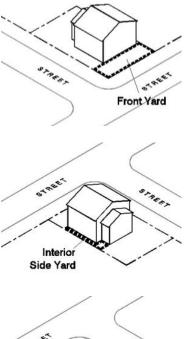


width of a *lot* between the *front lot line* and the nearest wall of any *building* or *structure* on the *lot*. The minimum *front yard* means the minimum depth of a front yard on a *lot* between the *front lot line* and the nearest wall of any *building* or *structure* on the *lot*.

c) Interior Side Yard: means a *side yard* which is not an *exterior side yard*.

d) Rear Yard: means a *yard* extending across the full width of a *lot* between the *rear lot line* and the nearest wall of any *building* or *structure* on the *lot*. The minimum rear yard means the minimum depth of a *rear yard* on a *lot* between the *rear lot line* and the nearest wall of any *building* or *structure* on the *lot*.

e) Side Yard: means a *yard* extending from the *front yard* to the *rear yard* of a *lot* between a *side lot line* which is not a *street line* and the nearest wall of any *building* or *structure* on the *lot*. The minimum side yard means the minimum width of a side yard on a *lot* between a *side lot line* and the nearest *main wall* of any *main building* or *structure* on the *lot*.





- **235. Zone:** means a designated area of land *use* shown on Schedule "A" and established and designated by this By-law for the purposes of a specific *use* or group of *uses* that are *erected* and maintained in accordance with the provisions of this By-law.
- **236. Zoning Administrator:** means the officer or employee of the *Municipality* from time to time charged by the *Municipality* with the duty of administering the Zoning By-law.

Part 3 | General Provisions

The following provisions shall apply in all zones as may be applicable to the context:

3.1 Accessory Dwelling Unit

Where permitted by this By-law, an *accessory dwelling unit* shall be in accordance with the following provisions:

- a) A maximum of one *accessory dwelling unit* shall be permitted per *lot*.
- b) An *accessory dwelling unit* shall be permitted in a separate *accessory building*, provided that:
 - i) The *building* shall be located no closer than 3.0 m to any other non-*residential building* on the *lot*.
 - ii) The *building* shall be located in accordance with the *setback* requirements for the *main building* on the *lot*, as established in the *zone* provisions under Parts 6 9.
- c) An *accessory dwelling unit* shall be permitted as part of the *main building* on the *lot*, provided that:
 - i) The accessory dwelling unit shall be located either on the second storey of the main building, or at the rear of such building if the accessory dwelling unit is located within the *first storey*.
- d) The *accessory dwelling unit* shall have separate washroom and kitchen facilities from those of the non-*residential use*.
- e) The *accessory dwelling unit* shall have a separate *parking space* as provided in the parking requirements in Part 4.
- f) The *accessory dwelling unit* shall have an independent *building* entrance that is separate from the *building* entrance provided for the non-*residential use*.
- g) The gross floor area of the accessory dwelling unit shall not exceed fifty percent (50%) of the gross floor area of all other non-residential uses on the lot.
- h) An accessory dwelling unit shall not be permitted on the same lot as an automobile service station or an automobile body repair garage.
- i) A minimum *amenity area* shall be required in accordance with section 3.3.

3.2 Accessory Uses, Buildings and Structures

3.2.1 General

- a) Where this By-law provides for a permitted *use*, that *use* shall include any *accessory uses*, *buildings* or *structures*.
- b) An *accessory building* or *structure* shall not be used for human habitation, except where specifically permitted by this By-law.
- c) A *building* or *structure* shall not be considered *accessory* if *attached* to the *main building*. For clarity, and without limiting the generality of the foregoing, an *attached private garage* shall be considered part of the *main building* and therefore shall be subject to the *lot* and *building* requirements for the *main building*, as provided in the *zone* provisions.
- d) Unless otherwise specifically provided by this By-law, the *accessory building* or *structure* shall be located on the same *lot* as the *principal use*.
- e) In any Residential *zone*, the maximum number of *accessory buildings* shall be limited to three (3). For the purposes of clarity, this provision shall only apply to *buildings* and not *structures*, as defined by this By-law.
- f) A storage container, portable storage unit, sea can container, intermodal container or similar container shall not be permitted in any *zone* except an Employment *zone* as part of a permitted *open storage use*. This provision shall not apply to waste containers as permitted in association with construction *uses* under section 3.40.

3.2.2 Setbacks

- a) Unless specifically provided by this By-law, no *accessory building* or *structure* shall be built closer to the *front lot line* or *side lot line* than the minimum distance required by this By-law for the *main building* on the *lot*.
- b) Unless specifically provided by this By-law, no *accessory building* or *structure* shall be built closer to a *street line* than the *main building*.
- c) Unless specifically provided by this By-law, no *accessory building* or *structure* shall be built closer than 1.2 m to any *lot line*.
- d) Unless specifically provided by this By-law, no *accessory building* or *structure* shall be built within 1.8 m of the *main building*.

3.2.3 Height

a) In any Residential, Commercial or Institutional *zone*, an *accessory structure* shall not exceed 4.5 m in *height*.

3.2.4 Lot Coverage

- a) In any Residential *zone*, the maximum *lot coverage* for *accessory buildings* and *structures* shall be ten percent (10%) of the *lot area* or 120.0 m², whichever is less.
- b) Except where specifically excluded by this By-law, *accessory buildings* and *structures* shall also be included in the calculation of *lot coverage* for the purposes of determining compliance with the maximum *lot coverage* as provided in the applicable *zone* under Parts 6 to 9 of this By-law.

3.3 Amenity Area Required

Where permitted by this By-law, on a *lot* containing an *apartment dwelling*, *mixed-use building*, *accessory dwelling unit*, *duplex dwelling*, *triplex dwelling*, or *townhouse dwelling* and where any *group home*, *institutional residence* or *retirement home* contains independent suites with individual cooking and washroom facilities, *amenity areas* shall be provided accordance with the following provisions:

- a) Each *dwelling unit* or suite shall be provided with a minimum *amenity area* of 15.0 m² for the first 8 *dwelling units* or suites and 7.5 m² for each *dwelling unit* or suite in excess of 8.
- b) Notwithstanding clause a) of this section, the required amount of *amenity area* shall not be required to exceed fifteen percent (15%) of the *lot area*.
- c) Where the number of *dwelling units* or suites on the *lot* exceeds 4, a minimum of 50.0 m^2 of the *amenity area* shall be required in a contiguous area that is located at *grade*.

3.4 Ancillary Retail

Where permitted by this By-law, an *ancillary retail use* shall be in accordance with the following provisions:

- a) The ancillary retailing and display of goods shall include only goods manufactured, processed, fabricated or repaired as part of the *principal use*.
- b) The maximum gross floor area of the ancillary retail use shall be the greater of 50.0 m² or five percent (5%) of the gross floor area of the principal use. However, in no case shall the maximum gross floor area of the accessory retail use exceed 300.0 m².
- c) Parking for the *ancillary retail use* shall be provided in accordance with the provisions of Part 4 of this By-law, in addition to the parking required for the *principal use* of the *lot*.

3.5 Automobile Service Stations

Where *automobile service stations* are permitted in this By-law, the following provisions shall apply:

		Interior Lot	Corner Lot
a)	Minimum Lot Frontage	33.0 m	40.0 m
b)	Minimum Lot Depth	40.0 m	40.0 m

- c) No portion of any fuel pump associated with an *automobile service station* shall be located closer than 6.0 m from any *front lot line* or *exterior lot line* and 12.0 m from any other *lot line*.
- d) A weather canopy associated with the fuel pumps of an *automobile service station* shall be permitted to encroach into the required *minimum front yard* and *exterior side yard* by up to 3.0 m.
- e) The maximum width of a *driveway* at the *street line* shall be not more than 9.0 m and the minimum width not less than 7.5 m.
- f) The minimum interior angle of a *driveway* to a *street line* shall be forty-five (45) degrees and the maximum interior angle of a *driveway* to a *street line* shall be ninety (90) degrees.
- g) The area included between *driveways* or between *driveways* and a *street line* or any *lot line* as required by this By-law shall not be *used* for any purpose other than *landscaping*.
- h) All other requirements of the applicable *zone* shall apply, including the required minimum required *yards*.

3.6 Automobile Washing Establishment

Where permitted by this By-law, an *automobile washing establishment* shall be in accordance with the following provisions:

- a) An automated or *drive-through automobile washing establishment* shall include a minimum of six (6) designated *stacking spaces*. A self-serve manual *automobile washing establishment* shall not require *stacking spaces*.
- b) A *stacking space* shall be a minimum of 5.5 m in length and 3.0 m in width.
- c) *Stacking spaces* shall not be included in the calculation of required parking and shall not be located within any *parking aisle* or *driveway*.

- d) A stacking lane shall not be permitted within 20.0 m of a Residential zone.
- e) Notwithstanding clause d), a *stacking lane* may be permitted between 7.5 m and 20.0 m of a Residential *zone* if a noise wall is provided to the satisfaction of the *Municipality*.
- f) No part of a *stacking lane* or *stacking space* shall be located in the required minimum *front yard* or the required minimum exterior side yard.

3.7 Bed and Breakfast

Where permitted by this By-law, a *bed and breakfast* shall be in accordance with the following provisions:

- a) A bed and breakfast shall only be permitted in a single detached dwelling.
- b) The *bed and breakfast* shall be operated by the *person* or *persons* whose principal residence is in the *single detached dwelling*.
- c) Parking shall be provided in accordance with Part 4.
- d) A *bed and breakfast* shall be limited to a maximum of three (3) guest rooms.

3.8 Buildings to be Moved

In all *zones*, no *building* normally requiring a building permit for construction shall be moved within the area covered by this By-law or shall be moved into the limits of the area covered by this By-law without a building permit from the *Municipality*.

3.9 Commercial Vehicles, Recreational Vehicles and Trailers in Residential Zones

- a) On a *lot* in any Residential *zone*, a maximum of one (1) *commercial vehicle* shall be permitted to be parked, stored or kept in a *driveway* or *private garage*, provided the vehicle and any attached equipment does not exceed 2.0 m in height above *grade* and 5.6 m in length. A *commercial vehicle* shall not be permitted in any other location on the *lot*.
- b) On a *lot* in any Residential *zone*, a maximum of one (1) *recreational vehicle*, *trailer* or similar vehicle shall be permitted to be parked, stored or kept in the *interior side yard* or *rear yard*. One (1) additional *recreational vehicle*, *trailer* or similar vehicle shall be permitted to be parked, stored or kept in a *private garage*. A *recreational vehicle*, *trailer* or similar vehicle shall not be permitted in any other location on the *lot*.
- c) In any Residential *zone*, a parked, stored or kept *recreational vehicle, trailer* or boat shall not exceed 7.5 m in length, excluding any hitch or tongue, and the *height* shall not exceed 3.4 m.

- d) No *commercial vehicle*, *recreational vehicle* or *trailer* shall be parked, stored or kept on a *lot* with no principal *dwelling*.
- e) Where one or more *commercial vehicles*, *recreational vehicles*, *trailers* or similar vehicles are kept, stored or parked on a *lot* in a Residential *zone* in accordance with the provisions of this section, the minimum number of required *parking spaces* as applicable in accordance with Part 4 shall be maintained.

3.10 Community Garden

Where permitted by this By-law, a *community garden* shall be provided in accordance with the following provisions:

- a) The number of *buildings* and *enclosed structures* associated with the *community garden* shall be limited to 2, and shall include only a maximum of one *accessory* storage shed and a maximum of one *accessory* greenhouse.
- b) The maximum combined *gross floor area* of all permitted *buildings* and *enclosed structures* shall be 70.0 m².
- c) All *buildings* and *structures* associated with the *community garden* shall be subject to the *yard* requirements for *main buildings* in accordance with the applicable *zone* provisions, except that:
 - i) In no case shall a *building* or an *enclosed structure* be located closer than 3.0 m to any *lot line*.
 - ii) In no case shall a *building* or *structure* be greater than 4.0 m in *height*.

3.11 Drive-Through

Where permitted by this By-law, a *drive-through* shall be provided in accordance with the following provisions:

- a) A *drive-through* shall include a minimum of eight (8) designated *stacking spaces* for a *drive-through* associated with a *restaurant*, and a minimum of three (3) designated *stacking spaces* for a *drive-through* associated with any other *use*.
- b) A *stacking space* shall be a minimum of 5.5 m in length and 3.0 m in width.
- c) *Stacking spaces* shall not be included in the calculation of required parking and shall not be located within any *parking aisle* or *driveway*.
- d) A *stacking lane* shall not be permitted within 20.0 m of a Residential *zone*.
- e) Notwithstanding clause d), a stacking lane may be permitted between 7.5 m and 20.0 m of a Residential *zone* if a noise wall is provided to the satisfaction of the *Municipality*.

f) No part of a *stacking lane* or *stacking space* shall be located in the required minimum *front yard* or required minimum ex*terior side yard*.

3.12 Frontage on a Street

- a) In addition to all other provisions of this By-law, no *person* shall be permitted to *erect* any *building* or *structure* on any *lot* in any *zone* unless the *lot* has *frontage* on a *street*.
- b) If part of a *lot* has been conveyed to the *Municipality*, the *Region* or the *Province* for *street* widening or other purposes, and the owner has retained an uninterrupted and permanent right of access for *persons* and vehicles over such part, then that part of the *lot* abutting such part so conveyed and not affected by any *reserve*, easement or right-of-way, shall be deemed to have *frontage* on that portion of the public *street* adjoining the part so conveyed.

3.13 Group Homes and Institutional Residences

Where permitted by this By-law, a *group home* or *institutional residence* shall be in accordance with the following provisions:

- a) Parking shall be provided in accordance with Part 4.
- b) The group home or institutional residence shall comprise the sole use of the dwelling.
- c) The *group home* or *institutional residence* shall be in accordance with the provisions of the applicable *zone*.
- d) The *group home* or *institutional residence* shall be subject to *Provincial* approval or licensing as may be required.

3.14 Height Exceptions

The *height* requirements of this By-law shall not apply to the following *structures*:

- a) a spire or steeple associated with a *place of worship*;
- b) a belfry;
- c) a flag pole;
- d) a clock tower;
- e) a chimney;
- f) a water tank or water tower;
- g) a radio, communications or television tower or antenna;
- h) an air conditioner duct;

- i) ventilator or skylight;
- j) elevator enclosures and rooftop mechanical equipment, provided it does not exceed
 4.0 m in height; and
- k) a grain elevator, silo or other *accessory structure* related to an *agricultural use*.

3.15 Home Occupation

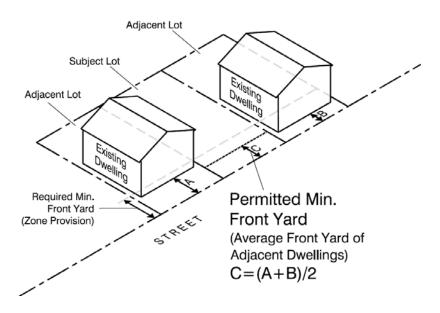
Where permitted by this By-law, a *home occupation* shall be in accordance with the following provisions:

- a) A *home occupation* shall be conducted entirely within the *dwelling unit* and shall not be permitted in any detached *accessory building* or *structure*. However, the storage of goods, materials or equipment related to the *home occupation* shall be permitted within an *accessory building*, provided that the minimum required number of *parking spaces* for the *dwelling unit* is maintained.
- b) The *home occupation* shall not occupy more than 25.0 percent of the *gross floor area* of the *dwelling unit* or 28.0 m², whichever is lesser.
- c) The *home occupation* shall employ at least one (1) individual who resides in the *dwelling unit* and shall not employ more than one (1) other individual who does not reside in the *dwelling unit*.
- d) The *home occupation* shall not result in the *alteration* of the exterior of the *dwelling unit*.
- e) The *home occupation* shall not include the *open storage* of goods, materials or equipment or display of goods visible from outside the *dwelling unit*.
- f) The *home occupation* shall not create noise, vibration, fumes, odour, dust, glare or radiation which is beyond the normal *use* of the *dwelling unit* or which becomes offensive or obnoxious or creates a nuisance.
- g) The *home occupation* shall not result in more than two (2) clients, students or customers of the *home occupation* to be on the *premises* at any one time. Where a *home occupation* is a *private home day care*, this provision shall not apply.
- h) The *home occupation* shall not use signage or advertising media which draws attention to the fact that a *dwelling unit* is used for a *home occupation* except in accordance with the *Municipality's* Sign By-law.
- i) Without limiting the generality of the foregoing provisions or the definition of *home occupation*, the following *uses* shall not be considered *home occupations*:
 - i) kennels;
 - ii) veterinary clinics;

- iii) uses involving repairs or painting for *motor vehicles*, *commercial vehicles*, *trailers*, and/or *recreational vehicles*;
- iv) the office of a medical practitioner, or
- v) heavy industrial uses.

3.16 Minimum Front Yard Setback Reduction in Single Detached Residential Zones

- a) In any Residential *zone* where a *single detached dwelling* is permitted, and where the *lots* abutting each *interior side yard* have an existing *single detached dwelling* the minimum *front yard* shall be the lesser of:
 - i) the minimum front yard applicable to the zone; or
 - ii) the average *existing front yard setback* of the *dwellings* on *lots* on either side of the subject *lot* in the same *zone*. This provision shall not apply where a *lot* on either side of the subject *lot* does not have the same required minimum *front yard* as the subject *lot*.
- b) To confirm the applicability of subclause a) ii) of this section, a survey shall be submitted to the satisfaction of the *Municipality*.



3.17 Model Homes

- a) Notwithstanding any other provision of this By-law, *model homes* shall be permitted in any Residential *zone*, provided that:
 - i) Draft plan of subdivision approval has been received;

- ii) The *model home* is constructed in a *lot* on the draft plan of subdivision and complies with the provisions of the Zoning By-law;
- iii) A written agreement has been entered into with the Municipality; and
- iv) The *model homes* are provided in accordance with the *Municipality's* model home policy.

3.18 Multiple Uses on One Lot

Where any land or *building* is *used* for more than one purpose, all provisions of this By-law relating to each *use* shall be complied with.

3.19 Non-Conformity and Non-Compliance

- a) Nothing in this By-law shall apply to prevent the *use* of any land, *building* or *structure* for any purpose prohibited by the By-law, if such land, *building* or *structure* was lawfully *used* for such purpose on the day of the passing of this By-law, and so long as it continues to be *used* for that purpose.
- b) The provisions of this By-law shall not apply to prevent the *erection* or *use* for a purpose prohibited by this By-law of any *building* or *structure*, the plans for which have been approved by the *building inspector* prior to the date of passing of this By-law, so long as the *building* or *structure* when *erected* is *used* and continues to be *used* for the purpose for which it was *erected*.
- c) An *existing* permitted *building* or *structure* on a *lot* which does not comply with the *yard setbacks, height, floor area* and other *lot* and *building* requirements may be repaired, renovated, reconstructed and *enlarged*, provided that the *enlargement*, repair, renovation or reconstruction does not further reduce those *lot* and *building* requirements which do not comply with the By-law, and provided that all other requirements of the By-law are complied with, including but not limited to section 3.38.
- d) Notwithstanding any other provisions of this By-law, a vacant *lot* held in distinct and separate ownership on the date of passage of this By-law having less than the minimum *lot frontage* and/or *lot area* required by this By-law may be *used* for a purpose permitted in the *zone* in which said *lot* is located provided that all other applicable provisions in this By-law are complied with, including but not limited to section 3.38.
- e) Where a *lot* having a lesser *lot frontage, depth* or *area* than that required by this Bylaw is created by expropriation or highway widening or other land acquisition by the *Municipality*, the *Region*, the *Province* or the Government of Canada, or any other *public authority*, such *lot* shall be deemed to conform with this By-law and a *building* or *structure* may be *erected*, *altered* or repaired and *used* on such *lot* provided that it conforms to all other requirements of this By-law.

3.20 Number of Detached Dwellings on One Lot

Not more than one (1) *single detached dwelling* shall be *erected* on any *lot* unless otherwise explicitly permitted in accordance with the provisions of this By-law.

3.21 Oak Ridges Moraine Conservation Plan Area Special Provisions (Schedule "C")

The provisions of this Section shall apply to all lands located within the *Oak Ridges Moraine Conservation Plan Area*. This includes lands within King City, as shown on each of the four maps in Schedule "C".

3.21.1 General, Transition and Existing Uses

Development in Accordance with the Official Plan (Settlement Areas)

- a) Nothing in this By-law applies to prevent a *use* or the *erection* or location of a *building* or *structure* within an Oak Ridges Moraine *Settlement Area* as designated in the King City Community Plan (Official Plan Amendment No. 54) or its successor, provided:
 - i) The *use, building* or *structure* would have been permitted by the applicable zoning by-law on November 15, 2001 and complies with the permitted *uses* and performance standards of the applicable zone in this By-law.
 - ii) The use, building or structure complies with subsections 3.21.4 (areas of high aquifer vulnerability) and 3.21.5 (wellhead protection areas) of this By-law.
 - iii) Site Plan approval is obtained under section 41 of the <u>Planning Act</u> if the *use, building* or *structure* is proposed within an Environmental Protection (EP) zone or the Area of Influence demonstrating that the expansion will not adversely affect the ecological integrity of the Oak Ridges Moraine Conservation Plan Area.
 - iv) Where the land is within a *landform conservation area*, a Landform Conservation Plan, prepared in accordance the policies of the King City Community Plan (Official Plan Amendment No. 54) or its successor is submitted with the Site Plan or Building Permit application.

Previously Authorized Single Detached Dwellings

- b) On lands located within the area defined as *Oak Ridges Moraine Conservation Plan Area* nothing in this By-law shall prevent the *use*, *erection* or location of a *single detached dwelling* and *accessory buildings* thereto provided:
 - i) The *use*, *erection* and location would have been permitted by the applicable zoning by-law on November 15, 2001.
 - ii) Where any portion of the *lot* is within a Residential zone, the performance standards of the applicable Residential zone shall apply to all *buildings* and

structures. Where the entire *lot* is zoned EP, the performance standards of the R1 zone shall apply to all *buildings* and *structures*. The minimum *lot area* and minimum *lot frontage* shall be as they legally existed on November 15, 2001.

iii) Site Plan Approval is obtained under Section 41 of the <u>Planning Act</u> if the single detached dwelling is proposed within an EP Zone, the area of influence or a landform conservation area demonstrating that, to the extent possible, the use will not adversely affect the ecological integrity of the Oak Ridges Moraine Conservation Plan Area.

Reconstruction of Existing Buildings and Structures

c) On lands located within the *Oak Ridges Moraine Conservation Plan Area,* nothing in this By-law shall prevent the reconstruction, within the same location and dimensions, of an existing *building* or *structure* that is damaged or destroyed by causes beyond the owners' control, and the reconstructed *building* or *structure* shall be deemed to be an existing *building* or *structure* if there is no change in *use* and no intensification of the site.

Expansion of Existing Buildings and Structures

- d) Nothing in this By-law applies to prevent the *expansion* of an existing *building* or *structure* on the same *lot* within the *Oak Ridges Moraine Conservation Plan Area*, provided:
 - i) The performance standards for the applicable *zone* are met.
 - ii) There is no change in *use*.
 - iii) Site Plan approval is obtained under section 41 of the <u>Planning Act</u> if the expansion is proposed within an Environmental Protection (EP) *zone*, the *area of influence*, or if the proposal comprises major development demonstrating that the *expansion* will not adversely affect the ecological integrity of the *Oak Ridges Moraine Conservation Plan Area*.
 - iv) In accordance with Section 3.21.3, where the land is within a *landform* conservation area in a Settlement Area, a Landform Conservation Plan, prepared in accordance with the King City Community Plan (Official Plan Amendment No. 54) or its successor is submitted with the Site Plan or Building Permit application.

Transition (Building Permits in Progress)

e) On lands located within the Oak Ridges Moraine Conservation Plan Area the provisions of this By-law shall not prevent the *erection* or *use* for a purpose prohibited by this By-law of a *building* or *structure* for which a permit has been issued under subsection 8(2) of the <u>Building Code Act</u>, as amended, on or before November 15, 2001 if:

- i) The permit has not been revoked under subsection 8(10) of the <u>Building Code</u> <u>Act</u>, 1992, as amended.
- ii) The *building* or *structure* when *erected* is *used* and continues to be *used* for the purpose for which it was *erected*.

Transition (Applications in Progress)

f) On lands located within the *Oak Ridges Moraine Conservation Plan Area* nothing in the By-law applies to prevent the *use*, *erection* and location of a *building* or *structure* if the *use*, *erection* or location was authorized by the approval of an application that was commenced before November 17, 2001 and approved after that date or commenced after November 17, 2001 and decided upon in accordance with subsection 17(1) of the <u>Oak Ridges Moraine Conservation Act</u>, as amended.

Continuation of Existing Uses

g) Within the *Oak Ridges Moraine Conservation Plan Area*, nothing in this By-law applies to prevent the *use* of any land, *building* or *structure* prohibited by this By-law, if the land, *building* or *structure* was lawfully *used* for that purpose on November 15, 2001 and continues to be *used* for that purpose.

Existing Institutional Uses

- h) Nothing in this By-law applies to prevent the *expansion* of an existing *institutional use* within the *Oak Ridges Moraine Conservation Plan Area*, provided:
 - i) The performance standards set out in the applicable *zone* are met.
 - ii) There is no change in *use*.
 - iii) Site Plan approval is obtained under Section 41 of the <u>Planning Act</u> if the expansion is proposed within the area of influence, a landform conservation area, a wellhead protection area or an area of high aquifer vulnerability or if the proposal comprises major development demonstrating that the expansion will not adversely affect the ecological integrity of the Oak Ridges Moraine Conservation Plan Area.
 - Where the land is within a *landform conservation area*, a Landform Conservation Plan, prepared in accordance with King City Community Plan (Official Plan Amendment No. 54) or its successor is submitted with the Site Plan or Building Permit application.
 - v) For the avoidance of doubt, in this clause h), the *expansion* of an existing *institutional use* means that there shall be no change in *use*. Such expansions shall be subject to the *zone* provisions.

Public Uses and Infrastructure

 Within the Oak Ridges Moraine Conservation Plan Area, new transportation, infrastructure and utilities uses shall comply with Section 41 of the Oak Ridges Moraine Conservation Plan and corresponding policies of the Township of King Official Plan, as amended.

Interpretation

- j) For the purposes of interpreting the provisions of Section 3.21, notwithstanding the definition of existing as contained in Part 2 of this By-law, existing shall mean lawfully in existence on November 15, 2001 and for greater certainty does not include a *use*, *building* or *structure* that was in existence on that date without being lawful.
- k) For the purposes of interpreting the provisions of Section 3.21, development shall mean the creation of a new *lot*, a change in *use*, or the construction of *buildings* and *structures* requiring approval under the <u>Planning Act</u>, the <u>Environmental Assessment</u> <u>Act</u> or the <u>Drainage Act</u>, but does not include the construction of facilities for *transportation, infrastructure and utilities uses* as described in Section 41 of the <u>Planning Act</u> by a public body or for greater certainty, the reconstruction, repair or maintenance of a drain approved under the <u>Drainage Act</u> and in existence on November 15, 2001, or the carrying out of agricultural practices on land that was being used for *agricultural uses* on November 15, 2001.

Exception for Site Plan Approval Within Draft Approved Plans of Subdivision

I) Notwithstanding any other provision of section 3.21, Site Plan Approval for a single detached dwelling or its accessory uses shall not be required on a lot that was within a draft approved plan of subdivision and for which a related Subdivision Agreement has been entered into with the Township of King as of November 15, 2001.

3.21.2 Area of Influence (Schedule "C1")

a) No development, *site alteration* or change of *use* shall take place within the Area of Influence boundaries shown on Schedule "C1" unless it is in accordance with a site plan prepared under Section 41 of the <u>Planning Act</u> and approved by *Council*. Any such site plan shall conform with the minimum vegetation protection zone requirements of the applicable Official Plan of the Township of King and Part III of the Oak Ridges Moraine Conservation Plan.

3.21.3 Landform Conservation Area Provisions (Schedule "C2")

a) No development, *site alteration* or change of *use* shall take place within the areas shown as Landform Conservation Area (Category 1) and Landform Conservation Area (Category 2) on Schedule "C2", as applicable, unless it is in accordance with a site plan prepared under Section 41 of the <u>Planning Act</u> and approved by *Council*. Where development or *site alteration* comprises an *expansion* to an existing *institutional use*,

the applicable provisions of subsection 3.21.1 h) shall apply. Where development or *site alteration* comprises an *expansion* of a *building* or *structure* the applicable provisions of subsection 3.21.1 d) shall apply. Where development or *site alteration* comprises previously authorized *dwellings* and *accessory buildings* thereto, the applicable provisions of subsection 3.21.1 b) shall apply. Where the development, *site alteration* or change of *use* are located within a *Settlement Area* designation in the applicable Township of King Official Plan, the provisions of subsection 3.21.1 a) shall apply.

3.21.4 Areas of High Aquifer Vulnerability (Schedule "C3")

- a) Notwithstanding any other provision of this By-law with the exception of the provisions for existing *institutional uses* under subsection 3.21.1 h), the following *uses* are prohibited on lands identified as *areas of high aquifer vulnerability* on Schedule "C3", with the exception of those such *uses* lawfully existing on November 15, 2001 which may continue until the *use* ceases:
 - i) Generation and storage of *hazardous waste* or *liquid industrial waste*.
 - ii) *Waste disposal facilities*, organic soil conditioning sites, and snow storage and disposal facilities.
 - iii) Underground and above-ground storage tanks that are not equipped with an approved secondary containment device.
 - iv) Storage of a contaminant listed in Schedule 3 (Severely Toxic Contaminants) to Regulation 347 of the Revised Regulations of Ontario, 1990 or its successor.

3.21.5 Oak Ridges Moraine Wellhead Protection Areas (Schedule "C4")

- a) Notwithstanding any other provision of this By-law with the exception of the provisions for existing *institutional uses* under subsection 3.21.1 h), the following *uses* are prohibited on lands identified as *wellhead protection area* on Schedule "C4", with the exception of those such *uses* lawfully existing on November 15, 2001 which may continue until the *use* ceases:
 - i) Storage, except by an individual for personal or family use, of:
 - 1. petroleum fuels;
 - 2. petroleum solvents and chlorinated solvents;
 - 3. pesticides, herbicides and fungicides;
 - 4. construction equipment;
 - 5. inorganic fertilizers;
 - 6. road salt; and

- contaminants listed in Schedule 3 (Severely Toxic Contaminants) to Regulation 347 of the Revised Regulations of Ontario, 1990 or its successor.
- ii) Generation and storage of *hazardous waste* or *liquid industrial waste*.
- iii) *Waste disposal facilities*, organic soil conditioning sites, and snow storage and disposal facilities.
- b) Notwithstanding any other provision of this By-law, with the exception of the provisions for existing *institutional uses* under subsection 3.21.1 h), the following *uses* are prohibited in addition to those prohibited by clause a) above on lands identified as *wellhead protection area* Zero to Two Year Travel Zone on Schedule "C3" with the exception of those such *uses* lawfully existing on November 15, 2001 which may continue until the *use* ceases:
 - i) Storage of animal manure, except by an individual for personal or family use;
 - ii) Animal agriculture, except by an individual for personal or family use; and
 - iii) Storage of agricultural equipment, except by an individual for personal or family use.
- c) For the purpose of this subsection, animal agriculture shall mean the growing, producing and raising farm animals including, without limitation:
 - i) livestock, including equines, poultry and ratites;
 - ii) fur-bearing animals;
 - iii) bees;
 - iv) cultured fish;
 - v) deer and elk; and
 - vi) game animals and birds.
- For the purposes of clarity, the provisions of this subsection shall be in addition to the provisions for wellhead protection areas in accordance with the <u>Clean Water Act</u> and the applicable Source Protection Plan, as provided in section 3.41 of this By-law. Where there is conflict, the more restrictive requirements shall apply.

3.22 Open Product Display

Where permitted by this By-law, *open product display* shall be in accordance with the following provisions:

- a) *Open product display* shall be permitted in any *yard*, subject to a minimum *setback* of 6.0 m from any *lot line*.
- b) Notwithstanding clause a) of this section, *open product display* shall be permitted in the *front yard* of any Core Area *zone* (CAS and CAK), subject to a minimum *setback* of 3.0 m from the *front lot line*.
- c) Open product display areas shall not exceed 20% of the lot area.
- d) *Open product display* shall not be located within any *parking area* or within any required *planting strip*.

3.23 Open Storage

Where permitted by this By-law, *open storage* shall be in accordance with the following provisions:

- a) *Open storage* shall only be permitted as an *accessory use* where it is permitted by this By-law. For the purposes of clarity and without limiting the generality of the foregoing, *open storage* shall not be permitted on a vacant *lot*.
- b) Open storage shall be prohibited in the front yard and exterior side yard.
- c) *Open storage* shall be prohibited in any *yard* abutting a Residential or Open Space *zone*.
- d) *Open storage* shall not apply to prevent the parking of *motor vehicles* or *commercial vehicles* for sale or awaiting repair in association with a permitted *use*.
- e) *Open storage* areas shall not be permitted within any of the minimum required *yards* in the applicable *zone*. Notwithstanding this provision, where a *side yard* or *rear yard* abuts an Employment or Commercial *zone*, the minimum distance between the *open storage* and the *rear* or *side lot line* shall be 3.0 m.
- f) *Open storage* areas shall not be permitted to be located closer to any *lot line* than the *main building* on the *lot*.
- g) Open storage areas shall not exceed 50% of the lot area.
- h) *Open storage* areas shall be screened on all sides with an opaque fence or *landscaping* or a combination of both. Any such fence shall not exceed a maximum *height* of 1.83 m.

3.24 Patio

Where permitted by this By-law, a *patio* shall be in accordance with the following provisions:

a) A *patio* shall be permitted in any *yard* but not within 3.0 m of any *lot line*. This provision shall not apply within any Core Area *zone* (CAS and CAK).

- b) A *patio* shall not be permitted in any *yard* abutting a Residential *zone*.
- c) Parking shall be provided for any *patio* in accordance with the provisions of Part 4.

3.25 Pet Day Care

Where permitted by this By-law, a *pet day care* shall be in accordance with the following provisions:

- a) A pet day care shall only be permitted on a lot with a lot area of at least 4.0 ha.
- b) A *pet day care* shall not be located closer than 45.0 m to any Residential *zone* and the *use* shall be separated by at least 45.0 m from a *dwelling* on any other *lot*.

3.26 Planting Strips

- a) A *planting strip* with a minimum width of 1.5 m shall be required abutting the full length of the applicable *lot lines*:
 - i) Along the *front yard* or *exterior side yard*, where any *parking area* is located in the *front yard* or *exterior side yard*. For clarity, this shall not apply to *driveways* for *single detached dwellings*, *semi-detached dwellings*, *duplex dwellings* or *townhouse dwellings*.
- b) A *planting strip* with a minimum width of 3.0 m shall be required along the full length of the applicable *lot lines*:
 - i) Where a *lot* in a Commercial, Employment or Institutional *zone* abuts an *interior side lot line* or *rear lot line* of a *lot* in a Residential *zone*.
 - ii) Along the *front lot line* and *exterior side lot line* for *lots* in a Commercial, Employment or Institutional *zone*. This shall not apply to *lots zoned* Core Area (CAS and CAK).
 - Where a *lot zoned* Residential Apartment (R4) abuts an *interior side lot line* or *rear lot line* of a *lot zoned* Residential Single Detached (R1), Residential Single Detached "A" (R1A), Residential Semi-Detached (R2) or Residential Townhouse (R3). An opaque fence not less than 1.8 m high shall also be required as part of the *planting strip*.
- c) A *planting strip* with a minimum width of 6.0 m shall be required abutting the full length of the applicable *lot lines*:
 - i) Where a *lot zoned* Employment Restricted (E1) or Employment General (E2) abuts a *street* or a *lot* in a Residential or Open Space *Zone*.
- d) A *planting strip* with a minimum width of 15.0 m shall be required abutting the full length of the applicable *lot lines*:

- i) Where a Commercial Shopping Centre (C3) *zone* abuts a *street* or a *lot* in a Residential or Open Space *zone*.
- e) *Driveways* and walkways shall be permitted to cross a *planting strip*.

3.27 Private Home Day Care

Where permitted by this By-law, a *private home day care* shall be subject to the provisions for *home occupations* (Section 3.15).

3.28 Public Uses Permitted

- a) The provisions of this By-law shall not apply to the *use* of any land and *zone* or to the *erection* or *use* of any *building* or *structure* for the purpose of public service by the *Municipality*, and/or any *public authority*, any department of the *Region*, any department or Ministry of the Government of Canada or the *Province*, or any telecommunications, gas or utility company, provided that where such land, *building* or *structure* is located:
 - i) No goods, materials or equipment shall be stored in the open, except as permitted in such *zone*;
 - ii) The *lot coverage*, yard setbacks, parking and loading requirements and *height* provisions shall be complied with; and
 - iii) An office shall be permitted as an *accessory use*, except where an office is a permitted *use* in the *zone*, in which case an office shall be a permitted *use*.
- b) Nothing in this By-law shall prevent the installation of a watermain, sanitary sewer main, storm sewer main, gas main, pipe line or overhead or underground hydro, and telecommunications line provided that the location of such main or line has been approved by the *Municipality*.
- c) Within the *Oak Ridges Moraine Conservation Plan Area,* the provisions of Section 3.21 shall apply to public uses.

3.29 Renewable Energy Undertaking

This By-law shall not apply to *uses, buildings* and *structures* considered to be a renewable energy undertaking as defined by the <u>Planning Act</u>, as amended. All other *structures* shall be in accordance with the provisions of this By-law.

3.30 Replacement of Existing Single Detached Dwelling

Where a *single detached dwelling* is intended to be demolished and replaced, a second *single detached dwelling* shall be permitted on a *lot provided that:*

a) The *lot* shall be subject to site plan control;

- b) Only one *dwelling* is occupied at any one time;
- c) A demolition permit is issued by the *Municipality* with respect to demolition of the original *dwelling*, and an agreement with the *Municipality* has been entered into by the owner which requires the demolition of the original *dwelling* within 45 days of the issuance of the Certificate of Occupancy for the replacement *dwelling*; and
- d) All other provisions of this By-law shall apply to the replacement *dwelling* as if the original *dwelling* was demolished.

3.31 Residential Lot

No *person* shall *erect* or *use* any *building* or *structure* for *residential uses* unless such *building* is *erected* upon a *lot* as defined by this By-law and in accordance with all other provisions of this By-law.

3.32 Seasonal Commercial Use

Where permitted by this By-law, a *seasonal commercial use* shall be subject to the following provisions:

- a) Where a *seasonal commercial use* covers a portion of a *parking area*, it shall not result in a deficiency in meeting the minimum required *parking* for *existing uses* on the *lot*.
- b) A seasonal commercial use shall not require any additional *motor vehicle* or bicycle parking to be provided while it is in operation.
- c) A seasonal commercial use shall be permitted in any yard that does not abut a Residential zone.
- d) A seasonal commercial use shall be located no closer than 6.0 m to any lot line.
- e) A seasonal commercial use shall not obstruct any driveway.
- f) A seasonal commercial use shall occupy a maximum of twenty percent (20%) of the *lot* area.
- g) Seasonal commercial uses shall be permitted on a *lot* for a maximum of 120 total days during each calendar year. For clarity, the maximum number of days shall be inclusive of all *seasonal commercial uses* provided on the *lot* during any given calendar year.
- h) Any *buildings* or *structures* associated with the *seasonal commercial use* shall not be subject to the provisions of section 3.2, but shall be subject to the provisions of this section.

3.33 Second Dwelling Unit

Where permitted by this By-law, a *second dwelling unit* shall be subject to the following provisions:

- a) A maximum of one (1) second dwelling unit shall only be permitted within a single detached dwelling, semi-detached dwelling, linked dwelling or townhouse dwelling, and only within the zones in which a second dwelling unit is permitted under Section 6.2. A second dwelling unit shall not be permitted in association with any other dwelling unit type.
- b) A second dwelling unit shall be contained within the principal dwelling.
- c) The maximum *gross floor area* of a *second dwelling unit* shall be in accordance with the following:

Dwelling type	Maximum Gross Floor Area of a Second Dwelling Unit
i) One storey	50% of the <i>gross floor</i> area of the <i>dwelling</i>
ii) More than one storey	35% of the <i>gross floor</i> area of the <i>dwelling</i>

- d) A *parking space* shall be provided for the *second dwelling unit* in addition to the minimum number of required *parking spaces* for the *dwelling*, in accordance with Section 4.1 of this By-law. The required *parking space* is permitted to be configured as a tandem *parking space*.
- e) A second dwelling unit shall have a direct and independent entrance, which shall be:
 - i) an entrance through a common vestibule from within the *dwelling*;
 - ii) an entrance via an attached garage;
 - iii) an exterior direct entrance from the *rear yard*, provided there is access to the *rear yard* entrance via an *interior side yard*, which is maintained as a clear and unobstructed access with a minimum width of 1.2 m to the *rear yard*; and/or
 - iv) an entrance from an *interior side yard*, provided the *interior side yard* is maintained as a clear and unobstructed access with a minimum width of 1.2 m to the entrance.
- f) The *second dwelling unit* shall be constructed and designed in accordance with the requirements of the Building Code and all other applicable provisions of this By-law, including but not limited to section 3.38.

3.34 Sight Triangle

a) On any corner lot, a sight triangle as defined in this By-law shall be provided as follows:

Inters	section	Minimum Sight Triangle (All Zones Except Employment Zones)	Minimum Sight Triangle <i>(</i> Employment Zones)
i)	Local Road and Local Road	5.0 m	10.0 m
ii)	Local Road and Minor Collector Road	5.0 m	10.0 m
iii)	Minor Collector Road and Minor Collector Road	10.0 m	12.0 m
iv)	Minor Collector Road and Major Collector Road	15.0 m	15.0 m
V)	Any Road and Arterial Road	15.0 m	15.0 m

b) For the purposes of interpreting clause a) of this section, the road classifications shall be as indicated in the current applicable Official Plan or the Transportation Master Plan, as considered to be the most current road classification by the *Zoning Administrator*.

3.35 Swimming Pools

- a) A swimming pool shall be permitted as an accessory use to any residential use.
- b) A *swimming pool* shall be permitted in the *rear yard* of any lot provided that no part of such *swimming pool* shall be located closer to any *lot line* or *street line* than the minimum distance required for an *accessory building* located on *such lot*.
- c) A *swimming pool* shall be permitted in the *side yard* of any *lot* provided that:
 - i) no part of such *swimming pool* shall be located closer to any *lot line* or *street line* than the minimum distance required for the *principal building* located on such *lot*;
 - ii) the maximum *height* of such *swimming pool* shall be 1.5 m above the *established grade* level of the ground both adjoining and within 4.5 m of such *swimming pool*; and
 - iii) any *building* or *structure*, other than the *main building*, required for changing closing or for pumping or filtering facilities, or other similar *accessory uses*, shall be in accordance with the provisions applicable to *accessory buildings* on such *lot* under section 3.2.

- d) Every *swimming pool* erected in any *zone* shall comply with the provisions of the *Municipality's* Fence By-law, which governs the enclosure of *swimming pools*.
- e) Notwithstanding any other provision of this By-law, a *swimming pool* shall be excluded in the calculation of *lot coverage*.

3.36 Temporary Construction Uses Permitted

Nothing in this By-law shall prevent *uses* incidental to construction such as a construction camp or other such temporary work camp, a tool shed, scaffold or other *building* or *structure* incidental to the construction, provided that these *uses* shall be permitted only for so long as the same are necessary for work in progress which has been neither finished nor abandoned, and for which a building permit has been issued and remains in force.

3.37 Through Lot

Where a *lot* which is not a *corner lot* has *frontage* on more than one (1) *street*, the *setback* and *front yard* requirements contained herein shall apply on each street in accordance with the provisions of the *zone* or *zones* in which such *lot* is situated.

3.38 TRCA and LSRCA Regulated Areas (Schedule "A" Overlay)

Schedule "A" includes an approximation of the areas regulated by the Toronto and Region Conservation Authority (TRCA) and the Lake Simcoe Region Conservation Authority (LSRCA). These areas are subject to TRCA's regulation and the LSRCA's regulation under Section 28 of the <u>Conservation Authorities Act</u>, as amended, for any development (including site alteration), any interference with wetlands and alterations to shorelines and *watercourses*. In this regard, TRCA or LSRCA must be contacted prior to any such work taking place in the regulated area.

Development in the <u>Conservation Authorities Act</u>, as amended, is defined as (a) the construction, reconstruction or placing of a *building* or *structure* of any kind; (b) any change to a *building* or *structure* that would have the effect of altering the *use* or potential *use* of the *building* or *structure*, increasing the size of the *building* or *structure* or increasing the number of *dwelling units* in the *building* or *structure*; (c) site grading; or (d) the temporary or permanent placing, dumping or removal of any material, originating on the site or elsewhere.

The regulated area may differ from the area delineated on Schedule "A", as it may be subject to changes resulting from new environmental information obtained by TRCA or LSRCA over time. The final boundaries of the Regulated Area shall be determined by TRCA or LSRCA, as applicable. Further, if there is a conflict between the description of regulated areas in the text of the regulation and the areas as shown on the regulated area mapping (as shown in the Schedule "A" Regulated Area delineation) the description of areas in the regulation prevails.

The following provisions shall apply to all lands within the Regulated Area (on Schedule "A" or to lands that meet the description of regulated areas in the regulation by TRCA or LSRCA, as applicable):

- a) Development (as defined above) is subject to TRCA or LSRCA review, as appropriate, and may require a permit pursuant to the applicable regulation, prior to any works taking place.
- b) The Regulated Area shown on Schedule "A" may be subject to change. The final boundaries of the Regulated Area shall be determined by TRCA or LSRCA, as appropriate.
- c) The following *uses* shall be prohibited in lands identified as *hazardous lands* or *hazardous sites*, as determined by the *Municipality* in consultation with TRCA or LSRCA, as appropriate:
 - i) institutional uses including *hospitals*, *long-term care homes*, *retirement homes*, day cares, *child care centres* and *schools*;
 - ii) essential emergency services including fire, police, ambulance stations and electrical substations; and
 - iii) *uses* associated with disposal, manufacture, treatment or storage of *hazardous substances*.

3.39 Uses Prohibited

- a) Notwithstanding any other provisions contained in this By-law, the following *uses* are prohibited in the *defined area* unless specifically permitted by this By-law: blood boiling; bone boiling; extracting oil from fish or animal matter; storing hides; soap manufacturing; tripe boiling; tanning hides and skins; manufacturing gas; manufacturing or storing fertilizers from dead animals or fish; manufacturing cement or brick; receiving, storing or dumping of liquid, jellied, congealed, or concentrated industrial wastes of any kind; metal smelting or a foundry; drop forge industries; blast furnaces; refineries; aircraft engine testing; and, an *obnoxious use*.
- b) The *use* of any land or *lot* for the purpose of a trailer park, tourist trailer park or a *mobile home* is prohibited.
- c) The *use* of any *land* or *lot* for the purposes of a track for the racing of animals, motor vehicles or motorcycles or go-carts or snowmobiles is prohibited, except such a *use* by a *club* or organization which is licensed by the *Municipality* for such *uses*.
- d) The *use* of any land or *lot* for the purpose of a *scrap yard* except as specifically provided by this By-law is prohibited.
- e) The use of any land or lot for the purpose of a waste disposal facility is prohibited.

- f) The making or establishment of pits or quarries is prohibited, and no *person* shall *use* land or *erect* any *building* or *structure* for the purpose of processing, washing, sorting, screening or crushing rock, sand or gravel except as expressly provided for in this By-law.
- g) The *use* of a *commercial vehicle*, *recreational vehicle*, truck, bus, coach or street car body, *trailer* or boat for the purposes of human habitation is prohibited.
- h) *Agricultural uses* are prohibited within the *defined area* except where specifically permitted by this By-law.

3.40 Waste Storage

The storage of garbage, recycling and other waste shall be in accordance with the following provisions:

- a) In any Commercial, Employment or Other *zone* and any R4 (Apartment) *zone*, garbage, recycling and other waste shall only be stored in a fully enclosed *waste containment structure*, with or without a roof, or within a wholly enclosed *building*.
- b) A *waste containment structure* shall only be permitted in an *interior side yard* or *rear yard*.
- c) A *waste containment structure*, where provided, shall be *setback* a minimum of 3.0 m from any abutting Residential *zone* and shall be subject to all other provisions for *accessory structures* under section 3.2.
- d) A waste containment structure shall not be permitted within any required planting strip.
- e) Notwithstanding the provisions of this section, any container temporarily *used* in association with construction activities shall be permitted in any *yard* during construction, provided it is located no closer than 1.2 m from any *lot line*.

3.41 Wellhead Protection Areas – Clean Water Act (Schedule "B")

- a) Notwithstanding any other provision of this By-law, on any *lot* located within each of the following geographic areas as delineated on Schedule "B", inclusive of Schedules "B1" through "B3", the corresponding *uses* or activities shall be prohibited or, where indicated below, shall be subject to an approved Risk Management Plan issued by the *Region*, in accordance with Table 3.41.1.
- b) For the purposes of clarity, the provisions of this subsection shall be in addition to the provisions for *wellhead protection areas* in accordance with the Oak Ridges Moraine Conservation Plan, as provided in subsection 3.21 of this By-law and as applicable under Schedule "C4" (King City). Where there is conflict, the more restrictive requirements shall apply.

Area (as delineated on Schedule "B")	Prohibited Uses and Activities		
Source Water Protection Significant Threat Area 2 (STA-2)	i)	i) The handling, storage, processing (including part of other manufacturing processes) and manufacturing <i>dense non-aqueous phase liquid</i> (DNAPLs), includir	
		1.	Dry cleaning activities which utilize DNAPLs in the cleaning processes;
		2.	Automotive sales and service which use degreasers, paints, enamels, cleaners and adhesives containing DNAPLs;
		3.	Printing, publishing and allied industrial establishments which utilize DNAPLs as part of the printing process;
		4.	Establishments selling paints, enamels, furniture strippers, paint thinners and lacquers containing DNAPLs;
		5.	Establishments which store, use or sell cleaning supplies and glass cleaners which contain DNAPLs; and
		6.	Manufacturing and industrial establishments which utilize DNAPLs as part of manufacturing and/or processing.
	ii)	munici	storage sites and facilities for the landfilling of pal waste and/or solid non-hazardous industrial or ercial waste; and
	iii)		disposal sites where liquid industrial waste is d into a well.
Source Water Protection Significant Threat Area 1	All o and:		es and activities prohibited in STA-2 area above,
(STA-1)	1	la fa st	water treatment plant & disposal facility (includes igoons, communal/municipal sewage treatment acilities, large sewage vaults at sewage pumping tations – but excluding facilities regulated under ne <u>Nutrient Management Act</u> , 2002);
	ii)		storage and disposal sites and facilities for dous liquid industrial waste at landfills and transfer hs;

Table 3.41.1 – Prohibited Uses and Activities in Wellhead Protection Areas

Area (as delineated on Schedule "B")	Proh	ibite	d Uses and Activities
	iii)	Waste storage and disposal sites and facilities for wastes described in the clauses for p, q, r, s, t and u of the definition of hazardous waste (O. Reg. 347) at landfills and transfer stations as outlined in the Assessment Reports;	
	iv)	Waste disposal facilities including:	
		1.	PCB waste;
		2.	Tailings from mines.
		3.	Petroleum refining waste sites and facilities for landfarming; and
		4.	Hazardous waste storage, treatment and disposal sites and facilities.
	V)		d salt storage facilities where the quantity is more 5,000 tonnes;
	vi)		w storage facilities and disposal sites (includes king areas):
		1.	at or above <i>grade</i> where the storage area is more than 1 ha in area, except in emergency scenarios; and
		2.	below <i>grade</i> where the storage area is more than 0.01 ha in area.
	vii)	agrid stora belo litres	-residential, industrial, commercial, institutional, cultural and multi-residential liquid fuel and fuel oil age facilities where the fuel is stored partially or w grade where the fuel quantity is more than 250 s or 2,500 litres above grade which includes, but is imited to the following facilities:
		1.	Permanent or mobile fuel or gasoline retail outlets;
		2.	Automobile service stations;
		3.	Bulk plants;
		4.	Marinas;
		5.	Private fuel outlets; and
		6.	Agricultural uses.
	viii)		handling, storage, processing (including part of r manufacturing processes) and manufacturing of

Area (as delineated on Schedule "B")	Prohibited Uses and Activities	
	<i>organic solvents</i> including, but not limited to the following:	
		 Automobile sales and service establishments which use degreasers, paints, enamels, cleaners and adhesives containing organic solvents; and
		2. Establishments which store, use or sell cleaning supplies and glass cleaners which contain <i>organic solvents</i> .
	ix)	Agricultural storage <i>buildings</i> used for agricultural source material (ASM) which includes but is not limited to the following materials:
		1. Animal manure including bedding materials;
		2. Milk house wash water;
		3. Mushroom compost;
		4. Regulated compost; and
		5. Animal yard run-off and manure.
	x)	Storage of pesticides in facilities:
		 for retail sale or storage in relation to its use in extermination where the total mass in any form (liquid, solid or gas) is more than 250 kg; and
		2. where it is manufactured, processed or wholesaled for retail and extermination where the total mass is more than 2,500 kg.
	xi)	Commercial fertilizer storage facilities for retail sale or stored in relation to its application where the total mass in any form (liquid or solid) is more than 2,500 kg;
	xii)	Agricultural outdoor confinement or farm animal yards where the number of confined animals would generate more than 300 nutrient units/ha/year; and
	xiii)	Storage facilities for Non-Agricultural Source Material (NASM) – Category 1.

b) Where a *use* is prohibited in *Significant Threat Area* 1 or *Significant Threat Area* 2, as indicated in Table 3.41.1, and the *use* was legally *existing* prior to the effective date of this By-law, the *use* shall continue to be permitted in accordance with the permitted

uses of the underlying Zone, but no expansion of any *building* or *structure* for the prohibited *use* as indicated in Table 3.41.1 of this By-law shall be permitted.

3.42 Yard and Setback Encroachments Permitted

a) Every part of any *yard* required by this By-law shall be open and unobstructed by any *structure* from the ground to the sky, provided that the *structures* listed in Table 3.42.1 shall be permitted to *encroach* into the minimum *yards* indicated for the distances specified.

Stru	icture	Yard	No part of any <i>building</i> or <i>structure</i> shall project into the specified <i>yard</i> more than:
i)	Architectural elements, including sills, belt, courses, cornices, gutters, chimneys, pilasters, eaves, parapets, canopies or fireplaces	Any <i>yard</i>	0.6 m
ii)	Window bays	Front, rear and exterior side yards only	0.9 m, at a maximum width of 3.0 m
iii)	Balconies	Front, rear and exterior side yards only	1.8 m
iv)	<i>Porches</i> not exceeding one (1) storey in height and uncovered <i>terraces</i>	Front, rear and exterior side yards only	2.4 m including eaves and cornices
v)	<i>Decks</i> with a height no greater than 0.6 m from grade	Rear and interior side yards only	Unrestricted, but no closer than 0.6 m from any <i>lot line</i>
vi)	<i>Decks</i> with a height greater than 0.6 m, but less than 3.0 m, from grade	Rear yard only	1.5 m
vii)	Air conditioners, heat pumps, <i>swimming pool</i> pumps/filters/heaters	Rear, exterior side and interior side yards only	Unrestricted, but no closer than 0.6 m from any <i>lot line</i>
viii)	Unenclosed barrier-free	Any <i>yard</i>	Unrestricted, but no

Table 3.42.1 – Permitted Yard and Setback Encroachments

Stru	ucture	Yard	No part of any <i>building</i> or <i>structure</i> shall project into the specified <i>yard</i> more than:
	wheelchair access ramps		closer than 0.6 m from any <i>lot line</i>
ix)	Rain barrels and rain harvesting system components	Rear, exterior side and interior side yards only	Unrestricted, but no closer than 0.6 m from any <i>lot line</i>
x)	<i>Porte cochère</i> , portico or similar architectural components of <i>buildings</i> <i>structures</i>	Any yard	The required minimum yard in accordance with the zone and all other provisions of this By-law (no additional encroachment is permitted)

b) Notwithstanding the *yard* and *setback* provisions of this By-law, drop awnings, clothes poles, flag poles, garden trellises, fences, retaining walls, signs erected in accordance with the provisions of the Municipality's By-law regulating signs, or other similar *accessory structures* shall be permitted in any required *yard* or in the area between the road or *street line* and the required *setback*.

Part 4 | Parking and Loading Requirements

4.1 Parking Space Requirements

A minimum number of *parking spaces* for *motor vehicles* shall be provided and maintained on a *lot* in accordance with Table 4.1.

Use	Minimum Number of Parking Spaces Required
Residential Uses	
Accessory Dwelling Unit	1.0 spaces, in addition to the parking required for the non-residential uses
Apartment Dwelling Unit	1.25 spaces per <i>apartment dwelling unit</i> , plus 0.25 spaces per <i>unit</i> designated for visitor parking
Bed and Breakfast	1.0 spaces per guest room, in addition to the parking required for the <i>principal residential dwelling</i>
Duplex Dwelling	1.5 spaces per dwelling unit
Home Occupation including a Private Home Daycare	No requirement beyond the minimum requirement for the <i>dwelling</i>
Linked Dwelling	2.0 spaces per dwelling unit
Retirement Home	1.0 spaces for every room or suite
Second Dwelling Unit	1.0 spaces per <i>second dwelling unit</i> , in addition to the parking required for the principal <i>dwelling unit</i>
Semi-detached Dwelling	2.0 spaces per dwelling unit
Single Detached Dwelling	2.0 spaces per dwelling unit
Townhouse Dwelling	2.0 spaces per dwelling unit
Triplex Dwelling	1.5 spaces per dwelling unit
Commercial Uses	
Art Gallery	1.0 spaces per 27.0 m ² of gross floor area
Automobile Body Repair Garage	4.0 spaces per service bay
Automobile Repair Garage	4.0 spaces per service bay
Automobile Sales and Service Establishment	ii.1 spaces per 27.0 m ² of <i>gross floor area</i> plus 1.0 spaces per service bay

Table 4.1 – Parking Space Requirements

Use	Minimum Number of Parking Spaces Required
Automobile Service Station	4.0 spaces and for any uses provided as an <i>accessory use</i> to the <i>automobile service station,</i> such as a <i>convenience retail store</i> , parking requirements shall be calculated separately for each <i>use</i> in accordance with subsection 4.2.2.
Automobile Washing Establishment	No minimum requirement, but <i>stacking spaces</i> may be required in accordance with the General Provisions for this <i>use</i> (section 3.6)
Bake Shop	1.0 spaces per 9.0 m ² of gross floor area
Child Care Centre	1.0 spaces per 27.0 m ² of gross floor area
Clinic	1.0 spaces per 18.0 m ² of gross floor area
Club	1.0 spaces per 27.0 m ² of gross floor area
Convenience Retail Store	1.0 spaces per 27.0 m ² of gross floor area
Custom Workshop	1.0 spaces per 27.0 m ² of gross floor area
Day Spa	1.0 spaces per 22.0 m ² of gross floor area
Farmer's Market	1.0 spaces per 27.0 m ² of gross floor area
Financial Establishment	1.0 spaces per 27.0 m ² of gross floor area
Fitness Centre	1.0 spaces per 22.0 m ² of gross floor area
Garden and Nursery Sales and Supply Establishment	1.0 spaces per 22.0 m ² of <i>gross floor area</i> devoted to <i>office uses</i> or retail display of materials, and 1.0 spaces per 37.0 m ² devoted to <i>warehouse uses</i> for storage of materials that are not on display for sale
Hotel	1.0 spaces per suite or guest room. For any <i>uses</i> provided as an <i>accessory use</i> to the <i>hotel</i> and are open to the public, such as a <i>restaurant</i> , parking requirements shall be calculated separately for each <i>use</i> in accordance with subsection 4.2.2. For clarity, any <i>accessory uses</i> provided for use by guests only shall not be subject to an additional parking requirement, such as a fitness facility provided for use by <i>hotel</i> guests.
Motel	1.0 spaces per suite or guest room
Office	1.0 spaces per 27.0 m ² of <i>gross floor area</i>
Patio	1.0 spaces per 9.0 m ² of <i>patio</i> area
Personal Service Shop	1.0 spaces per 22.0 m ² of <i>gross floor area</i>
Pet Grooming Establishment	1.0 spaces per 22.0 m ² of gross floor area

Use	Minimum Number of Parking Spaces Required
Place of Assembly	1.0 spaces per 18.0 m ² of <i>gross floor area</i>
Place of Entertainment	1.0 spaces per 18.0 m ² of <i>gross floor area</i>
Printing Establishment	1.0 spaces per 27.0 m ² of <i>gross floor area</i>
Restaurant	1.0 spaces per 9.0 m ² of gross floor area
Retail Store	1.0 spaces per 22.0 m ² of <i>gross floor area</i>
Retail Warehouse	1.0 spaces per 22.0 m ² of gross floor area
Shopping Centre	1.0 spaces per 22.0 m ² of gross floor area
Storage Depot	1.0 spaces per 60.0 m ² of <i>gross floor area</i>
Studio	1.0 spaces per 22.0 m ² of gross floor area
Supermarket	1.0 spaces per 22.0 m ² of <i>gross floor area</i>
Take-out Restaurant	1.0 spaces per 9.0 m ² of gross floor area
Taxi Dispatch Office	1.0 spaces per 27.0 m ² of <i>gross floor area</i>
Taxi Station	1.0 spaces per 27.0 m ² of <i>gross floor area</i>
Undertaking Establishment	1.0 spaces per 18.0 m ² of <i>gross floor area</i>
Veterinary Clinic	1.0 spaces per 27.0 m ² of <i>gross floor area</i>
Other Commercial Use	1.0 spaces per 27.0 m ² of <i>gross floor area</i>
Agricultural and Rural Uses	
Agricultural Use	No minimum requirement (parking for a <i>single detached dwelling</i> shall be provided)
Commercial Greenhouse	5.0 spaces or 1.0 spaces for every 23.0 m ² of <i>gross floor area</i> (excluding outdoor display and storage of vehicles), whichever is greater
Farm Greenhouse	No minimum requirement
Farm Implement Dealer	5.0 spaces or 1.0 spaces for every 23.0 m ² of <i>gross floor area</i> (excluding outdoor display and storage of <i>vehicles</i>), whichever is greater
Farm Produce Stand	No minimum requirement
Kennel	1.0 spaces for every 37.0 m ² of <i>gross floor area</i>
Nursery	1.0 spaces per 18.0 m ² of <i>gross floor area</i> devoted to <i>office uses</i> or retail display of materials, and 1.0 spaces per 37.0 m ² devoted to <i>warehouse uses</i> for storage of materials that are not on display for sale

Use	Minimum Number of Parking Spaces Required
Employment Uses	
Ancillary Retail	1.0 spaces per 22.0 m ² of <i>gross floor area</i>
Bakery	1.0 spaces for every 37.0 m ² of <i>gross floor area</i> up to 3,000.0 m ² , plus 1.0 spaces for each additional 100.0 m ² of <i>gross floor area</i> up to 6,000.0 m ² , and 1.0 spaces for each 200.0 m ² over 6,000.0 m ²
Building Supply and Equipment Depot	1.0 spaces per 27.0 m ² of <i>gross floor area</i>
Heavy Manufacturing Establishment	1.0 spaces for every 37.0 m ² of <i>gross floor area</i> up to 3,000.0 m ² , plus 1.0 spaces for each additional 100.0 m ² of <i>gross floor area</i> up to 6,000.0 m ² , and 1.0 spaces for each 200.0 m ² over 6,000.0 m ²
Heavy Service Shop	1.0 spaces for every 37.0 m ² of <i>gross floor area</i> up to 3,000.0 m ² , plus 1.0 spaces for each additional 100.0 m ² of <i>gross floor area</i> up to 6,000.0 m ² , and 1.0 spaces for each 200.0 m ² over 6,000.0 m ²
Light Manufacturing Establishment	1.0 spaces for every 37.0 m ² of <i>gross floor area</i> up to 3,000.0 m ² , plus 1.0 spaces for each additional 100.0 m ² of <i>gross floor area</i> up to 6,000.0 m ² , and 1.0 spaces for each 200.0 m ² over 6,000.0 m ²
Light Service Shop	1.0 spaces for every 37.0 m ² of <i>gross floor area</i> up to 3,000.0 m ² , plus 1.0 spaces for each additional 100.0 m ² of <i>gross floor area</i> up to 6,000.0 m ² , and 1.0 spaces for each 200.0 m ² over 6,000.0 m ²
Truck or Bus Terminal	1.0 spaces for every 37.0 m ² of <i>gross floor area</i>
Warehouse	1.0 spaces for every 37.0 m ² of <i>gross floor area</i> up to 3,000.0 m ² , plus 1.0 spaces for each additional 100.0 m ² of <i>gross floor area</i> up to 6,000.0 m ² , and 1.0 spaces for each 200.0 m ² over 6,000.0 m ²
Other Heavy Industrial Use or Light Industrial Use	1.0 spaces for every 37.0 m ² of <i>gross floor area</i> up to 3,000.0 m ² , plus 1.0 spaces for each additional 100.0 m ² of <i>gross floor area</i> up to 6,000.0 m ² , and 1.0 spaces for each 200.0 m ² over 6,000.0 m ²

Use	Minimum Number of Parking Spaces Required
Institutional Uses	
Cemetery	2.0 parking spaces
Day Nursery	1.0 spaces per 27.0 m ² of <i>gross floor area</i>
Commercial School	1.0 spaces per 27.0 m ² of <i>gross floor area</i>
Community Centre	1.0 spaces per 27.0 m ² of <i>gross floor area</i>
Community Garden	No minimum requirement.
Conservation Uses	No minimum requirement
Hospital	1.0 spaces for every two beds or for every 36.0 m ² of <i>gross floor area</i> , whichever is greater
Institutional Residence	1.0 spaces for each guest room or suite
Long-Term Care Home	1.0 spaces for every four beds
Private Park	No minimum requirement. For any facilities or <i>buildings</i> provided as an <i>accessory use</i> to the <i>private park, parking</i> requirements shall be calculated separately for each <i>use</i> in accordance with subsection 4.2.2.
Private School	Elementary school: 1.5 spaces for each teaching classroom Secondary school: 4.0 spaces for each teaching
Public Park	classroomNo minimum requirement. For any facilities or buildings provided as an accessory use to the public park, parking
	requirements shall be calculated separately for each <i>use</i> in accordance with subsection 4.2.2.
Public School	Elementary school: 1.5 spaces for each classroom
	Secondary school: 3.0 spaces for each classroom
Place of Worship	Where there are fixed seats, one parking space for every five seats or 3.0 m of bench space. Where there are no fixed seats, one parking space for every 9.0 m ² of <i>gross floor area</i> or portion thereof devoted to public use
Tourist Information Centre	1.0 spaces per 27.0 m ² of <i>gross floor area</i>
Other Institutional Use	1.0 spaces per 27.0 m ² of <i>gross floor area</i>
Other Recreational Use	2.0 spaces per court and 10.0 spaces per playing field/rink/field/pool and no minimum requirement for a playground, <i>trail</i> or picnic area

4.2 Calculation of Required Parking Spaces

4.2.1 Rounding

Where the calculation of the required number of *parking spaces* under section 4.1 results in a fraction, the value shall be rounded up to the next whole number.

4.2.2 Multiple Uses on a Lot

When a *building* or *structure* accommodates more than one (1) type of *use*, as defined in this By-law, the *parking space* requirement for the whole *building* shall be the sum of the requirements for the separate parts of the *building* occupied by the separate *uses*, including any *accessory uses* with a defined parking requirement under section 4.1.

4.2.3 Driveways Used as Parking Areas

On a *lot* with a *single detached dwelling*, *semi-detached dwelling*, *duplex dwelling* or *townhouse dwelling*, a private *driveway* devoted to the *dwelling unit* and located on the *lot* may be included in the calculation of *parking spaces*.

4.2.4 Building Additions

When a *building* has an insufficient number of *parking spaces* at the date of passing of this By-law to comply with the requirements herein, this By-law shall not be construed to require that the deficiency be made up prior to the construction of any *addition*. No *addition* may be built, however, and no change of *use* may occur, the effect of which would be an increase in that deficiency.

4.3 Designation of Accessible Parking Spaces

a) Accessible parking spaces designed to be used for persons with disabilities and displaying a permit granted from the *Province* accordingly shall be calculated in accordance with Table 4.3.1.

Table 4.3.1 – Minimum Number of Parking Spaces to be Designated asAccessible

Total Number of Required <i>Parking Spaces</i>		Minimum Number of <i>Parking Spaces</i> to be Designated as Accessible
i)	6 or fewer required parking spaces	None
ii)	7 to 15 required parking spaces	1
iii)	16 to 25 required parking spaces	2
iv)	26 to 99 required <i>parking spaces</i>	3

Total Number of Required <i>Parking Spaces</i>	Minimum Number of <i>Parking Spaces</i> to be Designated as Accessible	
v) 100 or more <i>parking spaces</i>	4% of the total number of required <i>parking spaces.</i> Where the calculation results in a fraction, the required number of parking spaces to be designated as accessible shall be rounded down where the fraction is less than 0.5 and rounded up where the fraction is greater than or equal to 0.5.	

- b) Accessible *parking spaces* shall be designated with a painted accessibility insignia and a sign.
- c) Accessible *parking spaces* shall be designated from the *parking spaces* located closest to the *principal* building entrance that is accessible from the *parking area*.
- d) Notwithstanding the provisions above, accessible *parking spaces* shall not be required for *residential uses*, except *apartment dwellings*, where they shall be calculated and designated for the required number of visitor *parking spaces*.

4.4 Parking Area and Driveway Requirements

4.4.1 Parking Space Dimensions and Requirements

- a) The minimum dimensions of a *parking space* shall be 2.8 m by 5.8 m, which shall be exclusive of any *parking aisles* or ingress and egress lanes, useable for the temporary parking or storage of *motor vehicles*, and may include a *private garage*.
- b) The minimum dimensions of an accessible *parking space* designated in accordance with section 4.3 shall be 4.5 m by 5.8 m, which shall be exclusive of any *parking aisles* or ingress and egress lanes, useable for the temporary parking or storage of *motor vehicles*.
- c) The minimum dimensions of a parallel *parking space* shall be 2.8 m by 6.7 m.
- d) A required *parking space* shall be unobstructed, and free of any *structures* and *encroachments*.

4.4.2 Driveways

a) Ingress and egress to and from required *parking areas* and required *parking spaces* in any *zone* shall be provided by means of unobstructed *driveways* at least 2.8 m in width.

- b) In any Residential *zone*, the maximum width of a *driveway* shall be 9.0 m at the *street line*.
- c) In any Residential *zone*, the width of a *driveway* on the *lot* shall not exceed the width of the *attached private garage*. For the purposes of clarity, the width of the *driveway* shall be measured perpendicular to the intended direction of travel by vehicles along the *driveway*. This maximum width shall apply to the full length of the *driveway*.
- d) In any Residential *zone*, where there is no *attached private garage*, the width of the driveway shall not exceed the width of a *private detached garage* or 6.0 m, whichever is greater.
- e) A circular, secondary or dual *driveway* shall only be permitted in a Residential *zone* accordance with the following provisions:
 - i) A circular, secondary or dual driveway shall only be permitted on a *lot* with a minimum *lot frontage* of 45.0 m.
 - ii) Where a circular, secondary or dual *driveway* is provided in any Residential *zone*, the maximum combined width of all *driveway* entrances/egresses shall be 9.0 m at the *street line*.
 - iii) Where a circular, secondary or dual driveway is provided in any Residential *zone*, the minimum distance between the driveway entrances/egresses shall be 30.0 m. For the purposes of interpreting this provision, the distance between proposed *driveway* entrances/egresses shall be measured along the applicable *street line(s)* between the *driveway* entrances/egresses.
- f) The minimum distance between a *driveway* and intersection of *street lines* measured along the *street line* intersected by such *driveway* shall be 10.0 m. Notwithstanding this provision, in any Residential *zone*, the minimum distance between a *driveway* and intersection of *street lines* shall be the lesser of 6.0 m or the minimum required *exterior side yard* plus 3.0 m.
- g) The minimum angle of intersection between a *driveway* and a *street line* shall be seventy (70) degrees.
- Approaches or *driveways* to any *parking area*, other than that required for a *single detached dwelling*, *semi-detached dwelling*, *duplex dwelling*, *townhouse dwelling* or *triplex dwelling*, shall be defined by a curb of concrete or rolled asphalt and the limits of the *parking area* shall be defined by a fence, curb or other suitable obstruction designed to provide a neat appearance.

4.4.3 Parking Area Aisles

a) Each *parking space* shall be accessed either directly by a *driveway* or a *parking aisle*. A *parking aisle* shall have a minimum width of 6.4 m. b) Where a *parking aisle* is designed to provide one-way traffic only, and the *parking spaces* are provided at an angle not exceeding 45 degrees measured at the *parking aisle*, the minimum width shall be 4.5 m.

4.4.4 Parking Area Surface

A *parking area* and the *driveway*(s) connecting the *parking area* with a *street* shall be maintained with a stable surface which is treated so as to prevent the raising of dust or loose particles. They shall, before being used, be constructed of asphalt, concrete, permeable paving, Portland cement, or like materials, and with provisions for drainage facilities.

4.4.5 Illumination

- a) Where *parking areas* are illuminated, lighting fixtures shall be so arranged that no part of any fixture shall be more than 9.0 m above the *established grade* of the *parking area*.
- b) Fixtures shall be so designed and installed that the light is directed downward, and deflected away from adjacent *lots*, roads and *streets*.

4.4.6 Parking Area Location and Planting Strip

- a) In any non-Residential *zone*, where the *lot* abuts a Residential *zone*, no part of any *parking area* shall be located closer than 3.0 m to the Residential *zone*.
- b) A *parking area* shall not be permitted in the *front yard* or *exterior side yard* of any Core Area *zone* (CAS and CAK). For clarity, a *driveway* shall be permitted.
- c) *Planting strips* shall be provided in association with a *parking area* in accordance with section 3.26, as applicable.

4.4.7 Use of Parking Spaces and Areas

- a) A *structure*, not more than 4.5 m in *height* and not more than 15.0 m² in *gross floor area* shall be permitted in any *parking area* for the purpose of accommodating a *parking area* attendant.
- b) No gasoline pumps or other service station equipment shall be located or maintained in any *parking area*. Stations for charging electric vehicles shall be permitted in any *parking area*.

4.5 Special Parking Requirements in the Core Area Zones (CAS and CAK)

a) Notwithstanding any other provision of this By-law, the minimum number of *parking spaces* required in any Core Area *zone* (CAS and CAK) shall be 1.25 *parking spaces* per *apartment dwelling unit* with no additional requirement for designated visitor parking.

- b) Any change of *use* of existing *commercial gross floor area* within any Core Area *zone* (CAS and CAK) to another permitted *commercial use* shall be exempted from the requirement, if any, to provide additional *parking spaces*, provided that all existing on-site *parking spaces* are maintained.
- c) Notwithstanding any other provision of this By-law, on a *lot* zoned Core Area (CAS or CAK), any amount of the required number of *parking spaces* may be provided on another *lot*, provided that:
 - i) the lot proposed to accommodate parking is within 90.0 m of the subject lot;
 - ii) the *lot* proposed to accommodate parking is subject to any Core Area *zone* (CAS or CAK), any other *Commercial zone*, or an *Institutional* (I) *zone*;
 - iii) a Site Plan Agreement or other agreement applicable to the lot intended to accommodate the parking shall be entered into with the *Municipality; and*
 - iv) the agreement shall be registered on the title of the lands used for the *parking spaces* to ensure the maintenance of the required number of *parking spaces*.

4.6 Loading Area Requirements

4.6.1 General

a) A minimum number of *loading space*(s) shall be provided and maintained on a *lot* in accordance with Table 4.6.1.

Table 4.6.1 – Minimum Loading Space Requirements

Use		Minimum Number of Required <i>Loading</i> <i>Spaces</i>
Resi	dential Uses	
i)	<i>Building</i> containing less than 30 <i>apartment dwelling units</i>	None
ii)	<i>Building</i> containing 30 or more <i>apartment dwelling units</i>	1
Offic	es and <i>Clinics</i>	
i)	Less than 2,000.0 m ² of gross floor area	None
ii)	2,000.0 m ² of <i>gross floor area</i> up to and including 10,000.0 m ² of <i>gross floor area</i>	1
iii)	More than 10,000.0 m ² of <i>gross floor area</i>	2

Use		Minimum Number of Required <i>Loading</i> <i>Spaces</i>
Othe	r Commercial, Institutional and Industrial Uses	
i)	Less than 250.0 m ² of gross floor area	None
ii)	250.0 m ² of <i>gross floor area</i> up to or equal to 2,000.0 m ² of <i>gross floor area</i>	1
iii)	More than 2,000.0 m ² of gross floor area	2

- b) A *loading space* shall be at least 3.6 m by 14.0 m with a minimum 4.2 m height clearance.
- c) A *loading space* shall be unobstructed, and free of any *structures* and *encroachments*.

4.6.2 Rounding

Where the calculation of the required number of *loading spaces* under subsection 4.6.1 results in a fraction, the value shall be rounded up to the next whole number.

4.6.3 Multiple Uses on a Lot

When a *building* or *structure* accommodates more than one (1) type of *use*, as defined in this By-law, the *loading space* requirement for the whole *building* shall be the sum of the requirements for the separate parts of the *building* occupied by the separate *uses*.

4.6.4 Access

Access to *loading spaces* shall be by means of a *driveway* at least 6.0 m in width contained within the *lot* on which the *loading spaces* are located within or adjoining the *zone* in which the *use* is located.

4.6.5 Loading Space Surface

The *driveways* and *loading spaces* shall be maintained with a stable surface which is treated so as to prevent the raising of dust or loose particles. They shall, before being used, be constructed of asphalt, concrete, permeable paving, Portland cement, or like materials, and with provisions for drainage facilities.

4.6.6 Loading Space Location

A loading space shall not be permitted in any front yard or exterior side yard.

4.6.7 Building Additions

When a *building* or *structure* had insufficient number of *loading spaces* at the date of the passing of this By-law to comply with the requirements herein, this By-law shall not be construed to require that the deficiency be made up prior to the construction of any *addition*. No *addition* may be built and no change of *use* may occur, however, the effect of which would be an increase in that deficiency.

4.7 Bicycle Parking Requirements

4.7.1 General

The owner or occupant of any *lot*, *building* or *structure erected* within any CAS, CAK, C1, C3, E1, I or R4 *zone* shall provide and maintain bicycle parking spaces in accordance with Table 4.7.1.

Use		Number of Required Bicycle Parking Spaces
a)	Residential Uses	
i)	Apartment Dwelling	0.25 spaces per apartment dwelling unit
ii)	Retirement Home	0.25 spaces per suite, room or unit
b)	Offices and Commercial Uses	
i)	Office	1.0 spaces per 200.0 m ² of <i>gross floor area</i>
ii)	Any Retail Commercial Use	1.0 spaces per 200.0 m ² of <i>gross floor area</i>
iii)	Restaurant or Take-Out Restaurant or Bake Shop	1.0 spaces per 100.0 m ² of gross floor area
c)	Institutional Uses	
i)	School, excluding Commercial School	5.0 spaces per classroom
ii)	Commercial School	1.0 spaces per 200.0 m ² of gross floor area

Table 4.7.1 – Minimum Bicycle Parking Space Requirements

4.7.2 Rounding

Where the calculation of the required number of bicycle parking spaces under 4.7.1 results in a fraction, the value shall be rounded up to the next whole number.

4.7.3 Multiple Uses on a Lot

When a *building* or *structure* accommodates more than one (1) type of *use*, as defined in this By-law, the bicycle parking space requirement for the whole *building* shall be the sum of the requirements for the separate parts of the *building* occupied by the separate *uses*.

4.7.4 Building Additions

When a *building* has an insufficient number of bicycle parking spaces at the date of passing of this By-law to comply with the requirements herein, this By-law shall not be construed to require that the deficiency be made up prior to the construction of any *addition*. No *addition* may be built, however, and no change of *use* may occur, the effect of which would be an increase in that deficiency.

4.7.5 Bicycle Space and Parking Area Requirements

- a) A bicycle parking space shall be an unobstructed space at 0.6 m by 1.8 m. A bicycle rack shall be provided to enable a bicycle to be locked in place.
- b) Bicycle parking spaces shall be accessed by an unobstructed aisle with a minimum width of 1.5 m.
- c) Notwithstanding any other provision of this By-law, bicycle parking shall be permitted in any *yard*, but not closer than 0.6 m to any *lot line*, and shall not be located within a *sight triangle*.

Part 5 | Zone Classifications and Zone Maps

5.1 Establishment of Zones and Zone Symbols

- a) For the purpose of this By-law, the *defined area* is divided into *zones*, the boundaries of which are shown on the attached maps composing Schedule "A".
- b) The *zones* are established in Table 5.1.
- c) The *zones* may be referred to by their name or their corresponding symbol, as indicated in Table 5.1.
- d) Where this By-law refers to a *zone* by its name or its symbol, it shall be interpreted that the By-law is referring to the lands delineated on Schedule "A" by the corresponding symbol.
- e) For convenience in referencing the *zones* in this By-law, the *zones* are categorized as "Residential *zones*", "Commercial *zones*", "Employment *zones*" and "Other *zones*" as indicated in Table 5.1.
- f) For convenience purposes only, Table 5.1 describes the purpose of the Zone in the third column. This column does not form a part of this By-law.

Zone	Zone		Zone Symbol	Description of the Zone
a)	a) Residential Zones			
	i)	Residential – Single Detached	R1	Single detached dwellings on lots with a minimum lot frontage of 24.0 m.
	ii)	Residential – Single Detached "A"	R1A	Single detached dwellings on lots with a minimum lot frontage of 15.0 m.
	iii)	Residential – Singled Detached "B"	R1B	Single detached dwellings on lots with a minimum lot frontage of 12.0 m.
	iv)	Residential – Singled Detached "C"	R1C	Single detached dwellings on lots with a minimum lot frontage of 15.0 m.
	V)	Residential – Singled Detached "D"	R1D	Single detached dwellings on lots with a minimum lot frontage of 21.0 m.

Table 5.1: Establishment of Zones

Zone			Zone Symbol	Description of the Zone
	vi)	Residential – Singled Detached "E"	R1E	Single detached dwellings on lots with a minimum lot frontage of 28.0 m.
	vii)	Residential – Singled Detached "F"	R1F	Single detached dwellings on lots with a minimum lot frontage of 28.0 m.
	viii)	Residential – Estate	RE	This zone provides for single detached dwellings on large estate lots.
	ix)	Residential – Semi-Detached	R2	This zone is used for semi-detached dwellings, linked dwellings and duplexes.
	x)	Residential – Townhouse	R3	This zone is used for townhouse dwellings and triplexes.
	xi)	Residential – Apartment	R4	This zone is used for apartment dwellings and other multi-unit residential uses, such as retirement homes.
b)	Comm	nercial Zones		
	i)	Core Area – Schomberg	CAS	This zone applies to the core area of Schomberg, with a mix of permitted uses, including commercial and residential.
	ii)	Core Area – King City	CAK	This zone applies to the core area of King City, with a mix of permitted uses, including commercial and residential.
	iii)	Commercial – General	C1	A broad range of commercial uses.
	iv)	Commercial – Highway	C2	Permits commercial uses oriented to the travelling public.

Zone			Zone Symbol	Description of the Zone	
	V)	Commercial – Shopping Centre	C3	A wide range of retail and similar commercial uses.	
C)	Empl	oyment Zones			
	i)	Employment – Restricted	E1	Permits a more limited range of employment and industrial uses.	
	ii)	Employment – General	E2	Permits a broader range of employment and industrial uses.	
d)	Other	Zones			
	i)	Institutional	I	A wide range of institutional uses, such as schools and government uses.	
	ii)	Future Use	F	Permits existing uses and is intended to be rezoned in the future to accommodate future uses or development.	LPAT Appeal: PL170869 Table 5.1(d)(ii)
	iii)	Open Space	OS	Permits open space and park uses.	
	iv)	Environmental Protection	EP	Uses are principally limited to conservation of natural heritage/hazard features.	

5.2 Zoning Map

The maps attached comprising Schedule "A", and inclusive of Schedules "A1" through "A6", may be cited collectively as the "Zoning Maps", and are hereby declared to form part of this By-law.

5.3 Holding (H) Symbol

Where a *zone* is followed by a holding symbol (H), the following provisions shall apply:

a) Only legally existing *uses*, *buildings* and *structures* shall be permitted until such time as the Holding Symbol (H) is removed by an amendment to this By-law passed pursuant to Section 36 of the <u>Planning Act</u>, as amended. *Council* may amend this Bylaw to remove the Holding Symbol (H) to permit the development of lands subject to the Holding Symbol (H) in accordance with the provisions of this By-law and Section 36 of the <u>Planning Act</u>, as amended.

- b) *Council* may amend the By-law to remove the Holding Symbol (H) from all parts of the land or in stages.
- c) Where *Council* has passed a By-law under Section 36 of the <u>Planning Act</u> outlining site-specific conditions for removing the Holding Symbol (H), the removal of the Holding Symbol (H) shall be in accordance with the site-specific zoning by-law.
- d) Where there are no site-specific conditions for removing a "H" Holding symbol passed by a By-law under Section 36 of the <u>Planning Act</u>, *Council* may amend this By-law to remove the Holding "H" symbol at such time as the *Municipality* has confirmed that satisfactory arrangements have been made with respect to water and sanitary servicing, and, as may be applicable, Site Plan Control Approval under Section 41 of the <u>Planning Act</u> has been obtained, together with a related Site Plan Development Agreement.

5.4 Special Policy Area (-SPA) Suffix (Schomberg)

Where a *zone* is followed by a "-SPA" suffix, the lands are subject to a *special policy area* in accordance with the provisions of the Official Plan, and the regulations made under the <u>Conservation Authorities Act</u>, as amended. Where the "-SPA" suffix applies, the following provisions shall apply:

- a) The placing or removal of fill of any kind, construction in the floodplain or alteration of any watercourse shall not be permitted without the approval of the Lake Simcoe Region Conservation Authority and any applicable Provincial ministries or authorities, in consultation with the *Municipality*.
- b) Prior to the issuance of a building permit, whether related to any new *buildings* or *structures*, and any *additions*, or the repair, renovation or reconstruction of *buildings* and *structures*, the *Municipality* shall consult with the Lake Simcoe Region
 Conservation Authority to assess any proposed or necessary *floodproofing standards*, and any such requirements shall be implemented to the satisfaction of the Lake
 Simcoe Region Conservation Authority and the *Municipality*.
- c) Prior to issuance of a Certificate of Occupancy and/or Letter of Compliance, that any required *floodproofing standards* in accordance with clause b) of this section be verified to the satisfaction of the *Municipality,* in consultation with the Lake Simcoe Region Conservation Authority.
- d) Notwithstanding any other provision of this By-law, the following *uses* shall be prohibited:
 - i) the sale and/or storage of chemical or hazardous or toxic substances which, under flood conditions or failure of flood proofing measures, would pose an

unacceptable risk to public safety in the event of discharge from the normal containment device or facility;

- ii) institutional uses such as *hospitals*, *long-term care homes*, *retirement homes*, day cares including *private home day cares*, *child care centres* and *schools*; and
- essential emergency services, such as fire, police and ambulance services, electrical substations and utility uses that would be impaired during an emergency as a result of flooding or the failure of flood proofing measures.

5.5 Zoning Map Interpretation

5.5.1 Zone Symbols

The symbols used on Schedules "A" and "A1" through "A6" attached hereto, refer to the appropriate *zones* established in section 5.1 of this By-law. A reference in this By-law to Schedule "A" is deemed to be inclusive of Schedules "A" and "A1" through "A6", inclusive.

5.5.2 Site Specific Exception Zones (-X)

Where a *zone* symbol shown on Schedule "A" is followed by a dash (-) and a number, the affected lands shall be subject to the special provisions of the corresponding site-specific exception *zone* under section 6.5 (for Residential *zones*), section 7.5 (for Commercial *zones*), section 8.5 (for Employment *zones*) or section 9.5 (for Other *zones*).

5.5.3 Conservation Authority Regulation Limit Overlay on Schedule "A"

In addition to the base mapping information, such as road labels and parcel fabric, as well as the delineation and labelling of *zones*, Schedule "A" includes an approximation of the Toronto and Region Conservation Authority Regulation Limit and the Lake Simcoe Region Conservation Authority Regulation Limit. Where this overlay is shown, the general provisions of section 3.38 shall apply.

5.5.4 Zone Boundaries

The extent and boundaries of all *zones* are shown on Schedule "A" attached hereto, and all such *zones* are hereby defined as areas to which the provisions of this By-law shall respectively apply.

- a) Where a *zone* boundary is indicated as following a *street*, or is indicating as following the centre line of a *street*, the boundary of the *zone* shall be the centre line of such *street*.
- b) Where a *zone* boundary is indicated as approximately following *lot lines* shown on a registered plan of subdivision or *lots* registered in the appropriate Registry Office or Land Titles Office, the boundary shall follow such *lot lines*.
- c) Where a *zone* boundary is indicated as passing through undeveloped land, the said *zone* boundary shall be scaled from the attached Schedules.
- d) Where a *zone* boundary is indicated as following a natural heritage feature, such as a woodlot, or wetland, such *zone* boundary shall be interpreted as following the boundary of the natural heritage feature.
- e) Where a *street*, electrical transmission line right-of-way or *watercourse* is included on Schedule "A", they shall unless otherwise indicated be included in the *zone* of the adjoining property on either side thereof.
- f) Where a *street*, electrical transmission line right-of-way, or *watercourse* is included on Schedule "A" and serves as a boundary between two or more different *zones*, a line midway on such *street*, right-of-way or watercourse shall be considered the boundary between *zones* unless clearly indicated otherwise.
- g) In the event a dedicated *street* shown on any Schedule forming part of this By-law is closed, the property formerly in such *street* shall be included within the *zone* of the adjoining property on either side of such closed *street*. If a closed *street* is the boundary between two or more different *zones*, the new *zone* boundaries shall be the former centre line of the closed *street*.

Part 6 | Residential Zones

6.1 List of Residential Zones

For convenience purposes, the Residential *zones*, as defined in Table 5.1, are also shown in Table 6.1.

Zone		Zone Symbol	
Residential 2	Residential Zones		
i)	Residential – Single Detached	R1	
ii)	Residential – Single Detached "A"	R1A	
iii)	Residential – Single Detached "B"	R1B	
iv)	Residential – Single Detached "C"	R1C	
V)	Residential – Single Detached "D"	R1D	
vi)	Residential – Single Detached "E"	R1E	
vii)	Residential – Single Detached "F"	R1F	
viii)	Residential – Estate	RE	
ix)	Residential – Semi-Detached	R2	
x)	Residential – Townhouse	R3	
xi)	Residential – Apartment	R4	

Table 6.1 – Residential Zones

6.2 Permitted Uses

No person shall *use* any *lot*, *building* or *structure* for any purpose except for one or more of the *uses* as permitted in accordance with Tables 6.2a (Residential *zones for single detached dwellings*) and 6.2b (Residential *zones* for other *dwelling* types). *Uses* permitted in the Residential *zones* are denoted by the symbol "•" in the column applicable to that *zone* and corresponding with the row for a permitted *use* in Table 6.2.

Use	R1	R1A	R1B	R1C	R1D	R1E	R1F	RE
Single detached dwelling	•	•	•	•	•	•	•	•
Conservation uses	•	•	•	•	•	•	•	•
Group home (1) (2)	•	•	•	•	•	•	•	•
Trail	•	•	•	•	•	•	•	•
Specified Accessory Uses								
Bed and breakfast (2)	•	•	•	•	•	•	•	•
Home occupation (2)	•	•	•	•	•	•	•	•
Private home day care (2)	•	•	•	•	•	•	•	•
Second dwelling unit (2)	•	•	•	•	•	•	•	٠

Table 6.2a – Uses	Permitted in the	e Residential Zones	(Single Detached	Dwellings)
			(Onigic Detached	Dwennigs)

Special Provisions:

- (1) This *use* is subject to *amenity area* requirements under section 3.3.
- (2) This use is subject to special provisions under Part 3.

Table 6.2b – Uses Permitted in the ResidentialZones (Other Dwelling Types)

Use		R2	R3	R4
Semi-detached dwelling	g	٠		
Duplex dwelling	(1)	٠		
Linked dwelling		٠		
Townhouse dwelling	(1)		٠	
Triplex dwelling	(1)		٠	
Apartment dwelling	(1)			•
Retirement home	(1)			•
Long-term care home				•
Conservation uses		•	•	•
Group home	(1) (2)	•	•	•
Institutional residence	(1) (2)			•
Trail		٠	٠	•
Specified Accessory U	ses			
Bed and breakfast	(2)			
Home occupation	(2)	•	٠	•
Private home day care	(2)	٠	٠	
Second dwelling unit	(2)	•	•	

Special Provisions:

- (1) This use is subject to amenity area requirements under section 3.3.
- (2) This use is subject to special provisions under Part 3.

6.3 Lot and Building Requirements

No *person* shall within any Residential *zone use* any *lot*, or *erect*, *alter* or *use* any *building* or *structure* except in accordance with Tables 6.3a, 6.3b and 6.3c.

Table 6.3a – Lot and Building Requirements for the Residential Zones (Single Detached Dwellings)

Requirement	R1	R1A	R1B	R1C
Minimum Lot Area	As legally <i>existing</i>	450.0 m ²	As legally existing	As legally <i>existing</i>
Minimum Lot Frontage	24.0 m	15.0 m	12.0 m	15.0 m
Minimum Front Yard	7.5 m ⁽¹⁾	4.5 m ⁽³⁾	The lesser of 6.0 m or as legally <i>existing</i> (1)	6.0 m ⁽¹⁾
Minimum Rear Yard	10.0 m	7.5 m	6.0 m	7.5 m
Minimum <i>Interior Side</i> Yard	3.6 m	1.5 m	The lesser of 2.4 m or as legally <i>existing</i>	Where <i>building</i> <i>height</i> is less than or equal to 6.0 m: 1.8 m ⁽²⁾ Where <i>building</i> <i>height</i> is greater than 6.0 m: 2.4 m ⁽²⁾ Where there is no <i>attached</i> <i>garage</i> , at least one minimum <i>interior side</i> <i>yard</i> shall be 3.0 m
Minimum <i>Exterior Side</i> Yard	4.5 m	4.5 m ⁽³⁾	The lesser of 4.5 m or as legally <i>existing</i>	4.5 m

Requirement	R1	R1A	R1B	R1C
Maximum <i>Lot</i> <i>Coverage</i>	20%	35%	45%	35%
Minimum <i>Pervious</i> <i>Surface</i> (as a percentage of the <i>lot</i>)	40%	35%	25%	40%
Minimum <i>Pervious</i> <i>Surface</i> (as a percentage of the <i>front</i> <i>yard</i>)	50%	30%	No requirement	35%
Maximum Height	11.0 m	11.0 m	11.0 m	9.0 m

Notations to Table 6.3a:

- ⁽¹⁾ The required minimum *front yard* may be reduced in accordance with section 3.16.
- ⁽²⁾ For the purposes of clarity, the *building height* shall be measured for the whole *building*. The required *interior side yard setbacks* shall be the same on either side of the *lot* based on the measured *height* of the whole *building*.
- ⁽³⁾ Attached garages in the R1A zone are subject to special provisions under subsection 6.4.1.

Table 6.3b – Lot and Building Requirements for the Residential Zones (Single Detached
Dwellings – continued)

Requirement	R1D	R1E	R1F	RE
Minimum Lot Area	As legally existing	As legally <i>existing</i>	As legally existing	8,000.0 m ²
Minimum Lot Frontage	21.0 m	28.0 m	28.0 m	60.0 m
Minimum Front Yard	7.5 m ⁽¹⁾	8.5 m ⁽¹⁾	7.0 m	9.0 m
Minimum Rear Yard	7.5 m	7.5 m	10.0 m	23.0 m
Minimum <i>Interior Side</i> Yard	Where <i>building</i> <i>height</i> is less than or equal to 6.0 m: 1.8 m ⁽²⁾ Where <i>building</i> <i>height</i> is greater than 6.0 m: 3.6 m ⁽²⁾	Where <i>building</i> <i>height</i> is less than or equal to 6.0 m: 2.4 m ⁽²⁾ Where <i>building</i> <i>height</i> is greater than 6.0 m: 3.6 m ⁽²⁾	3.6 m	4.5 m
Minimum <i>Exterior Side</i> Yard	4.5 m	4.5 m	4.5 m	4.5 m
Maximum <i>Lot</i> <i>Coverage</i>	30%	30%	30%	15%
Minimum <i>Pervious</i> <i>Surface</i> (as a percentage of the <i>lot</i>)	45%	45%	50%	70%
Minimum <i>Pervious</i> <i>Surface</i> (as a percentage of the <i>front</i> <i>yard</i>)	40%	45%	50%	50%
Maximum Height	9.0 m	10.0 m	11.0 m	11.0 m

Notations to Table 6.3b:

- ⁽¹⁾ The required minimum *front yard* may be reduced in accordance with section 3.16.
- ⁽²⁾ For the purposes of clarity, the *building height* shall be measured for the whole *building*. The required *interior side yard setbacks* shall be the same on either side of the *lot* based on the measured *height* of the whole *building*.

Table 6.3c – Lot and Building Requirements for the Residential Zones (Other Dwelling Types)

Requirement	R2	R3	R4
Minimum Lot Area	225.0 m ² per <i>dwelling unit</i>	175.0 m² per <i>dwelling unit</i>	1,000.0 m ²
Minimum Lot Frontage	7.5 m (9.0 m for a <i>corner lot</i>)	6.0 m (9.0 m for a <i>corner lot</i>)	24.0 m
Minimum Front Yard	4.5 m	4.5 m	4.5 m
Minimum Rear Yard	7.5 m	7.5 m	7.5 m
Minimum <i>Interior Side</i> Yard	1.5 m (or 0.0 m where the <i>dwelling unit</i> is <i>attached</i> to another <i>dwelling</i> <i>unit</i>)	1.5 m (or 0.0 m where the <i>dwelling unit</i> is <i>attached</i> to another <i>dwelling</i> <i>unit</i>)	3.5 m
Minimum <i>Exterior Side</i> Yard	4.5 m	4.5 m	4.5 m
Maximum Lot Coverage	35%	40%	35%
Minimum <i>pervious</i> <i>surface</i> as a percentage of the <i>lot</i>	35%	30%	25%
Minimum <i>pervious</i> <i>surface</i> as a percentage of the <i>front yard</i>	30%	25%	20%
Maximum Height	11.0 m	11.0 m	11.0 m

6.4 Residential Zone Provisions

6.4.1 Special Attached Garage Requirements in the R1A Zone

The following additional provisions shall apply to the R1A zone:

a) The maximum width of an *attached private garage* shall be in accordance with the following table:

Lot	Frontage	Maximum Width of an <i>Attached Private</i> <i>Garage</i>
i)	15.0 m to less than 18.0 m	50% of the width of the main building
ii)	18.0 m to less than 21.0 m	50% of the width of the <i>main building</i> or 9.0 m, whichever is less
iii)	21.0 m or greater	50% of the width of the <i>main building</i> or 9.0 m, whichever is less

- b) The attached private garage shall be setback from the *front lot line* or *exterior side lot line*, as the case may be, by an additional 1.0 m relative to the *setback* of the *main building*.
- c) Where the width of the *attached private garage* exceeds 6.25 m, the face of the *attached private garage* in excess of 6.25 m shall be located a further 1.5 m from the *front lot line* than the front face of the initial 6.25 m face of the *attached private garage*.
- d) In no case shall an *attached private garage* be permitted to be located closer to the *front lot line* or *exterior side lot line* than the remainder of the *main building*.

6.5 Residential Zone Exceptions

Notwithstanding any other provision of this By-law, the following special provisions shall apply to lands referenced in this table and delineated on Schedule "A". Unless otherwise stated in the table, all other provisions of this By-law shall apply, including the provisions of the parent *zone*.

No.		Exception (Schedule "A")	By-law Number(s)	Urban Area	
6.5.1	F	R1 Zone Exception	S		
6.5.1.	1	R1-1	2007-136	Schomberg	
All pro	ovisio	ons of the R1-9 zon	e shall apply, except	that:	
a)	The	e minimum <i>exterior</i>	<i>side yard</i> shall be 2.	55 m.	
6.5.1.	2	R1-2	97-136, 99-75	Schomberg	
All pro	ovisio	ons of the R1 zone	shall apply, except th	nat:	
a)		e minimum <i>lot front</i> 0 m.	age shall be 12.0 m.	For a corner lot, the minimum lot frontage shall be	
b)	The	e minimum <i>lot area</i>	shall be 360.0 m ² .		
C)		e minimum <i>front ya</i> vate garage shall be	•	ovided that the minimum front yard to an attached	
d)	The	e minimum <i>rear yar</i>	d shall be 7.5 m.		
e)			•	2 m. Where there is no <i>attached private garage</i> or a 5 m for one <i>side yard</i> .	
f)	The	e minimum <i>exterior</i>	side yard shall be 4.	5 m.	
g)	The	e maximum <i>lot cove</i>	erage shall be 40%.		
h)	The	e maximum <i>buildin</i> g	<i>g height</i> shall be 9.5	m.	
i)	The	e minimum width of	an attached private	<i>garage</i> shall be 6.25 m.	
j)	An <i>attached private garage</i> shall not project more than 2.5 m from the main front wall of either the first or second <i>storey</i> , whichever of the main front walls projects furthest towards the <i>front lot line</i> .				
6.5.1.	3	R1-3	99-75	Schomberg	
All pro	All provisions of the R1-2 zone shall apply, except that:				
a)	Th	e minimum <i>front ya</i>	rd shall be 6.0 m.		
b)	The m.	e minimum <i>rear yar</i>	d for lots 39, 40, and	41 on Subdivision Plan 19T-96K01 shall be 15.0	

No.		Exception	By-law	Urban Area		
c)		•	•	39, 40, and 41 shall be 7.0 m and <i>buildings</i> with flat		
		ofs shall be prohibite				
6.5.1.		R1-4	99-75	Schomberg		
All pro	ovisio	ons of the R1-2 zon	e shall apply, except	that:		
a)	The	e minimum <i>rear yar</i>	d shall be 10.0 m.			
6.5.1.	5	R1-5	99-75	Schomberg		
All pro	ovisio	ons of the R1-9 zon	e shall apply, except	that:		
a)	The	e minimum <i>lot front</i>	age shall be 15.0 m.			
6.5.1.	6	R1-6	2007-149	Schomberg		
All pro	ovisio	ons of the R1-9 zon	e shall apply, except	that:		
a)	The	e minimum <i>rear yar</i>	d shall be 9.5 m.			
b)	The	e maximum <i>buildin</i> g	g height shall be 9.5	m.		
6.5.1.7 R1-7 2007-136 Schomberg		Schomberg				
All pro	ovisio	ons of the R1-9 zon	e shall apply, except	that:		
a)	•	oublic s <i>treet</i> shall be t less than 6.0 m in		a shared common element condominium <i>driveway</i>		
b)	Th	e minimum <i>setback</i>	from Highway 9 sha	ll be 14.0 m.		
6.5.1.	8	R1-8	2007-149	Schomberg		
All pro	ovisio	ons of the R1-9 zon	e shall apply, except	that:		
a)	The	e maximum <i>buildin</i> g	<i>g height</i> shall be 9.5	m.		
6.5.1.	9	R1-9	97-136	Schomberg		
All pro	All provisions of the R1 <i>zone</i> shall apply, except that:					
a)	The minimum <i>lot frontage</i> shall be 15.0 m. For a <i>corner lot</i> , the minimum <i>lot frontage</i> shall be 18.0 m.					
b)	The minimum <i>lot area</i> shall be 450.0 m ² .					
C)	The minimum <i>front yard</i> shall be 4.5 m, provided that the minimum <i>front yard</i> to an <i>attached private garage</i> shall be 6.4 m.					
d)	The	e minimum <i>rear yar</i>	d shall be 7.5 m.			
e)	The	e minimum interior	side yard shall be 1.2	2 m. Where there is no attached private garage or a		

No.		Exception (Schedule "A")	By-law Number(s)	Urban Area		
	<i>carport</i> , the minimum <i>side yard</i> shall be 4.5 m for one <i>side yard</i> .					
f)	The minimum <i>exterior side yard</i> shall be 4.5 m.					
g)	Th	e maximum <i>lot cov</i> e	erage shall be 40%.			
h)	Th	e maximum <i>buildin</i> g	g height shall be 9.5	m.		
i)	Th	e minimum width of	an attached private	<i>garage</i> shall be 6.25 m.		
j)	the		•	t more than 2.5 m from the main front wall of either main front walls projects furthest towards the <i>front</i>		
6.5.1	.10	R1-10	85-74	King City		
All pr	ovisi	ons of the R1 zone	shall apply, except th	nat:		
a)	Th	e minimum <i>lot front</i>	age shall be 36.0 m.			
b)	Th	e minimum <i>lot area</i>	shall be 3,100.0 m ² .			
c)	Th	e minimum <i>front ya</i>	<i>rd</i> shall be 10.0 m.			
d)	Th	e minimum <i>rear yaı</i>	rd shall be 20.0 m.			
e)	Th	e minimum <i>side yai</i>	rd shall be 5.0 m.			
f)	Th	e maximum <i>lot cove</i>	e <i>rage</i> shall be 15%.			
6.5.1	.11	R1-11	85-74	King City		
All pr	ovisi	ons of the R1 zone	shall apply, except th	nat:		
a)	Th	e minimum <i>lot front</i>	age shall be 40.0 m.			
b)	Th	e minimum <i>lot area</i>	shall be 6,800.0 m ² .			
C)	Th	e minimum <i>front ya</i>	<i>rd</i> shall be 15.0 m.			
d)	d) The minimum <i>rear yard</i> shall be 20.0 m.					
e)	e) The minimum <i>side yard</i> shall be 7.5 m.					
f)	f) The maximum <i>lot coverage</i> shall be 15%.					
6.5.1	.12	R1-12	2008-46, 2009-63	King City		
All pr	ovisi	ons of the R1 zone	shall apply, except th	nat:		
a)	a) The minimum <i>lot frontage</i> shall be 30.0 m.					
b)	Th	e minimum <i>lot dept</i>	<i>h</i> shall be 35.0 m.			
c)	Th	e minimum <i>front ya</i>	rd shall be 10.0 m.			

No.		Exception (Schedule "A")	By-law Number(s)	Urban Area		
d)	Th	The minimum <i>rear yard</i> shall be 14.0 m.				
e)	Th	e minimum interior	side yard shall be 4.	5 m.		
f)	Th	e minimum <i>exterior</i>	<i>side yard</i> shall be 6.	0 m.		
g)	Th	e maximum <i>buildin</i> g	<i>height</i> shall be 11.0) m.		
h)		e R1 zoned lot 48 o juirements, except t		livision 19T-06K05 shall be subject to the R1 zone		
	i)	The minimum	<i>ot area</i> shall be 8,00	00.0 m ² ;		
	ii)	The minimum	ot frontage shall be	60.0 m;		
	iii)	The minimum	front yard shall be 9.	0 m;		
	iv)	The minimum	<i>rear yard</i> shall be 23	.0 m; and		
	v)	The maximum	<i>lot coverage</i> shall be	e 15%.		
6.5.1	.13	R1-13	2008-46, 2009-63	King City		
All pr	ovisio	ons of the R1 zone	shall apply, except th	nat:		
a)	Th	e minimum <i>lot front</i>	age shall be 24.0 m.			
b)	Th	e minimum <i>lot dept</i> i	h shall be 35.0 m.			
c)	Th	e minimum <i>front ya</i>	rd shall be 8.0 m.			
d)	Th	e minimum <i>rear yar</i>	d shall be 10.0 m.			
e)	Th	e minimum interior	side yard shall be 2.4	4 m.		
f)	Th	e minimum <i>exterior</i>	side yard shall be 4.	5 m.		
g)	Th	e maximum <i>buildin</i> g	<i>height</i> shall be 11.0) m.		
6.5.1	.14	R1-14	2008-46, 2009-63	King City		
All pr	ovisio	ons of the R1 zone	shall apply, except th	nat:		
a)	The minimum <i>lot frontage</i> shall be 18.0 m.					
b)	The minimum <i>lot depth</i> shall be 30.0 m.					
c)	The minimum <i>front yard</i> shall be 6.0 m.					
d)	The minimum <i>rear yard</i> shall be 10.0 m.					
e)	The minimum <i>interior side yard</i> shall be 1.5 m.					
f)	Th	e minimum <i>exterior</i>	side yard shall be 4.	5 m.		
g)	Th	e maximum <i>buildin</i> g	<i>g height</i> shall be 11.0) m.		

No.		Exception (Schedule "A")	By-law Number(s)	Urban Area
6.5.1	.15	R1-15	2008-46, 2009-63	King City
All pr	ovisio	ons of the R1 zone	shall apply, except th	nat:
a)	Th	e minimum <i>lot front</i>	age shall be 12.0 m.	
b)	Th	e minimum <i>lot dept</i> i	h shall be 30.0 m.	
c)	Th	e minimum <i>front ya</i>	rd shall be 4.5 m.	
d)	Th	e minimum <i>rear yar</i>	d shall be 7.5 m.	
e)	Th	e minimum <i>interior</i>	s <i>ide yard</i> shall be 1.2	2 m.
f)	Th	e minimum <i>exterior</i>	side yard shall be 4.	5 m.
g)	Th	e maximum <i>buildin</i> g	<i>g height</i> shall be 11.0) m.
6.5.1	.16	R1-16	2008-91	King City
All pr	ovisio	ons of the R1 zone	shall apply, except th	nat:
a)	Th	e minimum <i>lot front</i>	age shall be 24.0 m.	
b)	Th	e minimum <i>lot area</i>	shall be 1,400.0 m ² .	
c)	Th	e minimum <i>front ya</i>	rd shall be 7.5 m.	
d)	Th	e minimum <i>rear yar</i>	d shall be 10.0 m.	
e)	Th	e minimum <i>interior</i>	side yard shall be 2.4	4 m.
f)	Th	e minimum <i>exterior</i>	side yard shall be 4.	5 m.
g)	Th	e maximum <i>buildin</i> g	g height shall be 9.5	m.
6.5.1	.17	R1-17	2008-91	King City
All pr	ovisio	ons of the R1 zone	shall apply, except th	nat:
a)	Th	e minimum <i>lot front</i>	age shall be 20.0 m.	
b)	The minimum <i>lot area</i> shall be 800.0 m^2 .			
c)	The minimum <i>front yard</i> shall be 7.5 m.			
d)	The minimum <i>rear yard</i> shall be 7.5 m.			
e)	The minimum <i>interior side yard</i> shall be 2.0 m.			
f)	The minimum exterior side yard shall be 4.5 m.			
g)	Th	e maximum <i>buildin</i> g	g height shall be 9.5 i	m.
6.5.1	.18	R1-18	2008-91	King City

No.		Exception (Schedule "A")	By-law Number(s)	Urban Area
All prov	visio	ons of the R1 zone	shall apply, except th	nat:
a) ·	The	e minimum lot fronte	age shall be 18.0 m.	
b)	The	e minimum <i>lot area</i>	shall be 655.0 m².	
c) .	The	e minimum <i>front yai</i>	rd shall be 7.5 m.	
d) .	The	e minimum <i>rear yar</i>	d shall be 7.5 m.	
e)	The	e minimum <i>interior</i> s	side yard shall be 1.5	5 m.
f) -	The	e minimum <i>exterior</i>	<i>side yard</i> shall be 4.	5 m.
g) .	The	e maximum <i>building</i>	<i>height</i> shall be 9.5 ا	m.
6.5.1.19	9	R1-19	2008-91	King City
All prov	visio	ons of the R1 zone	shall apply, except th	nat:
a) ·	The	e minimum lot fronte	age shall be 17.5 m.	
b)	The	e minimum <i>lot area</i>	shall be 720.0 m ² .	
c) .	The	e minimum <i>front yai</i>	rd shall be 7.5 m.	
d)	The	e minimum <i>rear yar</i>	d shall be 7.5 m.	
e) .	The	e minimum <i>interior</i> s	side yard shall be 1.5	5 m.
f) -	The	e minimum <i>exterior</i>	<i>side yard</i> shall be 4.	5 m.
g) -	The	e maximum <i>building</i>	<i>height</i> shall be 9.5 ا	m.
6.5.1.20	0	R1-20	2012-59	King City
All prov	visio	ons of the R1 zone	shall apply, except th	nat:
a) ⁻	The	e minimum <i>lot front</i> a	age shall be 24.0 m.	
b)	The minimum <i>lot depth</i> shall be 35.0 m.			
c) .	The minimum <i>front yard</i> shall be 8.0 m.			
d) -	The minimum <i>rear yard</i> shall be 10.0 m.			
e) -) The minimum <i>interior side yard</i> shall be 2.4 m.			
f) -	The minimum <i>exterior side yard</i> shall be 4.5 m.			
g)	The	e maximum <i>buildin</i> g	<i>height</i> shall be 11.0) m.
6.5.1.2 [,]	1	R1-21	2012-59	King City

No.		Exception (Schedule "A")	By-law Number(s)	Urban Area
All pr	ovisio	ons of the R1 zone	shall apply, except th	nat:
a)	The	e minimum <i>lot front</i> a	age shall be 18.0 m.	
b)	The	e minimum <i>lot deptl</i>	h shall be 30.0 m.	
c)	The	e minimum <i>front yai</i>	rd shall be 6.0 m.	
d)	The	e minimum <i>rear yar</i>	d shall be 10.0 m.	
e)	The	e minimum <i>interior</i> :	side yard shall be 1.5	5 m.
f)	The	e minimum <i>exterior</i>	<i>side yard</i> shall be 4.	5 m.
g)	The	e maximum <i>building</i>	<i>height</i> shall be 11.0	m.
6.5.1	.22	R1-22	2012-59	King City
All pr	ovisio	ons of the R1 zone	shall apply, except th	nat:
a)	The	e minimum <i>lot front</i> a	age shall be 12.0 m.	
b)	The	e minimum <i>lot deptl</i>	h shall be 30.0 m.	
c)	The	e minimum <i>front yai</i>	rd shall be 4.5 m.	
d)	The	e minimum <i>rear yar</i>	d shall be 7.5 m.	
e)	The	e minimum <i>interior</i> :	s <i>ide yard</i> shall be 1.2	2 m.
f)	The	e minimum <i>exterior</i>	<i>side yard</i> shall be 4.	5 m.
g)	The	e maximum <i>building</i>	<i>height</i> shall be 11.0	m.
6.5.1	.23	R1-23	2012-157	King City
All pr	ovisio	ons of the R1 zone	shall apply, except th	nat:
a)	The	e minimum <i>lot front</i> a	age shall be 24.0 m.	
b)	The minimum <i>lot area</i> shall be 1,000.0 m ² .			
c)	The minimum <i>front yard</i> shall be 7.5 m.			
d)	The minimum <i>rear yard</i> shall be 7.5 m.			
e)	The minimum interior side yard shall be 2.4 m.			
f)	The minimum exterior side yard shall be 4.5 m.			
g)	The maximum <i>building height</i> shall be 11.0 m.			
6.5.1	.24	R1-24	2012-157	King City

No.		Exception (Schedule "A")	By-law Number(s)	Urban Area	
All pro	provisions of the R1 zone shall apply, except that:				
a)	Th	e minimum <i>lot front</i> a	age shall be 20.0 m.		
b)	Th	e minimum <i>lot area</i>	shall be 800.0 m ² .		
C)	Th	e minimum <i>front ya</i>	rd shall be 7.5 m.		
d)	Th	e minimum <i>rear yar</i>	d shall be 7.5 m.		
e)	Th	e minimum <i>interior</i> :	side yard shall be 2.0) m.	
f)	Th	e minimum <i>exterior</i>	<i>side yard</i> shall be 4.	5 m.	
g)	Th	e maximum <i>building</i>	<i>height</i> shall be 11.0	m.	
6.5.1.	.25	R1-25	2012-157	King City	
All pro	ovisi	ons of the R1 zone	shall apply, except th	nat:	
a)	Th	e minimum <i>lot front</i> a	age shall be 18.0 m.		
b)	Th	e minimum <i>lot area</i>	shall be 655.0 m ² .		
c)	Th	e minimum <i>front ya</i>	rd shall be 7.5 m.		
d)	Th	e minimum <i>rear yar</i>	d shall be 7.5 m.		
e)	Th	e minimum <i>interior</i> :	s <i>ide yard</i> shall be 2.0) m.	
f)	Th	e minimum <i>exterior</i>	<i>side yard</i> shall be 4.	5 m.	
g)	Th	e maximum <i>building</i>	<i>height</i> shall be 11.0	m.	
6.5.1.	.26	R1-26	2014-53	King City	
All pro	ovisi	ons of the R1 <i>zone</i>	shall apply, except th	nat:	
a)	Th	e minimum <i>lot front</i> a	age shall be 15.0 m.		
b)	Th	e minimum <i>lot area</i>	shall be 450.0 m ² .		
c)	Th	The minimum <i>front yard</i> shall be 7.5 m.			
d)	Th	The minimum <i>rear yard</i> shall be 10.0 m.			
e)	Th	The minimum <i>side yard</i> shall be 1.5 m.			
f)	Th	The maximum <i>lot coverage</i> shall be 40%.			
g)	By	• •		deemed a <i>front lot line</i> and for the purposes of this mitted closer to Keele Street than the <i>main</i>	
h)	Th	e minimum <i>perviou</i> s	s surface for the fron	<i>t yard</i> shall be 50%.	

No.		Exception (Schedule "A")	By-law Number(s)	Urban Area			
i)	the	A <i>parking space</i> within a <i>private garage</i> shall be not less than 2.79 m by 6.0 m measured from the interior walls and exclusive of any ingress/egress from the <i>dwelling</i> or other built intrusions.					
j)	Th	e maximum width o	f an attached private	e garage shall be 6.25 m.			
k)	<i>Private garages</i> with the front face facing the <i>street</i> shall not project beyond the front face of the main <i>first storey</i> front wall of the <i>dwelling</i> or the front face of the <i>first storey</i> front <i>porch</i> or entry feature whichever projects furthest towards the <i>front lot line</i> or <i>exterior lot line</i> which the <i>private garage</i> and front <i>porch</i> face. Notwithstanding, when a <i>private garage</i> projects beyond the front face of the main <i>first storey</i> front wall, but does not project beyond the front face of the <i>first storey</i> front <i>porch</i> or entry feature, the <i>private garage</i> shall not project more than 1.5 m from the front face of the main <i>first storey</i> front wall. For the purposes of this section, the main <i>first storey</i> front wall shall be measured by including any portion of the initial 50% width of the main <i>first storey</i> front wall which is located closest and immediately adjacent to the <i>private garage</i> .						
6.5.1.	27	R1-27	2014-53	King City			
All pro	ovisi	ons of the R1 zone	shall apply, except t	hat:			
a)	Lo		Plan of Subdivision	Notwithstanding this provision, the <i>lot</i> identified as 19T-13K01, shall derive its <i>lot frontage</i> from the <i>lot</i>			
b)	Th	e minimum <i>lot area</i>	shall be 550.0 m ² .				
c)	Nu	•	n of Subdivision 19⁻	otwithstanding this provision, the <i>lot</i> identified as Lot Γ-13K01, shall derive its <i>lot frontage</i> from the <i>lot line</i>			
d)	Th	e minimum <i>rear yar</i>	d shall be 10.0 m.				
e)	as		•	5 m. Notwithstanding this provision, the <i>lot</i> identified ion 19T-13K01, shall have a minimum <i>interior side</i>			
f)	Th	e minimum <i>exterior</i>	side yard shall be 4	.5 m.			
g)	Th	e maximum <i>lot cove</i>	erage shall be 40%.				
h)	By	A <i>lot line</i> opposite to Keele Street shall be deemed a <i>front lot line</i> and for the purposes of this By-law an <i>accessory structure</i> shall be permitted closer to Keele Street than the <i>main building</i> .					
i)	Th	e minimum <i>perviou</i> s	s surface for the from	nt yard or exterior side yard shall be 50%.			
j)	-			nall be not less than 2.79 m by 6.0 m measured from ess/egress from the <i>dwelling</i> or other built			

 the main <i>first storey</i> front wall of the <i>dwelling</i> or the front face of the <i>first storey</i> front <u>porch</u> or entry feature whichever projects furthest towards the <i>front lot line</i> or <i>exterior lot line</i> which the <i>private garage</i> and front <i>porch</i> face. Notwithstanding, when a <i>private garage</i> projects beyond the front face of the main <i>first storey</i> front wall, but does not project beyond the front face of the <i>first storey</i> front <i>porch</i> or entry feature, the <i>private garage</i> shall not project more than 1.5 m from the front face of the main <i>first storey</i> front wall shall be measured by including any portion of the initial 50% width of the main <i>first storey</i> front wall shall be measured by including any portion of the initial 50% width of the main <i>first storey</i> front wall which is located closest and immediately adjacent to the <i>private garage</i>. m) A minimum of 4.0 <i>parking spaces</i> per unit shall be required. No <i>parking space</i> shall be close than 1.2 m from any <i>side lot line</i> or <i>rear lot line</i>. n) A planting strip shall be used for no other purpose than a continuous unpierced row of cedar trees measuring at least 1.8 m high with a minimum planting area of 3.0 m wide and located within 6.0 m of the <i>rear lot line</i> and <i>side lot lines</i> which abut an existing residential <i>lot</i> at the time of the passing of this By-law. o) A parking bay within a private garage shall be constructed with dimensions not less than 2.7 m by 6.0 m measured from the interior walls, exclusive of any ingress/egress from the dwelling or other built intrusions. p) An open <i>porch</i>, roofed <i>porch</i> or portico not exceeding 1.5 m in <i>height</i> shall be permitted to project to a maximum 2.5 m into the <i>front yard, rear yard</i> or <i>exterior side yard</i>, including eave and cornices. 6.5.1.28 R1-28 2014-53 King City All provisions of the R1 <i>zone</i> shall apply, except that: a) The minimum <i>lot frontage</i> shall be 21.0 m. Notwithstanding this provision, the <i>lot</i> identified as	No.	Exception	By-law	Urban Area		
 k) The maximum width of an <i>attached private garage</i> shall be 6.25 m. <i>Private garages</i> with the front face facing the <i>street</i> shall not project beyond the front face of the main <i>first storey</i> front wall of the <i>dwelling</i> or the front face of the <i>first storey</i> front <i>porch</i> or entry feature whichever projects furthest towards the <i>front loc of</i> the <i>first storey</i> front <i>porch</i> or entry feature whichever projects furthest towards the <i>front loc</i> of the front face of the main <i>first storey</i> front wall, but does not project beyond the front face of the main <i>first storey</i> front or entry feature, the <i>private garage</i> shall not project more than 1.5 m from the front face of the main <i>first storey</i> front wall. For the purposes of this section, the main <i>first storey</i> front wall shall be measured by including any portion of the initial 50% width of the main <i>first storey</i> front wall which is located closest and immediately adjacent to the <i>private garage</i>. m) A minimum of 4.0 <i>parking spaces</i> per unit shall be required. No <i>parking space</i> shall be close than 1.2 m from any <i>side lot line</i> or <i>rear lot line</i>. n) A planting strip shall be used for no other purpose than a continuous unpierced row of cedar trees measuring at least 1.8 m high with a minimum planting area of 3.0 m wide and located within 6.0 m of the <i>rear lot line</i> and <i>side lot lines</i> which abut an existing residential <i>lot</i> at the time of the passing of this By-law. o) A parking bay within a private garage shall be constructed with dimensions not less than 2.7 m by 6.0 m measured from the interior walls, exclusive of any ingress/egress from the dwelling or other built intrusions. p) An open <i>porch</i>, roofed <i>porch</i> or portico not exceeding 1.5 m in <i>height</i> shall be permitted to project to a maximum 2.5 m into the <i>front yard, rear yard</i> or <i>exterior side yard</i>, including eave and cornices. 6.5.1.28 R1-28 2014-53 King City All provisions of the R1 zone shall apply, except that:<!--</td--><td></td><td></td><td>Number(s)</td><td></td>			Number(s)			
 the main first storey front wall of the <i>dwelling</i> or the front face of the first storey front <u>porch</u> or entry feature whichever projects furthest towards the <i>front to line</i> or <i>exterior lot line</i> which the <i>private garage</i> and front <i>porch</i> face. Notwithstanding, when a <i>private garage</i> projects beyond the front face of the main <i>first storey</i> front wall, but does not project beyond the front face of the main <i>first storey</i> front wall. For the purposes of this section, the main <i>first storey</i> front wall shall be measured by including any portion of the initial 50% width of the main <i>first storey</i> front wall which is located closest and immediately adjacent to the <i>private garage</i>. m) A minimum of 4.0 <i>parking spaces</i> per unit shall be required. No <i>parking space</i> shall be close than 1.2 m from any <i>side lot line</i> or <i>rear lot line</i>. n) A planting strip shall be used for no other purpose than a continuous unpierced row of cedar trees measuring at least 1.8 m high with a minimum planting area of 3.0 m wide and located within 6.0 m of the <i>rear lot line</i> and <i>side lot lines</i> which abut an existing residential <i>lot</i> at the time of the passing of this By-law. o) A parking bay within a private garage shall be constructed with dimensions not less than 2.7 m by 6.0 m measured from the interior walls, exclusive of any ingress/egress from the dwelling or other built intrusions. p) An open <i>porch</i>, roofed <i>porch</i> or portico not exceeding 1.5 m in <i>height</i> shall be permitted to project to a maximum 2.5 m into the <i>front yard</i>, <i>rear yard</i> or <i>exterior side yard</i>, including eave and cornices. 6.5.1.28 R1-28 2014-53 King City All provisions of the R1 <i>zone</i> shall apply, except that: a) The minimum <i>lot frontage</i> shall be 21.0 m. Notwithstanding this provision, the <i>lot</i> identified as Lot <i>line</i> adjacent to McClure Drive. b) The minimum <i>lot area</i> shall be 630.0 m². c) The minimum <i>lot area</i> shall be 630.0 m². c) The mi	k)		of an attached private	e garage shall be 6.25 m.		
 than 1.2 m from any <i>side lot line</i> or <i>rear lot line</i>. n) A planting strip shall be used for no other purpose than a continuous unpierced row of cedar trees measuring at least 1.8 m high with a minimum planting area of 3.0 m wide and located within 6.0 m of the <i>rear lot line</i> and <i>side lot lines</i> which abut an existing residential <i>lot</i> at the time of the passing of this By-law. o) A parking bay within a private garage shall be constructed with dimensions not less than 2.7 m by 6.0 m measured from the interior walls, exclusive of any ingress/egress from the dwelling or other built intrusions. p) An open <i>porch</i>, roofed <i>porch</i> or portico not exceeding 1.5 m in <i>height</i> shall be permitted to project to a maximum 2.5 m into the <i>front yard</i>, <i>rear yard</i> or <i>exterior side yard</i>, including eaver and cornices. 6.5.1.28 R1-28 2014-53 King City All provisions of the R1 <i>zone</i> shall apply, except that: a) The minimum <i>lot frontage</i> shall be 21.0 m. Notwithstanding this provision, the <i>lot</i> identified at Lot Number 10 on Draft Plan of Subdivision 19T-13K01, shall derive its <i>lot frontage</i> from the <i>lot line</i> adjacent to McClure Drive. b) The minimum <i>lot area</i> shall be 630.0 m². c) The minimum <i>front yard</i> shall be 7.5 m. Notwithstanding this provision, the <i>lot</i> identified as Lot Number 6 on Draft Plan of Subdivision 19T-13K01, shall have a minimum <i>front yard</i> of 6.0 m 	I)	<i>Private garages</i> with the front face facing the <i>street</i> shall not project beyond the front face of the main <i>first storey</i> front wall of the <i>dwelling</i> or the front face of the <i>first storey</i> front <u>porch</u> or entry feature whichever projects furthest towards the <i>front lot line</i> or <i>exterior lot line</i> which the <i>private garage</i> and front <i>porch</i> face. Notwithstanding, when a <i>private garage</i> projects beyond the front face of the main <i>first storey</i> front wall, but does not project beyond the front face of the <i>first storey</i> front <i>porch</i> or entry feature, the <i>private garage</i> shall not project more than 1.5 m from the front face of the main <i>first storey</i> front wall. For the purposes of this section, the main <i>first storey</i> front wall shall be measured by including any portion of the initial 50% width of the main <i>first storey</i> front wall which is located closest and immediately adjacent to the				
 trees measuring at least 1.8 m high with a minimum planting area of 3.0 m wide and located within 6.0 m of the <i>rear lot line</i> and <i>side lot lines</i> which abut an existing residential <i>lot</i> at the time of the passing of this By-law. A parking bay within a private garage shall be constructed with dimensions not less than 2.7 m by 6.0 m measured from the interior walls, exclusive of any ingress/egress from the dwelling or other built intrusions. An open <i>porch</i>, roofed <i>porch</i> or portico not exceeding 1.5 m in <i>height</i> shall be permitted to project to a maximum 2.5 m into the <i>front yard, rear yard</i> or <i>exterior side yard</i>, including eaver and cornices. 6.5.1.28 R1-28 2014-53 King City All provisions of the R1 <i>zone</i> shall apply, except that: The minimum <i>lot frontage</i> shall be 21.0 m. Notwithstanding this provision, the <i>lot</i> identified as Lot Number 10 on Draft Plan of Subdivision 19T-13K01, shall derive its <i>lot frontage</i> from the <i>lot line</i> adjacent to McClure Drive. The minimum <i>lot area</i> shall be 630.0 m². The minimum <i>lot area</i> shall be 7.5 m. Notwithstanding this provision, the <i>lot</i> identified as Lot Number 6 on Draft Plan of Subdivision 19T-13K01, shall have a minimum <i>front yard</i> of 6.0 m 	m)	•	• · ·			
 m by 6.0 m measured from the interior walls, exclusive of any ingress/egress from the dwelling or other built intrusions. p) An open <i>porch</i>, roofed <i>porch</i> or portico not exceeding 1.5 m in <i>height</i> shall be permitted to project to a maximum 2.5 m into the <i>front yard, rear yard</i> or <i>exterior side yard</i>, including eaver and cornices. 6.5.1.28 R1-28 2014-53 King City All provisions of the R1 <i>zone</i> shall apply, except that: a) The minimum <i>lot frontage</i> shall be 21.0 m. Notwithstanding this provision, the <i>lot</i> identified at Lot Number 10 on Draft Plan of Subdivision 19T-13K01, shall derive its <i>lot frontage</i> from the <i>lot line</i> adjacent to McClure Drive. b) The minimum <i>lot area</i> shall be 630.0 m². c) The minimum <i>front yard</i> shall be 7.5 m. Notwithstanding this provision, the <i>lot</i> identified as Lot Number 6 on Draft Plan of Subdivision 19T-13K01, shall have a minimum <i>front yard</i> of 6.0 m d) The minimum <i>rear yard</i> shall be 10.0 m. 	n)	trees measuring at lea within 6.0 m of the rea	ast 1.8 m high with a ar lot line and side lot	minimum planting area of 3.0 m wide and located		
 project to a maximum 2.5 m into the <i>front yard</i>, <i>rear yard</i> or <i>exterior side yard</i>, including eaverand cornices. 6.5.1.28 R1-28 2014-53 King City All provisions of the R1 <i>zone</i> shall apply, except that: a) The minimum <i>lot frontage</i> shall be 21.0 m. Notwithstanding this provision, the <i>lot</i> identified as Lot Number 10 on Draft Plan of Subdivision 19T-13K01, shall derive its <i>lot frontage</i> from the <i>lot line</i> adjacent to McClure Drive. b) The minimum <i>lot area</i> shall be 630.0 m². c) The minimum <i>front yard</i> shall be 7.5 m. Notwithstanding this provision, the <i>lot</i> identified as Lot Number 6 on Draft Plan of Subdivision 19T-13K01, shall have a minimum <i>front yard</i> of 6.0 m d) The minimum <i>rear yard</i> shall be 10.0 m. 	0)	m by 6.0 m measured	from the interior wal			
 All provisions of the R1 <i>zone</i> shall apply, except that: a) The minimum <i>lot frontage</i> shall be 21.0 m. Notwithstanding this provision, the <i>lot</i> identified as Lot Number 10 on Draft Plan of Subdivision 19T-13K01, shall derive its <i>lot frontage</i> from the <i>lot line</i> adjacent to McClure Drive. b) The minimum <i>lot area</i> shall be 630.0 m². c) The minimum <i>front yard</i> shall be 7.5 m. Notwithstanding this provision, the <i>lot</i> identified as Lot Number 6 on Draft Plan of Subdivision 19T-13K01, shall have a minimum <i>front yard</i> of 6.0 m d) The minimum <i>rear yard</i> shall be 10.0 m. 	p)	project to a maximum	• •			
 a) The minimum <i>lot frontage</i> shall be 21.0 m. Notwithstanding this provision, the <i>lot</i> identified as Lot Number 10 on Draft Plan of Subdivision 19T-13K01, shall derive its <i>lot frontage</i> from the <i>lot line</i> adjacent to McClure Drive. b) The minimum <i>lot area</i> shall be 630.0 m². c) The minimum <i>front yard</i> shall be 7.5 m. Notwithstanding this provision, the <i>lot</i> identified as Lot Number 6 on Draft Plan of Subdivision 19T-13K01, shall have a minimum <i>front yard</i> of 6.0 m d) The minimum <i>rear yard</i> shall be 10.0 m. 	6.5.1.2	28 R1-28	2014-53	King City		
 Lot Number 10 on Draft Plan of Subdivision 19T-13K01, shall derive its <i>lot frontage</i> from the <i>lot line</i> adjacent to McClure Drive. b) The minimum <i>lot area</i> shall be 630.0 m². c) The minimum <i>front yard</i> shall be 7.5 m. Notwithstanding this provision, the <i>lot</i> identified as Lot Number 6 on Draft Plan of Subdivision 19T-13K01, shall have a minimum <i>front yard</i> of 6.0 m d) The minimum <i>rear yard</i> shall be 10.0 m. 	All pro	visions of the R1 zone	shall apply, except the	hat:		
 c) The minimum <i>front yard</i> shall be 7.5 m. Notwithstanding this provision, the <i>lot</i> identified as Lo Number 6 on Draft Plan of Subdivision 19T-13K01, shall have a minimum <i>front yard</i> of 6.0 m d) The minimum <i>rear yard</i> shall be 10.0 m. 	a)	The minimum <i>lot frontage</i> shall be 21.0 m. Notwithstanding this provision, the <i>lot</i> identified as Lot Number 10 on Draft Plan of Subdivision 19T-13K01, shall derive its <i>lot frontage</i> from the <i>lot line</i> adjacent to McClure Drive.				
 Number 6 on Draft Plan of Subdivision 19T-13K01, shall have a minimum <i>front yard</i> of 6.0 m d) The minimum <i>rear yard</i> shall be 10.0 m. 	b)	The minimum <i>lot area</i> shall be 630.0 m^2 .				
	c)	The minimum <i>front yard</i> shall be 7.5 m. Notwithstanding this provision, the <i>lot</i> identified as Lot Number 6 on Draft Plan of Subdivision 19T-13K01, shall have a minimum <i>front yard</i> of 6.0 m.				
e) The minimum <i>interior side yard</i> shall be 2.1 m.	d)	The minimum rear ya	rd shall be 10.0 m.			
	e)	The minimum interior	<i>side yard</i> shall be 2.	1 m.		

No.	ExceptionBy-lawUrban Area(Schedule "A")Number(s)
f)	The maximum <i>lot coverage</i> shall be 40%.
g)	A <i>lot line</i> opposite to Keele Street shall be deemed a <i>front lot line</i> and for the purposes of this By-law an <i>accessory structure</i> shall be permitted closer to Keele Street than the <i>main building</i> .
h)	The minimum <i>pervious surface</i> for the <i>front yard</i> shall be 50%.
i)	A <i>parking space</i> within a <i>private garage</i> shall be not less than 2.79 m by 6.0 m measured from the interior walls and exclusive of any ingress/egress from the <i>dwelling</i> or other built intrusions.
j)	The maximum width of an <i>attached private garage</i> shall not exceed 9.0 m. Where a garage is permitted to exceed 6.25 m in width, one bay of the garage (that portion of the garage in excess of the initial 6.25 m width of the garage) shall be located at least 0.6 m further ahead or behind the other bays of the garage than the initial 6.25 m width of the garage.
k)	<i>Private garages</i> with the front face facing the <i>street</i> shall not project beyond the front face of the main <i>first storey</i> front wall of the <i>dwelling</i> or the front face of the <i>first storey</i> front <i>porch</i> or entry feature whichever projects furthest towards the <i>front lot line</i> or <i>exterior lot line</i> which the <i>private garage</i> and front <i>porch</i> face. Notwithstanding, when a <i>private garage</i> projects beyond the front face of the main <i>first storey</i> front wall, but does not project beyond the front face of the <i>first storey</i> front <i>porch</i> or entry feature, the <i>private garage</i> shall not project more than 1.5 m from the front face of the main <i>first storey</i> front wall. For the purposes of this section, the main <i>first storey</i> front wall shall be measured by including any portion of the initial 50% width of the main <i>first storey</i> front wall which is located closest and immediately adjacent to the <i>private garage</i> .
I)	A minimum of 4.0 <i>parking spaces</i> per unit shall be required. No <i>parking space</i> shall be closer than 1.2 m from any <i>side lot line</i> or <i>rear lot line</i> .
m)	A <i>planting strip</i> shall be used for no other purpose than a continuous unpierced row of cedar trees measuring at least 1.8 m high with a minimum planting area of 3.0 m wide and located within 6.0 m of the <i>rear lot line</i> and <i>side lot lines</i> which abut an existing residential <i>lot</i> at the time of the passing of this By-law.
n)	A parking bay within a <i>private garage</i> shall be constructed with dimensions not less than 2.79 m by 6.0 m measured from the interior walls, exclusive of any ingress/egress from the <i>dwelling</i> or other built intrusions.
0)	An open porch, roofed porch or portico not exceeding 1.5 m in <i>height</i> shall be permitted to project to a maximum 2.5 m into the <i>front yard</i> , <i>rear yard</i> or <i>exterior side yard</i> , including eaves and cornices.
p)	An <i>attached private garage</i> shall be permitted to project beyond the main front wall or entry feature of a <i>dwelling</i> provided that the front face of the <i>private garage</i> is perpendicular to the main front wall of the <i>dwelling</i> and the front face of the <i>private garage</i> faces an <i>interior side lot</i>

No.		Exception (Schedule "A")	By-law Number(s)	Urban Area	
	line line		width of any related o	riveway shall be 6.5 m measured along the street	
6.5.1.	29	R1-29	2014-76	King City	
All pro	ovisio	ons of the R1 zone	shall apply, except th	nat:	
a)	Th	e minimum <i>lot front</i>	age shall be 12.0 m.		
b)	Th	e minimum <i>lot area</i>	shall be 350.0 m ² .		
c)	Th	e minimum <i>front ya</i>	rd shall be 4.5 m.		
d)	Th	e minimum <i>rear yar</i>	d shall be 7.5 m.		
e)	Th	e minimum <i>side yar</i>	rd shall be 1.2 m.		
f)	Th	e minimum exterior	side yard shall be 4.	5 m.	
g)	Th	ere shall be no max	imum <i>lot coverage</i> .		
h)	Th	e minimum <i>perviou</i> s	s s <i>urface</i> for the <i>fron</i>	<i>t yard</i> or <i>exterior side yard</i> shall be 20%.	
i)	ga of a	rage shall be not les any ingress/egress	ss than 2.75 m by 7.2 from the <i>dwelling</i> or	provided per <i>unit</i> . A <i>parking space</i> within a <i>private</i> 2 m measured from the interior walls and exclusive other built intrusions. In the case of a two-car ot less than 2.75 m by 6.0 m.	
j)	Th	e maximum width o	f an attached private	<i>garage</i> shall be 6.0 m.	
k)	pro		• •	exceeding 1.5 m in <i>height</i> shall be permitted to vard, rear yard or exterior side yard, including eaves	
I)	the	e main first storey fro	ont wall of the <i>dwellii</i>	he <i>street</i> shall not project beyond the front face of <i>ng</i> or the front face of the <i>first storey</i> front <i>porch</i> or wards the <i>front lot line</i> .	
m)	Th	e maximum <i>buildin</i> g	<i>g height</i> shall be 11.0) m.	
6.5.1.	30	R1-30	2014-76	King City	
All pro	I provisions of the R1 zone shall apply, except that:				
a)	The minimum <i>lot frontage</i> shall be 18.0 m.				
b)	The minimum <i>lot area</i> shall be 510.0 m ² .				
c)	The minimum <i>front yard</i> shall be 6.0 m.				
d)	Th	e minimum <i>rear yar</i>	d shall be 7.5 m.		
e)	Th	e minimum <i>side yar</i>	<i>rd</i> shall be 1.5 m.		

No.		Exception (Schedule "A")	By-law Number(s)	Urban Area	
f)	Th	The minimum <i>exterior side yard</i> shall be 4.5 m.			
g)	Th	ere shall be no max	imum <i>lot coverage</i> .		
h)	Th	e minimum <i>perviou</i> s	s s <i>urface</i> for the <i>fron</i>	<i>t yard</i> or <i>exterior side yard</i> shall be 40%.	
i)	ga of a	rage shall be not les any ingress/egress	ss than 2.75 m by 7.2 from the <i>dwelling</i> or a	provided per <i>unit</i> . A <i>parking space</i> within a <i>private</i> 2 m measured from the interior walls and exclusive other built intrusions. In the case of a two-car bt less than 2.75 m by 6.0 m.	
j)	Th	e maximum width o	f an attached private	<i>garage</i> shall be 6.0 m.	
k)	pro			exceeding 1.5 m in <i>height</i> shall be permitted to <i>rard, rear yard</i> or <i>exterior side yard</i> , including eaves	
1)	the	e main first storey fro	ont wall of the dwellir	ne <i>street</i> shall not project beyond the front face of <i>ng</i> or the front face of the <i>first storey</i> front <i>porch</i> or wards the <i>front lot line</i> .	
m)	Th	e maximum <i>buildin</i> g	<i>g height</i> shall be 11.0	m.	
6.5.1.	31	R1-31	2014-81	King City	
All pro	ovisio	ons of the R1 zone	shall apply, except th	nat:	
a)	Th	e minimum lot front	age shall be 18.0 m.		
b)	Th	e minimum <i>lot area</i>	shall be 900.0 m ² .		
c)	Th	e minimum <i>front ya</i>	rd shall be 6.0 m.		
d)	Th	e minimum <i>rear yar</i>	d shall be 10.0 m.		
e)	Th	e minimum interior	side yard shall be 1.8	3 m.	
f)	Th	e minimum <i>exterior</i>	side yard shall be 4.	5 m.	
g)	The maximum <i>lot coverage</i> shall be 40%.				
h)	The maximum <i>building height</i> shall be 11.0 m.				

No.		Exception (Schedule "A")	By-law Number(s)	Urban Area	
All pro	ovisi	ons of the R1 zone	shall apply, except th	nat:	
a)	Th	e minimum <i>lot front</i>	age shall be 21.0 m.		
b)	Th	e minimum <i>lot area</i>	shall be 1,300.0 m ² .		
c)	Th	e minimum <i>front ya</i>	rd shall be 7.0 m.		
d)	Th	e minimum <i>rear yar</i>	d shall be 20.0 m.		
e)	Th	e minimum interior	side yard shall be 2. ²	1 m.	
f)	Th	e minimum <i>exterior</i>	side yard shall be 4.	5 m.	
g)	Th	e maximum <i>lot cove</i>	erage shall be 40%.		
h)	Th	e maximum <i>buildin</i> g	g <i>height</i> shall be 11.0) m.	
6.5.1.	.33	R1-33	2014-81	King City	
All pro	ovisi	ons of the R1 zone	shall apply, except th	nat:	
a)	Th	e minimum <i>lot front</i>	age shall be 24.0 m.		
b)	Th	e minimum <i>lot area</i>	shall be 1,100.0 m ² .		
c)	Th	e minimum <i>front ya</i>	rd shall be 8.0 m.		
d)	Th	e minimum <i>rear yar</i>	d shall be 10.0 m.		
e)	Th	e minimum interior	side yard shall be 2.4	4 m.	
f)	Th	e minimum <i>exterior</i>	side yard shall be 4.	5 m.	
g)	Th	e maximum <i>lot cove</i>	erage shall be 40%.		
h)	Th	e maximum <i>buildin</i> g	<i>g height</i> shall be 11.0) m.	
6.5.1.	.34	R1-34	N/A	King City	
All pro	rovisions of the R1 zone shall apply, except that:				
a)	The minimum lot frontage shall be 15.0 m.				
b)	The minimum <i>lot area</i> shall be 450.0 m^2 .				
c)	The minimum <i>front yard</i> shall be 6.0 m.				
d)	The minimum <i>rear yard</i> shall be 7.5 m.				
e)	The minimum rear yard for accessory buildings or structures shall be 1.2 m.				
f)	Th	e minimum interior	s <i>ide yard</i> shall be 1.9	9 m.	
g)	Th	e minimum <i>exterior</i>	side yard shall be 4.	5 m.	

No.		Exception (Schedule "A")	By-law Number(s)	Urban Area		
h)	The maximum <i>building height</i> shall be 11.0 m.					
6.5.1	.35	R1-35	N/A	King City		
All pr	ovisi	ons of the R1 zone	shall apply, except tl	hat:		
a)	Th	e minimum lot front	age shall be 70.0 m.			
b)	Th	e minimum <i>lot area</i>	shall be 3,500.0 m ² .			
c)	Th	e minimum <i>front ya</i>	rd shall be 6.0 m.			
d)	Th	e minimum <i>rear yar</i>	d shall be 18.0 m.			
e)	Th	e minimum <i>rear yar</i>	d for accessory build	<i>dings</i> or <i>structures</i> shall be 3.0 m.		
f)	Th	e minimum interior	s <i>ide yard</i> shall be 7.0	0 m.		
g)	Th	e minimum exterior	side yard shall be 7	.0 m.		
h)	Th	e maximum <i>buildin</i> g	<i>g height</i> shall be 11.0) m.		
i)		stormwater manage an of subdivision.	ment facility shall be	permitted in accordance with an approved draft		
j)	The maximum <i>driveway</i> width for <i>lots</i> with <i>lot frontage</i> less than 18.0 m shall be 6.25 m measured at the street curb, provided circular <i>driveways</i> shall have a maximum combined width of 9.0 m at the street curb. For <i>lots</i> with a <i>lot frontage</i> greater than 18.0 m, the maximum width of a <i>driveway</i> shall be 9.0 m measured at the street curb provided circular <i>driveways</i> shall have a maximum combined width of 12.0 m measured at the street curb. Where there is no street curb, the maximum <i>driveway</i> width shall be measured at appoint that is 4.25 m from the <i>street line</i> .					
k)	No private garage or carport shall be constructed with dimensions less than 3.0 m by 6.0 m measured from the interior walls. Notwithstanding this provision, the width of the private garage may be reduced on one side by 0.3 m into the rear 1.0 m of the garage, opposite the main front entrance to the garage.					
1)	wit sto wh ga be fao tha se	th the front face faci orey front wall of the nichever projects fur grage and front porce yond the front face ce of the <i>first storey</i> an 1.5 m from the fro ction, the main <i>first</i>	ng the <i>street</i> shall no <i>dwelling</i> or the front thest towards the fro h or entry feature fac of the main <i>first store</i> front <i>porch</i> or entry font face of the main <i>storey</i> front wall sha	is By-law, attached or detached private garages of project beyond the front face of the main first t face of the first storey front porch or entry feature, ont lot line or exterior lot line which the private ce. Notwithstanding when a private garage projects ey front wall but does not project beyond the front feature, the private garage shall not project more first storey front wall. For the purposes of this Il be measured by including any portion of the initial II which is located closest and immediately adjacent		

No.		Exception Schedule "A")	By-law Number(s)	Urban Area			
	to the	e private garage.					
m)		An attached private garage may project beyond the main front wall of a dwelling provided that the front face of the private garage is perpendicular to the main front wall of the dwelling.					
n)	No p	<i>rivate garage</i> sha	II be located closer t	han 6.0 m from any <i>street line</i> .			
0)	<i>lot fre</i> width face	ontage of less tha of an attached p of the private gar	in 18.0 m. Where the private garage shall r age in excess of the	e garage shall not exceed 6.25 m for any <i>lot</i> with a e <i>lot frontage</i> is 18.0 m or greater, the maximum not exceed 9.0 m provided that the portion of the initial 6.25 m in width shall be recessed at least 1.0 private garage width.			
p)	Not more than one <i>attached private garage</i> shall be permitted per <i>dwelling</i> , except for any <i>lot</i> with <i>a lot frontage</i> of 18.0 m or greater a maximum of two <i>attached private garages</i> shall be permitted provided that the total maximum width does not exceed 9.0 m. Where the <i>lot frontage</i> is 27.4 m or greater, the total garage width shall not exceed 12.0 m, provided the width of one garage does not exceed 9.0 m. If the width of any individual <i>attached private garage</i> exceeds 6.25 m, the portion of the garage in excess of 6.25 in width shall be recessed at least 1.0 m from the front face of the initial 6.25 m in width.						
q)	Whe	re the area of a <i>r</i> e		ard or <i>exterior side yard</i> shall be <i>pervious surface</i> . an 185.0 m ² , a minimum of 40% of that portion of e <i>pervious surface</i> .			
r)	The	following shall ap	ply to garden or stor	age sheds:			
	i)	permitted as a m, 8.0 m² for <i>l</i> a	n <i>accessory use</i> sha o <i>t frontages</i> betweer	ched building used as a garden or storage shed II be 6.0 m ² on <i>lots</i> with <i>lot frontages</i> less than 12.0 In 12.0 and 18.0 m, 13.0 m ² for <i>lot frontages</i> between If <i>lot frontages</i> greater than 24.0 m ² .			
	ii)	•••	•	be located in the <i>rear yard</i> with a minimum setback or <i>interior side lot line</i> .			
	iii)	The maximum	height of a garden of	or storage shed shall be 3.0 m.			
	iv)	Gutters, eaves <i>yard</i> .	and similar projection	ons shall be permitted within 0.3 m into a required			
s)		•	-	<i>ding</i> or <i>structure</i> shall be 4.5 m and the lowest part pove <i>established grade.</i>			
t)	Architectural or design elements used as part of hard landscaping and detached from any <i>building</i> that are greater than 2.4 m height shall be set back from a <i>lot line</i> at a minimum distance that is equal to the <i>height</i> of the <i>structure</i> .						
6.5.1.	. 36 F	R1-36	N/A	King City			

No.		Exception (Schedule "A")	By-law Number(s)	Urban Area		
All pro	ovisions of the R1 zone shall apply, except that:					
a)	Th	e minimum <i>lot front</i> a	age shall be 38.0 m.			
b)	Th	e minimum <i>lot area</i>	shall be 3,500.0 m ² .			
c)	Th	e minimum <i>front ya</i>	rd shall be 6.0 m.			
d)	Th	e minimum <i>rear yar</i>	<i>d</i> shall be 18.0 m.			
e)	Th	e minimum <i>rear yar</i>	d for accessory build	<i>lings</i> or <i>structures</i> shall be 3.0 m.		
f)	Th	e minimum <i>interior</i> :	side yard shall be 3.8	3 m.		
g)	Th	e minimum <i>exterior</i>	<i>side yard</i> shall be 4.	5 m.		
h)	Th	e maximum <i>building</i>	<i>height</i> shall be 11.0	m.		
6.5.1.	37	R1-37	N/A	King City		
All pro	ovisi	ons of the R1 zone	shall apply, except th	nat:		
a)	Th	e minimum <i>lot front</i> a	age shall be 21.0 m.			
b)	Th	e minimum <i>lot area</i>	shall be 2,000.0 m ² .			
c)	Th	e minimum <i>front ya</i>	rd shall be 6.0 m.			
d)	Th	e minimum <i>rear yar</i>	d shall be 7.5 m.			
e)	Th	e minimum <i>rear yar</i>	d for accessory build	<i>lings</i> or <i>structures</i> shall be 3.0 m.		
f)	Th	e minimum <i>interior</i> :	side yard shall be 2.0) m.		
g)	Th	e minimum <i>exterior</i>	<i>side yard</i> shall be 4.	5 m.		
h)	Th	e maximum <i>buildin</i> g	<i>height</i> shall be 11.0) m.		
6.5.1.	38	R1-38	N/A	King City		
All pro	ovisi	ons of the R1 zone	shall apply, except th	nat:		
a)	Th	e minimum <i>lot front</i> a	age shall be 21.0 m.			
b)	The minimum <i>lot area</i> shall be 2,000.0 m^2 .					
c)	The minimum front yard shall be 6.0 m.					
d)	Th	e minimum <i>rear yar</i>	d shall be 7.5 m.			
e)	The minimum rear yard for accessory buildings or structures shall be 1.2 m.					
f)	Th	e minimum <i>interior</i> :	side yard shall be 2.0) m.		
g)	Th	e minimum <i>exterior</i>	<i>side yard</i> shall be 4.	5 m.		

No.	Exception (Schedule "A")	By-law Number(s)	Urban Area				
h) Th		ng height shall be 11.0) m.				
6.5.1.39	R1-39	N/A	King City				
All provisi	ons of the R1 zone	shall apply, except th	nat:				
a) Th	e minimum <i>lot fron</i>	<i>tage</i> shall be 19.0 m.					
b) Th	e minimum <i>lot area</i>	a shall be 650.0 m^2 .					
c) Th	e minimum <i>front ya</i>	ard shall be 6.0 m.					
d) Th	e minimum <i>rear ya</i>	ard shall be 7.5 m.					
e) Th	e minimum <i>rear ya</i>	ard for accessory build	<i>lings</i> or <i>structures</i> shall be 1.2 m.				
f) Th	e minimum <i>interior</i>	side yard shall be 1.9	∂ m.				
g) Th	e minimum <i>exterio</i>	<i>r side yard</i> shall be 4.	5 m.				
h) Th	e maximum <i>buildir</i>	<i>ng height</i> shall be 11.0) m.				
6.5.2 I	R1A Zone Excepti	ons					
None at the	nis time						
6.5.3 I	R1B Zone Excepti	6.5.3 R1B Zone Exceptions					
6.5.3.1	R1B-1	1992-96	Schomberg				
		1992-96 ne shall apply, except	-				
All provisi	ons of the R1B zor		-				
All provisi a) Th	l ons of the R1B <i>zor</i> le minimum <i>lot fron</i>	l ne shall apply, except	-				
All provisi a) Th b) Th	l ons of the R1B <i>zor</i> le minimum <i>lot fron</i>	ne shall apply, except <i>tage</i> shall be 22.0 m. a shall be 815.0 m ² .	-				
All provisi a) Th b) Th	ons of the R1B <i>zor</i> ne minimum <i>lot fron</i> ne minimum <i>lot area</i>	ne shall apply, except <i>tage</i> shall be 22.0 m. a shall be 815.0 m ² .	-				
All provisi a) Th b) Th 6.5.4 I 6.5.4.1	ons of the R1B <i>zor</i> the minimum <i>lot fron</i> the minimum <i>lot area</i> R1C Zone Excepti R1C-1	ne shall apply, except n <i>tage</i> shall be 22.0 m. a shall be 815.0 m ² . ons	that: Schomberg				
All provisi a) Th b) Th 6.5.4 I 6.5.4.1 All provisi	ons of the R1B <i>zor</i> ne minimum <i>lot fron</i> ne minimum <i>lot area</i> R1C Zone Excepti R1C-1 ons of the R1C <i>zor</i>	ne shall apply, except ntage shall be 22.0 m. a shall be 815.0 m ² . ons 81-55 ne shall apply, except	that: Schomberg				
All provisi a) Th b) Th 6.5.4 I 6.5.4.1 All provisi	ons of the R1B <i>zor</i> ne minimum <i>lot fron</i> ne minimum <i>lot area</i> R1C Zone Excepti R1C-1 ons of the R1C <i>zor</i>	ne shall apply, except ntage shall be 22.0 m. a shall be 815.0 m ² . ons 81-55 ne shall apply, except	that: Schomberg that:				
All provisi a) Th b) Th 6.5.4 I 6.5.4.1 All provisi a) Th 6.5.4.2	ons of the R1B <i>zor</i> ie minimum <i>lot fron</i> ie minimum <i>lot area</i> R1C Zone Excepti R1C-1 ons of the R1C <i>zor</i> ie maximum <i>lot cov</i> R1C-2	ne shall apply, except na shall be 22.0 m. a shall be 815.0 m ² . ons 81-55 ne shall apply, except verage for accessory of	that: Schomberg that: uses, buildings and structures shall be 7.8%. Schomberg				
All provisi a) Th b) Th 6.5.4 I 6.5.4.1 All provisi a) Th 6.5.4.2 All provisi	ons of the R1B <i>zor</i> e minimum <i>lot from</i> e minimum <i>lot area</i> R1C Zone Excepti R1C-1 ons of the R1C <i>zor</i> e maximum <i>lot cov</i> R1C-2 ons of the R1C <i>zor</i>	ne shall apply, except ntage shall be 22.0 m. a shall be 815.0 m ² . ons 81-55 ne shall apply, except verage for accessory of 97-145	that: Schomberg that: uses, buildings and structures shall be 7.8%. Schomberg				
All provisi a) Th b) Th 6.5.4 I 6.5.4.1 All provisi a) Th 6.5.4.2 All provisi	ons of the R1B <i>zor</i> e minimum <i>lot from</i> e minimum <i>lot area</i> R1C Zone Excepti R1C-1 ons of the R1C <i>zor</i> e maximum <i>lot cov</i> R1C-2 ons of the R1C <i>zor</i>	ne shall apply, except na shall be 22.0 m. a shall be 815.0 m ² . ons 81-55 ne shall apply, except verage for accessory of 97-145 ne shall apply, except	that: Schomberg that: uses, buildings and structures shall be 7.8%. Schomberg				

No.		Exception (Schedule "A")	By-law Number(s)	Urban Area		
All pro	All provisions of the R1C zone shall apply, except that:					
a)	Th	e minimum <i>lot area</i>	a shall be 500.0 m ² .			
b)	Th	e minimum lot from	tage shall be 15.0 m.			
C)		•	rd setback for all <i>buil</i> nits of the regulatory	<i>ding</i> s, s <i>tructures</i> and uses shall be 3.0 m as flood line.		
6.5.4.	4	R1C-4	2010-13	Schomberg		
All pro	ovisi	ons of the R1C zor	he shall apply, except	that:		
a)	Th	e minimum lot area	a shall be 665.0 m².			
b)	Th	e minimum <i>lot fron</i>	<i>tage</i> shall be 22.0 m.			
6.5.5	I	R1D Zone Excepti	ons			
6.5.5.	1	R1D-1	98-161	Schomberg		
All pro	ovisi	ons of the R1D zor	e shall apply, except	that:		
a)	Th	e minimum <i>lot dep</i>	<i>th</i> shall be 40.3 m.			
b)	Th	e minimum <i>lot area</i>	a shall be 947.6 m ² .			
C)	Th	e minimum <i>lot fron</i>	<i>tage</i> shall be 21.1 m.			
6.5.5.	2	R1D-2	2000-181	Schomberg		
All pro	ovisi	ons of the R1D zor	e shall apply, except	that:		
a)	Th	e minimum <i>lot area</i>	and minimum lot fro	ontage shall be as existing.		
6.5.5.	3	R1D-3	2002-124	Schomberg		
All pro	ovisi	ons of the R1D zor	e shall apply, except	that:		
a)	Th	e minimum <i>lot area</i>	and minimum lot fro	ontage shall be as <i>existing</i> .		
6.5.5.	4	R1D-4	2007-71	Schomberg		
All pro	ovisi	ons of the R1D zor	e shall apply, except	that:		
a)	Th	e minimum <i>lot area</i>	a and minimum lot fro	ntage shall be as <i>existing</i> .		
6.5.5.	5	R1D-5	2012-160	King City		
All pro	ovisi	ons of the R1D zor	e shall apply, except	that:		
a)	Th	e minimum <i>lot fron</i>	<i>tage</i> shall be 20.18 m	۱.		
b)	Th	e minimum <i>lot area</i>	a shall be 811.0 m ² .			

No.		Exception (Schedule "A")	By-law Number(s)	Urban Area			
C)	Th	The minimum <i>front yard</i> shall be 3.6 m.					
d)		e minimum <i>interior</i> le lot line.	<i>r side yard</i> for the wes	t side lot line shall be 3.0 m and 1.8 for the east			
e)	Th	e maximum encroa	achment of a <i>porch</i> in	to the <i>front yard</i> shall be 0.69 m.			
f)	Th	e maximum <i>buildir</i>	ng height shall be 9.25	i m.			
6.5.5.	6	R1D-6	2012-160	King City			
All pro	ovisi	ons of the R1D zor	ne shall apply, except	that:			
a)	Th	e minimum lot from	<i>tage</i> shall be 20.18 m				
b)	Th	e minimum <i>lot area</i>	a shall be 811.0 m^2 .				
C)	Th	e minimum front ya	ard shall be 7.0 m.				
d)		e minimum <i>interior</i> le lot line.	<i>r side yard</i> for the wes	t <i>side lot line</i> shall be 3.6 m and 1.8 for the east			
e)	Th	e maximum encroa	achment of a <i>porch</i> in	to the <i>front yard</i> shall be 2.51 m.			
f)	Th	e maximum <i>buildir</i>	ng height shall be 9.25	5 m.			
	.5.6 R1E Zone Exceptions						
6.5.6	F	R1E Zone Excepti	ons				
		R1E Zone Excepti nis time	ons				
	at th	-					
None	at th F	nis time		King City			
None 6.5.7 6.5.7.	at th F	nis time R1F Zone Excepti R1F-1	ons	• •			
None 6.5.7 6.5.7.	at th F 1 ovisio	nis time R1F Zone Excepti R1F-1 ons of the R1F <i>zor</i>	ons 81-37	• •			
None 6.5.7 6.5.7. All pro	at th F 1 ovisio Th	nis time R1F Zone Excepti R1F-1 ons of the R1F <i>zor</i>	ons 81-37 ne shall apply, except	• •			
None 6.5.7 6.5.7 All pro a) 6.5.7.2	at th F Dvisio Th 2	nis time R1F Zone Excepti R1F-1 ons of the R1F <i>zor</i> e minimum <i>rear ya</i> R1F-2	ons 81-37 he shall apply, except ard shall be 23.0 m.	that: King City			
None 6.5.7 6.5.7 All pro a) 6.5.7.2	at th F Ovisio Th 2 Ovisio	nis time R1F Zone Excepti R1F-1 ons of the R1F <i>zor</i> e minimum <i>rear ya</i> R1F-2 ons of the R1F <i>zor</i>	ons 81-37 he shall apply, except ard shall be 23.0 m. 88-15	that: King City			
None 6.5.7 6.5.7. All pro a) 6.5.7. All pro All pro	at th F Dvisio Th 2 Dvisio Th	nis time R1F Zone Excepti R1F-1 ons of the R1F <i>zor</i> e minimum <i>rear ya</i> R1F-2 ons of the R1F <i>zor</i> e minimum <i>lot area</i>	ons 81-37 he shall apply, except ard shall be 23.0 m. 88-15 he shall apply, except	that: King City			
None 6.5.7 6.5.7. All pro a) 6.5.7. All pro	at th F Ovisio Th Ovisio Th Th	nis time R1F Zone Excepti R1F-1 ons of the R1F <i>zor</i> e minimum <i>rear ya</i> R1F-2 ons of the R1F <i>zor</i> e minimum <i>lot area</i> e minimum <i>lot fron</i>	ons 81-37 he shall apply, except ard shall be 23.0 m. 88-15 he shall apply, except a shall be 3,500.0 m ² .	that: King City			
None 6.5.7 6.5.7 All pro a) 6.5.7.2 All pro a) b) c) d)	at th F DVISIO Th 2 DVISIO Th Th Th Th	nis time R1F Zone Excepti R1F-1 ons of the R1F zor e minimum rear ya R1F-2 ons of the R1F zor e minimum <i>lot area</i> e minimum <i>lot from</i> e minimum <i>front ya</i> e minimum <i>rear ya</i>	ons 81-37 he shall apply, except ard shall be 23.0 m. 88-15 he shall apply, except a shall be 3,500.0 m ² . htage shall be 3,500.0 m. ard shall be 10.0 m. ard shall be 20.0 m.	that: King City			
None 6.5.7 6.5.7. All pro a) 6.5.7. All pro a) b) c) d) e)	at the second se	nis time R1F Zone Excepti R1F-1 ons of the R1F zor e minimum rear ya R1F-2 ons of the R1F zor e minimum lot area e minimum lot from e minimum front ya e minimum rear ya e minimum side ya	ons 81-37 the shall apply, except ard shall be 23.0 m. 88-15 the shall apply, except a shall be 3,500.0 m ² . thage shall be 40.0 m. ard shall be 10.0 m. ard shall be 20.0 m. ard shall be 5.0 m.	that: King City			
None 6.5.7 6.5.7 All pro a) 6.5.7.2 All pro a) b) c) d)	at the second se	nis time R1F Zone Excepti R1F-1 ons of the R1F zor e minimum rear ya R1F-2 ons of the R1F zor e minimum lot area e minimum lot from e minimum front ya e minimum rear ya e minimum side ya	ons 81-37 he shall apply, except ard shall be 23.0 m. 88-15 he shall apply, except a shall be 3,500.0 m ² . htage shall be 3,500.0 m. ard shall be 10.0 m. ard shall be 20.0 m.	that: King City			

No.		Exception (Schedule "A")	By-law Number(s)	Urban Area			
All pro	I provisions of the R1F <i>zone</i> shall apply, except that:						
a)	Th	e minimum <i>lot area</i>	shall be 3,000.0 m ² .				
b)	Th	e minimum lot fronta	age shall be 27.0 m.				
C)	Th	e minimum <i>front ya</i> l	rd shall be 10.0 m.				
d)		e minimum <i>rear yar</i>					
e)		e minimum <i>side yar</i>					
f)	Th	e maximum lot cove	erage shall be 15%.				
6.5.8	F	RE Zone Exception	IS				
6.5.8.	1	RE-1	86-13	King City			
All pro	ovisio	ons of the RE zone	shall apply, except th	nat:			
a)	Th	e minimum <i>lot fronta</i>	age shall be 41.0 m.				
6.5.9	F	R2 Zone Exception	S				
6.5.9.	1	R2-1	99-75, 2007-149	Schomberg			
All pro	ovisio	ons of the R2 <i>zone</i> :	shall apply, except th	nat:			
a)		e minimum <i>lot front</i> a 5 m.	age shall be 9.0 m. F	for a <i>corner lot</i> , the minimum <i>lot frontage</i> shall be			
b)	Th	e minimum <i>lot area</i>	shall be 270.0 m ² .				
c)		e minimum <i>front ya</i> vate garage shall be	· · · ·	ovided that the minimum front yard to an attached			
d)	Th	e minimum <i>rear yar</i>	d shall be 7.5 m.				
e)	The minimum <i>interior side yard</i> shall be 1.2 m. Where common walls are <i>attached</i> , the minimum interior side yard shall be 0.0 m.						
f)	Th	e minimum <i>exterior</i>	side yard shall be 3.	0 m.			
g)	Th	e maximum <i>lot cove</i>	erage shall be 40%.				
h)	Th	e maximum <i>building</i>	<i>g height</i> shall be 10.7	' m.			
i)	Th	e minimum width of	an attached private	<i>garage</i> shall be 3.25 m.			
j)	the		•	t more than 2.5 m from the main front wall of either main front walls projects furthest towards the <i>front</i>			

No.		Exception (Schedule "A")	By-law Number(s)	Urban Area
6.5.9.2	2	R2-2	2014-76	King City
a)		e minimum <i>lot front</i>		
b)		e minimum <i>lot area</i>	•	
c)		e minimum <i>front ya</i>		
d)		e minimum <i>rear yar</i>		
e)		e minimum <i>side yar</i> himum <i>side yard</i> sha		here the <i>lot line</i> is shared by the common wall, the
f)	The	e minimum <i>exterior</i>	side yard shall be 4.	5 m.
g)	The	ere shall be no max	imum <i>lot coverage</i> .	
h)	The	e minimum <i>perviou</i> s	s s <i>urface</i> for the <i>fron</i>	<i>t yard</i> shall be 30%.
i)	gar	age shall be not les	ss than 2.75 m by 7.2	provided per <i>unit</i> . A <i>parking space</i> within a <i>private</i> 2 m measured from the interior walls and exclusive other built intrusions.
j)	The	e maximum width o	f an attached private	<i>garage</i> shall be 3.5 m.
k)	pro	· ·		exceeding 1.5 m in <i>height</i> shall be permitted to vard, rear yard or exterior side yard, including eaves
I)	the	main first storey fro	ont wall of the dwellin	he <i>street</i> shall not project beyond the front face of <i>ng</i> or the front face of the <i>first storey</i> front <i>porch</i> or owards the <i>front lot line</i> .
m)	The	e maximum <i>buildin</i> g	<i>g height</i> shall be 11.0) m.
6.5.10	R	3 Zone Exception	S	
6.5.10	.1	R3-1	99-75, 2007-149	Schomberg
All pro	visio	ons of the R3 zone	shall apply, except th	nat:
a)	The 7.5		age shall be 6.0 m. F	For a <i>corner lot</i> , the minimum <i>lot frontage</i> shall be
b)	The	e minimum <i>lot area</i>	shall be 180.0 m ² .	
C)		e minimum <i>front ya</i> <i>/ate garage</i> shall be	· · · · ·	ovided that the minimum front yard to an attached
		e minimum <i>rear yar</i>		

e) The minimum *interior side yard* shall be 1.5 m. Where there is a common wall between *units*,

No.		Exception (Schedule "A")	By-law Number(s)	Urban Area
	the	minimum <i>side yar</i> d	shall be 0.0 m.	
f)	The	minimum exterior	side yard shall be 3.	0 m.
g)	The	maximum lot cove	erage shall be 45%.	
h)	The	maximum building	<i>height</i> shall be 10.7	' m.
i)	The	minimum width of	an attached private	<i>garage</i> shall be 3.25 m.
j)		first or second stor		ot more than 2.5 m from the main front wall of either main front walls projects furthest towards the <i>front</i>
6.5.10	.2	R3-2	2008-113	Schomberg
All pro	visio	ns of the R3 <i>zone</i>	shall apply, except th	nat:
a)	The	minimum lot front	age shall be 7.0 m.	
b)	The	minimum lot area	shall be 180.0 m ² .	
C)	mini	imum front yard to	an attached or detac	nd the maximum <i>front yard</i> shall be 13.0 m. The ched <i>private garage</i> which faces a public <i>street rd</i> in this case shall be 14.0 m.
d)	with stor whice gara bey face than sect 50%	the front face faci- ey front wall of the chever projects fur- age and front porch ond the front face of of the <i>first storey</i> of 1.5 m from the fro tion, the main <i>first</i>	ng the <i>street</i> shall no <i>dwelling</i> or the front thest towards the <i>fro</i> of or entry feature fac of the main <i>first store</i> front <i>porch</i> or entry f ont face of the main <i>storey</i> front wall shall	s By-law, attached or detached private garages of project beyond the front face of the main first face of the first storey front porch or entry feature, int lot line or exterior lot line which the private e. Notwithstanding when a private garage projects by front wall but does not project beyond the front feature, the private garage shall not project more first storey front wall. For the purposes of this I be measured by including any portion of the initial I which is located closest and immediately adjacent
e)	The	minimum pervious	s surface of the front	yard shall be 30%.
6.5.10	.3	R3-3	2012-59	King City
All pro	visio	ns of the R3 <i>zone</i>	shall apply, except th	nat:
a)	The	minimum lot front	age shall be 7.5 m.	
b)	The	minimum lot depti	h shall be 30.0 m.	
C)	The	minimum front ya	rd shall be 4.5 m.	
d)	The	minimum <i>rear yar</i>	d shall be 7.5 m.	

No.		Exception (Schedule "A")	By-law Number(s)	Urban Area		
e)	The minimum <i>interior side yard</i> shall be 3.0 m between end units, and 0.0 m between units in the same <i>building</i> .					
f)	The	e minimum <i>exterior</i>	side yard shall be 4.	5 m.		
g)	The	e maximum <i>buildin</i> e	<i>g height</i> shall be 11.0) m.		
6.5.10).4	R3-4	2008-46, 2009-63	King City		
All pro	ovisio	ons of the R3 zone	shall apply, except th	nat:		
a)	The	e minimum <i>lot front</i>	age shall be 7.0 m.			
b)	The	e minimum <i>lot dept</i>	<i>h</i> shall be 33.0 m.			
C)	The	e minimum <i>front ya</i>	rd shall be 4.5 m.			
d)	The	e minimum <i>rear yai</i>	d shall be 7.5 m.			
e)		e minimum <i>interior</i> same <i>building</i> .	<i>side yard</i> shall be 3.0) m between end units, and 0.0 m between units in		
f)	The	e minimum <i>exterior</i>	side yard shall be 4.	5 m.		
g)	The	e maximum <i>buildin</i> g	<i>g height</i> shall be 11.0) m.		
6.5.11	I R	4 Zone Exception	S			
6.5.11	I.1	R4-1	2011-05	King City		
All pro	ovisio	ons of the R4 zone	shall apply, except th	nat:		
a)		•	shall be one <i>dwellin</i> velling units exceed 1	<i>g unit</i> per 92.0 m ² of <i>lot area</i> , and in no case shall 37.		
b)		ninimum of 1,000.0 nmon amenity space	-	loor area, whichever is greater, shall be used for		
c)	The	e minimum <i>lot area</i>	shall be 12,470.0 m ²	2.		
d)	The	e maximum lot cove	erage shall be 35%.			
e)	The	e minimum <i>lot front</i>	<i>age</i> shall be 255.0 m	l.		
f)	The maximum <i>height</i> shall be 17.5 m for a corner feature; 17.0 m for a pitched roof; and 17.2 m for a mansard roof.					
g)	A m	ninimum of 50% of	the <i>lot area</i> shall be	used for landscaping.		
h)	und tota	lerground, in additi Il number of <i>parkin</i>	on to 28.0 <i>parking sp g spaces</i> be less tha	nall be 1.0 per <i>dwelling unit</i> , to be provided baces to be provided at grade. In no case shall the n 165. Tandem parking spaces shall not be number of <i>parking spaces</i> .		

No.		Exception (Schedule "A")	By-law Number(s)	Urban Area	
i)	The		rd on the northerly si	l de shall be 4.9 m.	
j)	The minimum easterly <i>yard</i> shall be 14.5 m.				
k)	The	e minimum south a	nd westerly interior s	<i>ide yards</i> shall be 3.0 m.	
I)	The	e minimum <i>floor ar</i> e	ea per <i>dwelling</i> shall	be 60.0 m ² .	
6.5.1	11.2	R4-2	91-53	Schomberg	
All p	rovisio	ons of the R4 zone	shall apply, except th	nat:	
a)	The	e minimum lot front	age shall be 100.0 m	1.	
b)	The	e minimum <i>lot area</i>	shall be 5,700.0 m ² .		
c)	The	e maximum lot cove	erage shall be 50%.		
d)	The	e minimum <i>front ya</i>	rd shall be 7.5 m.		
e)	The	e minimum <i>rear yar</i>	d shall be 7.5 m.		
f)	The	e minimum <i>side yaı</i>	d shall be 5.5 m.		
g)		-		maintained as landscaping.	
b)			<i>g height</i> shall be 11.0		
, i)		-		hall be 1.0 per two <i>dwelling units.</i>	
j)	Lar	ids in the abutting (DS and EP zones ma	ay be used to calculate the minimum <i>lot area</i> .	
k)	Pai	<i>king areas</i> shall be	permitted in the from	nt yard.	
I)		e joint ingress and asured at the <i>stree</i>	• •	Il be permitted at a maximum of 19.0 m in width,	
m)				s from Rosalena Drive shall not exceed two and asured at the <i>street line</i> .	
n)	Αp	<i>lanting strip</i> shall n	ot be required in rela	ation to the <i>parking areas</i> .	
o)	All	<i>buildings</i> shall be s	etback at least 9.0 m	n from the floodplain.	
6.5.1	11.3	R4-3	2001-156	Schomberg	
All p	rovisio	ons of the R4 zone	shall apply, except th	nat:	
a)	the	total number of du	elling units exceed 6	<i>g unit</i> per 200.0 m ² of <i>lot area</i> , and in no case shall 55. In addition, four <i>single detached dwellings y</i> -law shall be permitted.	
b)	An	ninimum of 102.0 m	² shall be used for c	ommon amenity space.	
C)	The	e minimum <i>lot area</i>	shall be 12,470.0 m	2.	

d) The maximum *lot coverage* shall be 21%.

No.	ExceptionBy-lawUrban Area(Schedule "A")Number(s)			
e)	The minimum <i>lot frontage</i> shall be 9.7 m.			
f)	The maximum <i>height</i> shall be 13.0 m.			
g)	A minimum of 60% of the lot area shall be used for landscaping.			
h)	The minimum number of <i>parking spaces</i> shall be in accordance with this By-law, and a minimum of 65 <i>parking spaces</i> are to be provided below <i>grade</i> .			
i)	The minimum southerly interior side yard shall be 28.0 m.			
j)	The minimum westerly <i>interior side yard</i> shall be 11.0 m.			
k)	The minimum easterly <i>interior side yard</i> shall be 23.0 m.			
6.5.1	1.4 R4-4 2011-67 Schomberg			
All pr	ovisions of the R4 <i>zone</i> shall apply, except that:			
a)	The maximum density shall be one <i>dwelling unit</i> per 127.0 m ² of <i>lot area</i> , and in no case shall the total number of <i>dwelling units</i> exceed 127.			
b)	The maximum <i>building height</i> shall be 6 <i>storeys</i> and 20.6 m. In no instance shall the elevation exceed 255.80 m above sea level. The maximum <i>height</i> for a <i>building</i> enclosing a <i>swimming pool</i> shall be 6.0 m.			
c)	The minimum <i>lot area</i> shall be 16,120.0 m ² .			
d)	The maximum <i>lot coverage</i> shall be 23%.			
e)	The minimum <i>lot frontage</i> shall be 30.0 m.			
f)	A minimum of 50% of the <i>lot area</i> shall be used for <i>landscaping</i> .			
g)	The minimum number of <i>parking spaces</i> shall be in accordance with this By-law, and a minimum of 65 <i>parking spaces</i> are to be provided below <i>grade</i> .			
h)	The minimum <i>front yard</i> shall be 50.0 m.			
i)	The minimum north <i>yard</i> shall be 8.0 m.			
j)	The minimum west <i>yard</i> shall be 25.0 m.			
k)	The minimum south and east <i>yards</i> shall be 10.0 m.			
I)	The parking garage shall be considered to be <i>attached</i> to the <i>main building</i> for the purposes of this By-law.			
m)	A minimum of 1.0 <i>parking spaces</i> per <i>dwelling unit</i> shall be provided, in addition to a minimum of 21.0 <i>parking spaces</i> for visitors. In no case shall the number of <i>parking spaces</i> be less than 148. Tandem <i>parking spaces</i> shall not contribute to the required number of <i>parking spaces</i> .			
n)	A <i>parking space</i> shall be no less than 3.0 m by 5.5 m.			

Part 7 | Commercial Zones

7.1 List of Commercial Zones

For convenience purposes, the Commercial *zones*, as defined in Table 5.1, are also shown in Table 7.1.

Table	7.1 –	Commercial	Zones
-------	-------	------------	-------

Zone		Zone Symbol
Commercial		
i)	Core Area – Schomberg	CAS
ii)	Core Area – King City	CAK
iii)	Commercial – General	C1
iv)	Commercial – Highway	C2
v)	Commercial – Shopping Centre	C3

7.2 Permitted Uses

No person shall *use* any *lot*, *building* or *structure* for any purpose except for one or more of the *uses* as permitted in accordance with Table 7.2. *Uses* permitted in the Commercial *zones* are denoted by the symbol "•" in the column applicable to that *zone* and corresponding with the row for a permitted *use* in Table 7.2.

Table 7.2 – Uses Permitted in the Commercial	Zones
--	-------

Use		CAS	CAK	C1	C2	C3
Apartment dwelling			•			
Apartment dwelling units	(2)	• (1)	•			
Automobile repair garage	(3)			•	•	
Automobile sales and service establishment	(3)				•	
Automobile service station	(3) (4)			•	•	
Automobile washing establishment	(3) (4)				•	
Bake shop		•	•	•	•	•
Child care centre		•	•	•		

Use	CAS	CAK	C1	C2	C3
Clinic	•	•	•	•	•
Club		•	•		
Commercial school		•	•		•
Conservation uses	•	•	•	•	•
Convenience retail store (3)	•	•	•	•	•
Custom workshop (3)	•	•	•	•	
Day spa	•	•	•		•
Dry cleaning distribution depot	•	•	•	•	•
Dry cleaning establishment (3)	•	•	•	•	•
Farm implement dealer (3)			•	•	
Farmer's market	•	•	•	•	•
Financial establishment	•	•	•	•	•
Fitness centre	•	•	•		•
Garden and nursery sales and supply establishment				•	
Heavy service shop (3)				•	
Hotel	•	•	•	•	
Institutional uses	•	•			
Light service shop (3)	•	•	•		•
Long-term care home	•	•			
Mixed-use building (2) (3)	•	•			
Motel				•	
Office	•	•	•		•
Parking lot, public or parking garage, public(3)	•	•			
Personal service shop	•	•	•		•
Pet grooming establishment	•	•	•		•
Place of assembly	•	•	•		
Place of entertainment	•	•	•	•	•
Printing establishment	•	•	•	•	•
Restaurant	•	•	•	•	•
Retail store (3)	•	•	•		•

Use		CAS	CAK	C1	C2	C3
Retail warehouse	(3)					•
Retirement home		•	•	٠		
Shopping centre	(3)					•
Single detached dwelling	(4)		•			
Storage depot	(3)				•	
Street townhouses			•			
Studio		•	•	•	•	•
Supermarket	(3)					•
Take-out restaurant		•	•	٠	•	•
Taxi dispatch office				٠	•	•
Taxi station					•	
Tourist information centre		•	•		•	
Undertaking establishment		•	•	٠	•	
Veterinary clinic		•	•	٠	•	•
Specified Accessory Uses						
Accessory dwelling unit	(2) (5)			٠	•	
Bed and breakfast	(5) (6)	•	•			
Drive-through	(5)			٠	•	•
Home occupation	(5)	•	•			
Open product display	(5)	•	•	٠	•	•
Patio	(5)	•	•	٠	•	•
Private home day care	(5) (6)	•	•			
Seasonal commercial use	(5)	•	•	٠	•	•
Trail		•	•	٠	•	•

Special Provisions:

- (1) Apartment dwelling units in the Core Area Schomberg (CAS) *zone* shall only be permitted above the *first storey* of a *building* as part of a *mixeduse building*.
- (2) This *use* is subject to *amenity area* requirements under section 3.3.

- (3) This use or activities associated with this use may be subject to restrictions under the provisions of section 3.41 – Wellhead Protection Areas, where included on Schedule "B".
- (4) Only legally *existing single detached dwellings* are permitted in the CAK zone.
- (5) This permitted *use* is subject to special provisions under Part 3.
- (6) This *use* is only permitted in a Core Area *zone* (CAS or CAK) in association with a legally *existing single detached dwelling*.

7.3 Lot and Building Requirements

No *person* shall within any Commercial *zone* use any *lot*, or *erect*, *alter* or *use* any *building* or *structure* except in accordance with Table 7.3a (Core Area Zones) and Table 7.3b (Other Commercial Zones).

Requirement	CAS (Schomberg)	CAK (King City)
Minimum Lot Area	350.0 m ²	700.0 m ²
Minimum Lot Frontage	12.0 m	15.0 m
Minimum Front Yard	0.0 m	2.0 m
Maximum Front Yard	2.5 m	4.5 m
Minimum Rear Yard	7.5 m	7.5 m
Minimum Exterior Side Yard	4.5 m	4.5 m
Minimum Interior Side Yard on one side	4.5 m	4.5 m
Minimum Interior Side Yard on the other side	1.0 m	1.0 m
Maximum Lot Coverage	70%	50%
Minimum required <i>step back</i> for all <i>storeys</i> above the second <i>storey</i>	1.0 m	1.0 m
Minimum number of <i>storeys</i> for the <i>main building</i> (s)	2	2
Minimum <i>Height</i>	7.0 m	7.0 m
Maximum <i>Height</i>	11.0 m	11.0 m
Maximum Floor Space Index (excluding accessory buildings and structures)	1.0 for all <i>commercial uses</i> on the <i>lot;</i> No requirement for all other <i>uses</i>	0.5
Other minimum density requirements	No requirement	For stand-alone residential uses with no commercial uses, a maximum density of 20 dwelling units per hectare shall apply

Requirement	C1	C2	C3
Minimum Lot Area	700.0 m ²	1,400.0 m ²	2,250.0 m ²
Minimum Lot Frontage	18.0 m	30.0 m	60.0 m
Minimum Front Yard	6.0 m	7.5 m	7.5 m
Maximum Front Yard	N/A	N/A	N/A
Minimum Rear Yard	7.5 m	7.5 m	15.0 m
Minimum Exterior Side Yard	4.5 m	7.5 m	4.5 m
Minimum Interior Side Yard	3.0 m	6.0 m	7.5 m
Maximum Lot Coverage	50%	30%	35%
Minimum Height	N/A	N/A	N/A
Maximum Height	11.0 m	11.0 m	11.0 m

Table 7.3b – Lot and Building Requirements for the Other Commercial Zones

7.4 Commercial Zone Provisions

7.4.1 Lot Area Exception (C2 Zone)

Notwithstanding any other provision of this By-law, where an *accessory dwelling unit* is established in the same *building* as one or more other permitted *uses* in the C2 *zone*, the minimum *lot area* shall be 1,900.0 m².

7.4.2 Yard Exception Buffering (C3 Zone)

In addition to the provisions for *planting strips* under section 3.26, where a C3 *zone* abuts a public *street*, or a Residential or Open Space (OS) *zone*, then there shall be a minimum 15.0 m *yard* on the side that so abuts, *used* for no other purpose than *landscaping*.

7.5 Commercial Zone Exceptions

Notwithstanding any other provision of this By-law, the following special provisions shall apply to lands referenced in this table and delineated on Schedule "A". Unless otherwise stated in the table, all other provisions of this By-law shall apply, including the provisions of the parent *zone*.

No.		Exception (Schedule "A")	By-law Number(s)	Urban Area
7.5.1	С	AS Zone Exception	ons	
7.5.1.1		CAS-1	2002-137	Schomberg
a)	Two	o <i>dwelling unit</i> s sha	all be permitted in the	e upper storey of the existing <i>building</i> .
b)		ces within the gara	•	e second <i>dwelling unit</i> . However, three <i>parking existing building</i> shall be reserved for re <i>sidential</i>
7.5.1.2	2	CAS-2	2005-44	Schomberg
a)	-		h a <i>restaurant</i> not ex rdance with the appr	ceeding 54.0 m ² shall be permitted in the west side oved site plan.
b)	The	e total <i>gross floor</i> a	rea for <i>restaurant</i> s sl	nall not exceed 330.0 m ² .
C)		e minimum required the date of passing	• •	d and side yards shall be the legally existing yards
d)		0 1		ith this By-law, except that a deficiency of 20 gal non-complying situation.
e)	The	e minimum number	of parking spaces fo	or any <i>restaurant</i> use shall be 8.
f)	The	e minimum <i>plantin</i> g	strips as required by	y this By-law shall be 1.0 m.
g)	Аp	arking space shall	be a minimum of 2.7	m by 5.5 m.
7.5.2	С	AK Zone Exception	ons	
7.5.2.1		CAK-1	85-132	King City
a)	Ead	h <i>parking space</i> sł	nall be a minimum 2.	7 m in width.
b)	The	e minimum number	of parking spaces fo	or a <i>restaurant</i> shall be 23.
7.5.2.2	2	CAK-2	87-112	King City
a)	Red	quired parking area	s shall be permitted	to be located within an OS Zone within 90.0 m.
b)	The minimum <i>front yard</i> shall be 4.1 m.			
c)	The	e minimum <i>rear yar</i>	d shall be 6.9 m.	
7.5.2.3	6	CAK-3 (H)	2016-88	King City
a)	Per	mitted uses shall ir	nclude the uses perm	nitted in the CAK Zone.
b)	Ара	artment dwelling un	its, child care centre	s, hotels, institutional uses, long-term care homes,

No.		Exception (Schedule "A")	By-law Number(s)	Urban Area
	retii		mixed use buildings	shall be subject to a Holding (H) symbol which
	sha	II be removed in ac	cordance with the p	rovisions of this By-law. All other permitted uses
	sha	Il not be subject to	the holding provision	n shown on Schedule "A".
C)	The	minimum lot area	shall be 1.0 ha.	
d)	The	The minimum <i>lot frontage</i> shall be 110.0 m.		
e)	The	maximum lot cove	erage shall be 70%.	
f)	-	lanting strip with a it lot line and extern		5 m shall be required abutting the full length of the
g)	-	lanting strip with a r yard.	minimum width of 3.	0 m shall be required abutting the full length of the
h)	Driv	<i>eway</i> s and walkwa	ays shall be permitte	d to cross any <i>planting strips</i> :
i)	alte sym	r or use any buildir	ngs or structures for	specific use, no person shall use any land, erect, such purposes until such time as the (H) Holding is By-law passed pursuant to Section 36 of the
j)	Council for the <i>Municipality</i> may amend this By-law to remove the (H) Holding symbol from all or parts of the lands to which are zoned with a (H) Holding symbol, to permit the development of the lands in accordance with the provisions of this By-law, at such time that the following provisions, as applicable to the relevant lands/uses, have been fulfilled:			th a (H) Holding symbol, to permit the development ons of this By-law, at such time that the following
	i)		il of the <i>Municipality</i> ose uses that require	has assigned water and sanitary servicing allocation;
	ii)	Agreement res between the ov	pecting the developr vner(s) and encumb	ne <i>Municipality</i> as a Site Plan Development nent of the use of the lands has been executed rance(s), if any, of the these lands and the ent is registered on the title of the lands;
	iii)	A Phase 2 Env the <i>Municipalit</i> y		essment has been conducted, to the satisfaction of
	 iv) A Remedial Action Plan has been completed. The <i>Municipality</i> shall be satisfied that any site remediation requirements and/or mitigation and/or monitoring measures, and clauses requiring the owner(s) to obtain a filed Record of Site Condition have been incorporated into the Site Plan Development Agreement referred to in (ii) above, as required by and to the satisfaction of the <i>Municipality</i>. 			
7.5.2.	4	CAK-4	2012-15	King City
a)	The	minimum front ya	rd shall be 2.5 m fror	n King Road.
b)	The	minimum side yar	d shall be 3.4 m from	n Banner Lane.
c)	A loading space shall not be required.			
d)		•	-	ss than 15.6 m ² , measuring 2.7 m by 5.8 m

No.		xception Schedule "A")	By-law Number(s)	Urban Area	
	exclu	sive of any aisles	s or ingress and egre	ess lanes.	
e)	Plant	ing strips require	d by this By-law shal	l have a minimum width of:	
	i)	2.5 m measure	d from the south lot	line;	
	ii)	1.5 m measure	ed from the west <i>lot l</i>	line;	
	iii)	the south lot lin	A <i>planting strip</i> shall include a 2.13 m high acoustic fence abutting the entire length of the south <i>lot line</i> and a 1.85 m high privacy fence abutting the west <i>lot line</i> for a distance of 29.6 m measured from the southwest corner of the <i>lot</i> .		
7.5.2.	5 (CAK-5	2013-45	King City	
a)	The r	ninimum <i>front ya</i>	rd shall be 3.8 m.		
b)	A loa	ding space shall	not be required.		
C)		ninimum number s <i>floor area</i> .	of parking spaces fo	or all uses shall be 1 space for every 53.0 m ² of	
d)	-	nting strip require easured from the		the south <i>lot line</i> shall have a minimum width of 1.8	
7.5.2.	6	CAK-6	2015-43	King City	
a)	Perm	itted uses shall ir	nclude:		
	i)	Business or pro	ofessional offices;		
	ii)	Financial estab	blishments;		
	iii)	Retail stores;			
	iv)	Medical or den	tal <i>clinics</i> ;		
	V)	A <i>dwelling</i> in a	ccordance with the p	rovisions of this By-law;	
	vi)	A home occup	ation;		
	vii)	A bed and brea	akfast,		
	viii)	•	hops ("H-Holding");		
	ix)	Personal service	-		
	x)		grapher <i>studios</i> and g	galleries;	
	xi)	Custom works	-		
	xii)	Commercial sc			
	xiii)	Printing establi			
	xiv)	Banks ("H-Hold	0,	oldin c").	
	xv)		nd institutions ("H-He		
	xvi)		·	s <i>taurant</i> s ("H-Holding");	
	xvii)		es ("H-Holding"); and		
	xviii)	Private nursing	homes ("H-Holding").	

No.		ception chedule "A")	By-law Number(s)	Urban Area		
b)				l t less than 14.248 m ² , measuring 2.6 m by 5.48 m		
5)	-		s or ingress and egre			
c)		•	• •	ng the western <i>lot line</i> shall have a minimum width		
- /	-	of 1.5 m measured from the western lot line.				
d)		The minimum <i>yards</i> , <i>lot area</i> and <i>lot frontage</i> shall be as they existed on the date of the passing of this By-law.				
e)	A plan	ting strip require	ed by this By-law sha	all have a minimum width of:		
	i)	3.0 m measure	d from the southern	lot line;		
	ii)	1.5 m measure	d from the western	lot line;		
f)	land, ∉ "H" – I	erect, alter or us Holding symbol i	e any <i>buildings</i> or <i>si</i> is removed by an an	to a specific <i>use</i> above, no <i>person</i> shall <i>use</i> any <i>tructures</i> for such purposes until such time as the nendment to this By-law passed pursuant to Section cordance with the following:		
	i) <i>Council</i> for the <i>Municipality</i> may amend this By-law to remove the Holding – "H" symbol to permit the uses subject to a Holding as indicated in clause a) above at such time as the <i>Municipality</i> has confirmed that satisfactory arrangements have been made with respect to the sanitary servicing of the use and on-site parking, and Site Plan Control Approval under Section 41 of the <u>Planning Act</u> has been obtained, together with a related Site Plan Development Agreement.					
				of the Planning Act has been obtained, together		
7.5.3	C1 2		Site Plan Developme	of the Planning Act has been obtained, together		
7.5.3 7.5.3		with a related S	Site Plan Developme	of the Planning Act has been obtained, together		
	.1 C Notwit	with a related S Cone Exception 1-1 hstanding the p	Site Plan Developme I s 2013-41	of the <u>Planning Act</u> has been obtained, together ent Agreement.		
7.5.3	.1 C	with a related \$ Cone Exception 1-1 hstanding the provident ted: banks and fina	Site Plan Developme s 2013-41 rovisions of this By-I ncial services establ	of the <u>Planning Act</u> has been obtained, together ent Agreement. King City		
7.5.3	.1 C Notwit permit	with a related \$ Cone Exception 1-1 hstanding the provident ted: banks and fina	Site Plan Developme s 2013-41 rovisions of this By-I ncial services establ	of the <u>Planning Act</u> has been obtained, together ent Agreement. King City aw, one or more of the following <i>uses</i> shall be lishments, but shall not include a bank with a <i>drive</i>		
7.5.3	.1 C Notwit permit i)	with a related S Cone Exception 1-1 hstanding the pl ted: banks and fina <i>through</i> or a fin banquet hall; business and p	Site Plan Developme 2013-41 rovisions of this By-l ncial services estable ancial services estable professional <i>offices</i> ,	of the <u>Planning Act</u> has been obtained, together ent Agreement. King City aw, one or more of the following <i>uses</i> shall be lishments, but shall not include a bank with a <i>drive</i>		
7.5.3	.1 C Notwit permit i) ii)	with a related S Cone Exception 1-1 hstanding the pate ted: banks and fina <i>through</i> or a fir banquet hall; business and p second or later car rental, but s	Site Plan Developme 2013-41 rovisions of this By-l ncial services establ ancial services establ professional <i>offices</i> , phase of the lands	of the <u>Planning Act</u> has been obtained, together ent Agreement. King City aw, one or more of the following <i>uses</i> shall be lishments, but shall not include a bank with a <i>drive</i> ablishment with a <i>drive through</i> ; but shall be permitted only upon development of the		
7.5.3	.1 C Notwit permit i) ii) iii)	with a related \$ Cone Exception 1-1 hstanding the particular banks and fina <i>through</i> or a fir banquet hall; business and p second or later car rental, but s facilities, or oth	Site Plan Developme 2013-41 rovisions of this By-l ncial services estable nancial services estable professional <i>offices</i> , phase of the lands shall not include auto	of the <u>Planning Act</u> has been obtained, together ent Agreement. King City aw, one or more of the following uses shall be lishments, but shall not include a bank with a drive ablishment with a drive through; but shall be permitted only upon development of the zoned C3-4 and abutting the subject lands; omobile sales establishments, vehicle repair		
7.5.3	.1 C Notwit permit i) ii) iii) iv)	with a related \$ Cone Exception 1-1 hstanding the particular banks and fina <i>through</i> or a fir banquet hall; business and p second or later car rental, but s facilities, or oth	Site Plan Developme 2013-41 rovisions of this By-l ncial services estable ancial services estable professional <i>offices</i> , phase of the lands shall not include autor shall not include autor school / day nursery	of the <u>Planning Act</u> has been obtained, together ent Agreement. King City aw, one or more of the following uses shall be lishments, but shall not include a bank with a drive ablishment with a drive through; but shall be permitted only upon development of the zoned C3-4 and abutting the subject lands; omobile sales establishments, vehicle repair		
7.5.3	.1 C Notwit permit i) ii) iii) iv) v)	with a related S Cone Exception 1-1 hstanding the part ted: banks and fina <i>through</i> or a fin banquet hall; business and p second or later car rental, but s facilities, or oth children's pre-s	Site Plan Developments 2013-41 rovisions of this By-l ncial services estable ancial services estable professional <i>offices</i> , phase of the lands shall not include autor shall not include autor school / day nursery hing centre;	of the <u>Planning Act</u> has been obtained, together ent Agreement. King City aw, one or more of the following uses shall be lishments, but shall not include a bank with a drive ablishment with a drive through; but shall be permitted only upon development of the zoned C3-4 and abutting the subject lands; omobile sales establishments, vehicle repair		
7.5.3	.1 C Notwit permit i) ii) iii) iv) v) v) vi)	with a related S Cone Exception 1-1 hstanding the part ted: banks and fina <i>through</i> or a fir banquet hall; business and part second or later car rental, but sa facilities, or oth children's pre-sa children's learn	Site Plan Developme 2013-41 rovisions of this By-l ncial services estable ancial services estable professional <i>offices</i> , phase of the lands shall not include autor shall not include autor school / day nursery hing centre; hools;	of the <u>Planning Act</u> has been obtained, together ent Agreement. King City aw, one or more of the following uses shall be lishments, but shall not include a bank with a drive ablishment with a drive through; but shall be permitted only upon development of the zoned C3-4 and abutting the subject lands; omobile sales establishments, vehicle repair		
7.5.3	.1 C Notwit permit i) ii) iii) iv) v) v) vi) vi)	with a related S Cone Exception 1-1 hstanding the part ted: banks and fina <i>through</i> or a fin banquet hall; business and part second or later car rental, but sa facilities, or othe children's pre-sa children's learn <i>commercial sci</i>	Site Plan Developme 2013-41 rovisions of this By-l ncial services estable ancial services estable professional <i>offices</i> , phase of the lands shall not include autor shall not include autor school / day nursery hools; hools; hoops;	of the <u>Planning Act</u> has been obtained, together ent Agreement. King City aw, one or more of the following uses shall be lishments, but shall not include a bank with a drive ablishment with a drive through; but shall be permitted only upon development of the zoned C3-4 and abutting the subject lands; omobile sales establishments, vehicle repair		

No.		xception By-law Urban Area Schedule "A") Number(s)					
	xi)	equipment rental within a wholly enclosed building;					
	xii)	fitness or health centre;					
	xiii)	medical or dental <i>clinics</i> ;					
	xiv)	office for medical practitioner or drugless practitioner,					
	xv)	pet grooming, pet day care, and pet boarding establishments;					
	xvi)	<i>place of entertainment</i> (bowling alley, indoor mini-putt golf, cinemas, theatre, and other similar uses);					
	xvii)	private <i>clubs</i> ;					
	xviii)	printing establishments ;					
	xix)	<i>restaurants</i> and <i>take out restaurants</i> , but shall not include a <i>restaurant</i> with <i>drive through</i> ;					
	xx)	light service shops, but shall not include a retail store;					
	xxi)	personal service shops;					
	xxii)	studios;					
	xxiii)	undertaking establishments; and					
	xxiv)	veterinary clinic.					
b)	The fo	bllowing provisions shall apply:					
	i)	Minimum <i>lot area</i> : 0.5 ha					
	ii)	Minimum <i>lot frontage</i> : 140.0 m					
	iii)	Minimum <i>front yard</i> : 3.0 m					
	iv)	Minimum <i>rear yard</i> : 7.5 m					
	V)	Minimum s <i>ide yard</i> on one side: 3.0 m					
	vi)	Minimum side yard on the other side: 1.5 m					
	vii)	Maximum <i>lot coverage</i> : 50%					
	viii)	Maximum <i>height</i> : 15.0 m					
	ix)	For the purposes of this by-law, the <i>front lot line</i> shall be the southerly <i>lot line</i> (along Tatton Court), the rear <i>lot line</i> shall be the northerly <i>lot line</i> , and all other <i>lot lines</i> shall be <i>side lot lines</i> .					
c)		e an off-street <i>loading space</i> is required by this By-law, the following regulations cting minimum <i>yard</i> size shall apply to the <i>yard</i> in which the <i>loading space</i> is <i>located</i> :					
	i)	Front yard: 3.0 m					
	ii)	Rear yard: 4.5 m					
	iii)	Side yard: 4.5 m					
d)	-	<i>king space</i> means an area of not less than 15.5 m ² , measuring 2.7 m by 5.75 m sive of any aisles or ingress and egress lanes, useable for the temporary parking or					

storage of motor vehicles, and may include a private garage. A minimum parking aisle width

No.		ception By-law chedule "A") Number	Urban Area (s)			
		m is required. The minim nall be 0.5 m.	um setback between a parking area and the north property			
e)		The minimum number of <i>parking spaces</i> shall be 4.5 spaces per 100.0 m ² of gross leasable area, including accessible <i>parking spaces</i> .				
f)	The r	The minimum width of a required <i>planting strip</i> shall be 0.5 m.				
g)		hstanding any other provi shown as a suffix to the z	sions of this By-law, where a Holding Symbol denoted as a one symbols:			
	i)	purpose except the use v such time as the Holding	land, <i>erect</i> , <i>alter</i> or <i>use</i> any <i>building</i> or <i>structure</i> for any other which existed on the date that this By-law was passed, until Symbol is removed by an amendment to this By-law passed f the <u>Planning Act</u> , as amended:			
	ii)	from all or parts of the la	<i>lity</i> may amend this By-law to remove the Holding Symbol nds, in whole or in stages, to permit the <i>development</i> of the the provisions of this By-law at such time as the following , have been fulfilled:			
		granted by the <i>M</i>	al in accordance with Section 41 of the <u>Planning Act</u> , has been <i>unicipality</i> and that a Site Plan Development Agreement has etween the owner(s) of the lands and the <i>Municipality</i> , and any nd that such agreement has been registered on title.			
		Municipality and r	nd Architectural Design Guidelines have been approved by the related architectural control program requirements have been e Site Plan Development Agreement referred to above.			
		Shopping Centre GLA of 8,400.0 m within Phase 2 or (C4) zone until a Plan area is expe allocation of resid with Official Plan home improveme use shall not be in providing the min	bess leasable area of development within the Commercial (C3) zone shall be 14,225.0 m ² , with a maximum first phase ² . The 'H' holding symbol shall not be lifted from any area later of development within the Commercial Shopping Centre population of 8,700 persons within the King City Community cted through development approvals and the associated ential servicing capacity by the <i>Municipality</i> in accordance Amendment No. 72, with the exception that the area of a nt store and/or fitness centre or other similarly sized single included in the calculation of the first phase GLA maximum finum GLA of each home improvement store and/or fitness milar sized use exceeds 2,300.0 sq.m. GLA.			
		uses are in accor	of <i>development</i> with respect to the related GLA and specific dance with the phasing provisions of this By-law, Official Plan 72, and the Site Plan Development Agreement.			
	iii)		<i>lity</i> may amend this By-law to remove the Holding Symbol in of the lands and/or <i>zone</i> to which it applies subject to the			

No.		Exceptio (Schedul		By-law Number(s)	Urban Area
		follow	ing:		
		1.	The crite	eria above as applica	able to the relevant <i>zone</i> have been fulfilled.
				• •	include a schedule which identifies the lands upon being removed and/or shall remain in place;
		3.		eria above shall cont shall remain in place	tinue to apply to the lands upon which the Holding e.
7.5.3.	2	C1-2		2015-102	King City
a)		e or more ding symb		•	permitted, except for those uses for which the "H"
	i)	Banks	or other	financial establishm	ents ("Holding");
	ii)	Busine	ess or pro	ofessional offices;	
	iii)	Comn	nercial sc	hools;	
	iv)	Custo	m worksl	nops;	
	V)	A dwe	e <i>lling</i> in a	ccordance with the p	rovisions of Section 3.1;
	vi)	Institu	tional use	es;	
	vii)	Light	service sl	hops;	
	viii)	Medic	al or den	tal <i>clinics</i> ;	
	ix)	Perso	nal servio	ce shops;	
	X)	Privat	e <i>clubs</i> a	<i>clubs</i> and institutions;	
	xi)	Printir	ng establi	shments;	
	xii)	Resta	<i>urant</i> s, e	cluding take-out res	staurants ("Holding");
	xiii)	Studio	os; and		
	xiv)	Under	rtaking es	tablishments.	
b)	The	minimum	n <i>lot area</i>	shall be 1246.0 m ² .	
C)	The	minimum	n front ya	rd shall be 3.59 m.	
d)	The	minimum	n side yar	d shall be 1.04 m on	one side.
e)				have a minimum are s and egress lanes.	a of 13.75 m ² , measuring 2.5 m by 5.5 m exclusive
f)	A to	tal of 13.0) grassed	l <i>parking spaces</i> sha	II be permitted.
g)	A <i>planting strip</i> shall have a minimum width of 2.0 m measured from the western <i>lot line</i> and 1.0 m measured from the southern <i>lot line</i> .				
h)	to a <i>buil</i> e rem	specific <i>u</i> dings or s	use identi structures an amend	fied in a) above, no for such purposes u	s By-law, where a "H" – Holding symbol is attached person shall use any land, erect, alter or use any ntil such time as the "H" – Holding symbol is passed pursuant to Section 36 of the <u>Planning Act</u> ,

No.	Exception (Schedule "A")	By-law Number(s)	Urban Area
i)	Council for the <i>Municipality</i> may amend this By-law to remove the Holding – "H" symbol to permit the <i>uses</i> above at such time as the <i>Municipality</i> has confirmed that satisfactory arrangements have been made with respect to the sanitary servicing of the use and on-site parking, and Site Plan Control Approval under Section 41 of the <u>Planning Act</u> has been obtained, together with a related Site Plan Development Agreement.		
7.5.4	C2 Zone Exceptions		
7.5.4.1	1 C2-1	85-90	King City
a)	The permitted uses s dwelling unit.	hall be restricted to a	n automobile service station, a restaurant and a
b)	The minimum rear ya	ard shall be 9.1 m.	
C)	The minimum side ya	ard shall be 0.4 m.	
7.5.5	C3 Zone Exceptio	ns	
7.5.5.1	1 C3-1	90-89	Schomberg
a)	Notwithstanding the p shall be 0.15 m.	provisions of this By-la	aw, the minimum <i>side yard</i> on the south side only
7.5.5.2	2 C3-2	91-9	Schomberg
a)	••		nce, or a road allowance, or a public <i>street</i> shall be only used as a <i>planting strip</i> .
b)	Any joint ingress and along the street line.	egress driveway ram	p shall be a maximum of 13.0 m in width, measured
C)	A building supply cer	ntre shall be a permitte	ed <i>use</i> .
d)	An <i>open storage</i> compound shall be permitted as an <i>accessory use</i> to an existing on-site building supply centre, provided that the size of the open storage compound shall be limited to 1.5 times the <i>ground floor area</i> of the building supply centre, to a maximum of 1,980.0 m ² , and for the purposes of this calculation, only a <i>building</i> or <i>structure</i> for the storage of building materials shall be considered part of the building supply centre and that such open storage compound shall be fenced.		
e)	•	<i>uilding</i> or <i>structure</i> fo provisions of this By-I	r the storage of building materials shall be in aw.
f)	The maximum <i>lot co</i> rshall be 6%.	<i>erage</i> for an accesso	bry building or structure to the building supply centre
g)	The <i>height</i> of any rec berm and hedgerow,	•	gerow of evergreens or shrubs, or combination of
h)	A planting strip shall	not be required in any	y rear yard.
i)	That any unshielded	rear yard or exterior s	side yard of an open storage compound shall be

No.		Exception (Schedule "A")	By-law Number(s)	Urban Area	
j)	adequately screened. Notwithstanding any other provision of this By- law, where a Holding Symbol denoted by an "H" is shown as a suffix to the zone symbol for the Commercial Shopping Centre (C3) zone, no <i>person</i> shall <i>use</i> such lands, <i>buildings</i> or <i>structures</i> except for such purposes existing as of the date of the passing of this By-law, and furthermore, no <i>person</i> shall <i>use</i> any land, <i>erect</i> , <i>alter</i> or <i>use</i> any <i>buildings</i> or <i>structures</i> for any other purpose until such time as the Holding Symbol is removed by an amendment to this By-law passed pursuant to Section 35 of the				
k)	 <u>Planning Act</u>, as amended. Council for the <i>Municipality</i> may amend this By-law to remove the Holding Symbol from these lands, or part thereof, to permit the development of these lands, or part thereof, in accordance with the provisions of clause (a) above, at such time as: 				
	i)	lands has beer	n executed between	ent respecting the development of and use of these the owner(s) and encumbrance(s), if any, of these it such Agreement is registered on the title of these	
	ii)	connections an between the ov	d appurtenances th vner (s) and encum	ision and installation of a sanitary sewer, service ereto, to the subject lands has been executed prance(s), if any, of these lands and the ment is registered on the title of these lands; and	
	iii)		-	e <i>Municipality</i> respecting the provision and vice connections and appurtenances thereto to the	
7.5.5.3	3	C3-3 (H)	2013-14	Schomberg	
a)	i)	animal hospital			
	ii) iii)		financial establishm ofessional offices;	ients;	
	iv)	commercial sci			
	V)	dry cleaning di	stribution depot and	dry cleaning establishment ("H" – Holding)	
	vi)	institutional use			
	vii)		tal <i>clinics</i> ("H" – Hol		
	viii) pet grooming establishment (for the purposes of this by-law, a pet grooming establishment shall mean a service commercial establishment in which a perso furnishes grooming services to canines or felines such as cleaning, shampooir cutting, styling, tooth, skin or hair treatments, brushing, combing and ancillary and grinding and other similar activities, together with uses ancillary thereto su administration office and accessory retail sales but does not include a kennel, <i>veterinary clinic</i> or include any overnight accommodations or boarding);			e commercial establishment in which a person(s) nines or felines such as cleaning, shampooing, hair reatments, brushing, combing and ancillary clipping vities, together with uses ancillary thereto such as an y retail sales but does not include a kennel,	

No.	ExceptionBy-lawUrban Area(Schedule "A")Number(s)				
	ix) printing establishments;				
	x) private <i>clubs</i> ;				
	xi) private schools;				
	xii) restaurants, take out restaurants and restaurants including drive-throughs to a maximum of 50% of building gross floor area and that an outdoor patio shall only be permitted as an accessory use to a restaurant and shall not exceed 50% of the gross floor area devoted to patron use of the restaurant;				
	xiii) retail stores;				
	xiv) light service shops; and				
	xv) personal service shops.				
b)	A minimum front yard measured from Highway 27 of 6.0 m shall be required.				
C)	A minimum rear yard measured from Rose Cottage Lane of 6.0 m shall be required.				
d)	A minimum side yard measured from Dr. Kay Drive of 6.0 m shall be required.				
e)	A minimum side yard measured from the north property line of 6.0 m shall be required.				
f)	A <i>yard</i> exception buffering of 6.0 m measured from Highway 27, 6.0 m measured from Dr. Kay Drive, 6.0 m measured from Rose Cottage Lane and 2.5 m measured from the north <i>lot line</i> shall be required.				
g)	The loading space requirement shall be 0 (zero) spaces.				
h)	A <i>parking space</i> shall mean an area not less than 15.12 m ² , measuring 2.75 m by 5.5 m exclusive of any aisles or ingress and egress lanes.				
i)	A parking space requirement of 4.6 spaces per 100.0 m ² of total gross floor area.				
j)	A planting strip with a minimum width of 2.5 m shall be required from the north lot line.				
k)	A <i>planting strip</i> required by this By-law shall include a wood privacy fence set at a <i>height</i> of 1.85 m.				
l)	Notwithstanding any other provisions of this By-law, a Holding Symbol denoted as an "H" to the zone symbol shall require that no <i>person use</i> any land, <i>erect</i> , <i>alter</i> or <i>use</i> any <i>building</i> or <i>structures</i> for any other purpose until such time as the Holding Symbol (H) is removed by an amendment to this By-law passed pursuant to Section 36 of the <u>Planning Act</u> .				
m)	Council for the <i>Municipality</i> may amend this By-law to remove the Holding Symbol (H) to permit the development of these lands in accordance with the provisions of the by-law at such time as a Site Plan Development Agreement relating to the development of subject lands has been executed between the <i>Municipality</i> and the owner(s) of the lands, and any encumbrance(s), and that such Agreement has been registered on the title of the land.				
n)	Notwithstanding any other provisions of this By-law, where a "H" – Holding symbol is attached to a specific use identified above, no <i>person</i> shall <i>use</i> any land, e <i>r</i> ect, <i>alter</i> or <i>use</i> any <i>buildings</i> or <i>structures</i> for such purposes until such time as the "H" – Holding symbol is removed by an amendment to this By-law passed pursuant to Section 36 of the <u>Planning Act</u> , as amended. Council for the <i>Municipality</i> may amend this By-law to remove the Holding – "H"				

Part 7 | Commercial Zones

No.		xception Schedule "A")	By-law Number(s)	Urban Area				
	comp	•	Assessment and Ris	uch time as the <i>Municipality</i> has confirmed the sk Management Plan in accordance with the <u>Ontario</u>				
7.5.5.	4 (23-4	2013-41	King City				
a)	permi	Notwithstanding the provisions of the C3 zone, one or more of the following <i>uses</i> shall be permitted, which shall be inclusive of a shopping centre with one or more of the following:						
	i)	restaurant as a	in accessory use, b	is bar, with or without a <i>convenience retail store</i> and but shall be limited to one only, and shall not include sobody, or other similar vehicle repair facilities;				
	ii)		•	at, but shall be limited to one only, and shall not all or autobody, or other similar vehicle repair				
	iii)	bakery;						
	iv)	commercial <i>clu</i>	ıb;					
	V)	convenience re	etail store;					
	vi)	banks and financial establishments with or without drive throughs;						
	vii)	business and p accordance wi		but shall be permitted only in Phase 2 or later in				
	viii)	butcher;						
	ix)	commercial schools;						
	x)	financial services (insurance broker, real estate, stock broker);						
	xi)	fitness or health centre;						
	xii)	grocery store / <i>supermarket</i> , but shall be limited to one only and a maximum gross leasable area (GLA) of 4,950.0 m ² ;						
	xiii)	home improvement store;						
	xiv)	store selling liquor and/or wine and/or beer;						
	xv)	medical or dental <i>clinics</i> ;						
	xvi)	office for medi	cal practitioners or o	drugless practitioners;				
	xvii)	pet grooming,	<i>pet day care</i> , and p	et boarding establishments;				
	xviii)	<i>place of entert</i> other similar us		ley, indoor mini-putt golf, cinemas, theatre, and				
	xix)	private <i>clubs</i> ;						
	xx)	private schools	s;					
	xxi)	printing establi	shments;					
	xxii)	<i>restaurants, ta</i> outdoor <i>patio</i> a		and drive through restaurants, which may include				

No.		ception By-law Urban Area		
		chedule "A") Number(s)		
	xxiii)	<i>retail stores</i> with a minimum gross leasable area of 185.0 sq.m., but shall not include automobile/vehicle sales establishments;		
	xxiv)	a maximum of 12 retail stores with a gross leasable area of less than 185.0 sq.m.		
	<i>(</i> (())	(maximum of 6 in Phase 1), in accordance with this By-law		
	xxv)	seasonal outdoor garden centre as an accessory use to a grocery store/supermarket;		
	xxvi)	light service shops;		
	xxvii)	personal service shops, including a dry cleaning distribution depots; and		
	xxviii)	veterinary clinic.		
b)		thstanding the provisions of this By-law, no person shall use any lot or erect, alter or use uilding or structure except in accordance with the following provisions:		
	i)	Minimum <i>lot area</i> : 5.0 ha		
	ii)	Minimum <i>lot frontage</i> : 170.0 m		
	iii)	Minimum front yard: 3.0 m		
	iv)	minimum <i>rear yard</i> : 4.5 m		
	V)	Minimum <i>side yard</i> : 3.0 m		
	vi)	Maximum gross leasable area: 14,225.0 m ² (to be constructed in two or more phases in accordance with this By-law)		
	vii)	Maximum <i>height</i> : 15.0 m		
C)	For the purposes of this by-law, the <i>front lot line</i> shall be the southerly <i>lot line</i> (along King Road), the rear lot line shall be the northerly <i>lot line</i> (along Tatton Court), and all other <i>lot lines</i> shall be <i>side lot lines</i> .			
d)	The maximum gross leasable area (GLA) of the first phase of development within the Commercial Shopping Centre (C3) <i>zone</i> shall be 8,400.0 m ² until a population of 8,700 persons within the King City Community Plan area is expected through development approvals and the associated allocation of residential servicing capacity by the <i>Municipality</i> in accordance with Official Plan Amendment No. 72, with the exception that the area of a home improvement store and/or fitness centre or other similarly sized single use shall not be included in the calculation of the first phase GLA maximum provided that the minimum GLA of each home improvement store and/or fitness centre or other similar sized use exceeds 2,300.0 m ² GLA.			
e)	The 'H' holding symbol shall not be lifted from any area within Phase 2 or later of development (GLA in excess of 8,400.0 m ²) within the Commercial Shopping Centre (C3) <i>zone</i> until a population of 8,700 persons within the King City Community Plan area is expected through development approvals and the associated allocation of residential servicing capacity by the <i>Municipality</i> in accordance with Official Plan Amendment No. 72.			
f)		sonal outdoor garden centre accessory to a grocery store/ <i>supermarket</i> will not be ed in the calculation of any GLA limitations.		
g)	A max	kimum of 6 <i>retail store</i> units with a GLA less than 185.0 m ² shall be permitted in the first		

No.		xception By-law Urban Area Schedule "A") Number(s)				
	•	e as identified in this By-law, and an additional 6 <i>retail store</i> units with GLA less than 0 m ² shall be permitted in Phase 2 or later as identified in this By-law.				
h)	shall For th	An automobile gas bar, <i>automobile service station</i> , and/or <i>automobile washing establishment</i> shall be located a minimum of 150.0 m from the intersection of King Road and Dufferin Street. For the purposes of this section, the <i>lot lines</i> along King Road and Dufferin Street may be extended to their hypothetical point of intersection.				
i)	of bui stree	nimum of 50% of the street frontages of King Road and Dufferin Street will be comprised Iding façade with no parking or driveway areas located between the <i>building</i> and the <i>t</i> , or in accordance with a Site Plan Development Agreement that has been executed and ed into with the <i>Municipality</i> .				
j)		single use units exceeding 2,300.0 m ² GLA excepted in this By-law will be permitted in e 1 providing parking and access requirements are met, without amendment to this By-				
k)	requi	ithstanding any other provisions of this By-law, where an off-street <i>loading space</i> is red by this By-law, the following regulations respecting minimum <i>yard</i> size shall apply to <i>ard</i> in which the space is located:				
	i)	Front yard: 3.0 m				
	ii)	<i>Rear yard</i> : 4.5 m				
	iii)	Side yard: 3.0 m				
I)	Notwithstanding any <i>yard</i> requirements in this by-law, where a Commercial Shopping Centre (C3) zone abuts a public <i>street</i> , or a Residential or Open Space <i>zone</i> , then there shall be a minimum 3.0 m <i>yard</i> on the side that so abuts, used for no other purpose than <i>landscaping</i> .					
m)	A <i>parking space</i> means an area of not less than 15.5 m ² , measuring 2.7 m by 5.75 m exclusive of any aisles or ingress and egress lanes, useable for the temporary parking or storage of motor vehicles, and may include a <i>private garage</i> . A minimum <i>parking aisle</i> width of 6.5 m is required.					
n)		ithstanding the provisions of this By-law, the minimum number of <i>parking spaces</i> shall be <i>arking spaces</i> per 100.0 m ² of GLA, including accessible spaces.				
o)	The r	ninimum width of a <i>planting strip</i> shall be 0.5 m.				
p)		ithstanding any other provisions of this By-law, where a Holding Symbol denoted as a shown as a suffix to the Zone symbols:				
	i)	No person shall <i>use</i> any land, <i>erect</i> , <i>alter</i> or <i>use</i> any <i>building</i> or <i>structure</i> for any other purpose except the following listed below, until such time as the Holding Symbol is removed by an amendment to this By-law passed pursuant to Section 36 of the <u>Planning Act</u> , as amended:				
	ii)	the use which existed on the date that this By-law was passed.				
	iii)	Council for the <i>Municipality</i> may amend this By-law to remove the Holding Symbol from all or parts of the lands, in whole or in stages, to permit the development of the lands in accordance with the provisions of this By-law at such time as the following				

No.	Exception (Schedule		By-law Number(s)	Urban Area
	provisi	ons, as a	applicable, have bee	n fulfilled:
	1.	granted been ex	by the <i>Municipality</i> a ecuted between the	lance with Section 41 of the <u>Planning Act</u> , has been and that a Site Plan Development Agreement has owner(s) of the lands and the <i>Municipality</i> , and any uch agreement has been registered on title.
	2.	Municip	ality and related arch	tural Design Guidelines have been approved by the nitectural control program requirements have been Development Agreement referred to above.
	3.	Comme first pha any area Shoppin is expect resident Plan Am improve not be in minimur	rcial Shopping Centr se GLA of 8,400.0 m a within Phase 2 or land of Centre (C3) zone sted through develop ial servicing capacity nendment No. 72, wi ment store and/or fit ncluded in the calcul	The area (GLA) of development within the re (C3) zone shall be 14,225.0 m ² , with a maximum n ² . The 'H' holding symbol shall not be lifted from ater of development within the Commercial until a population of 8,700 persons within King City ment approvals and the associated allocation of y by the <i>Municipality</i> in accordance with Official th the exception that the area of a home ness centre or other similarly sized single use shall ation of the first phase GLA maximum providing the e improvement store and/or <i>fitness centre</i> or other 300.0 m ² GLA.
	4.	uses are	e in accordance with	oment with respect to the related GLA and specific the phasing provisions of this By-law, Official Plan Site Plan Development Agreement referred to
iv)		ages fror		nend this By-law to remove the Holding Symbol in ds and/or <i>zone</i> to which it applies subject to the
	1.	The crite	eria above as applica	able to the relevant <i>zone</i> have been fulfilled;
	2.		•••	nclude a schedule which identifies the lands upon being removed and/or shall remain in place;
	3.		eria above shall cont shall remain in place	inue to apply to the lands upon which the Holding e.

Part 8 | Employment Zones

8.1 List of Employment Zones

For convenience purposes, the Employment *zones*, as defined in Table 5.1, are also shown in Table 8.1.

Table 8.1 – Employment Zones

Zone	Zone Symbol
Employment Zones	
i) Employment – Restricted	E1
ii) Employment – General	E2

8.2 Permitted Uses

No person shall *use* any *lot*, *building* or *structure* for any purpose except for one or more of the *uses* as permitted in accordance with Table 8.2. *Uses* permitted in the Employment *zones* are denoted by the symbol "•" in the column applicable to that *zone* and corresponding with the row for a permitted *use* in Table 8.2.

Table 8.2 – Uses Permitted in the Employment Zones

Use		E1	E2
Automobile body repair garage	(2) (3)		•
Automobile repair garage	(2) (3)	•	•
Bakery	(3)		•
Building supply and equipment depot	(2) (3)		•
Club		•	
Custom workshop	(2) (3)	•	•
Dry cleaning establishment	(2) (3)	•	
Farm implement dealer	(2)		•
Heavy industrial use	(2) (3)		•
Heavy service shop	(2) (3)	•	•
Light industrial use	(2) (3)	•	•
Light service shop	(2) (3)	•	•

Use		E1	E2
Manufacturing establishment, heavy	(2) (3)		•
Manufacturing establishment, light	(2) (3)	•	•
Office		•	•
Place of assembly		•	•
Storage depot	(2)	•	•
Taxi dispatch office		•	•
Taxi station			•
Truck or bus terminal	(2)		•
Warehouse	(2)	•	•
Conservation uses		•	•
Trail		•	•
Specified Accessory Uses			
Ancillary retail	(1)	•	•
Open storage	(1)		•

Special Provisions:

- (1) This *use* is subject to special provisions under Part 3.
- (2) This use or activities associated with this use may be subject to restrictions under the provisions of section 3.41 – Wellhead Protection Areas, where included on Schedule "B".

8.3 Lot and Building Requirements

No *person* shall within any Employment *zone* use any *lot*, or *erect*, *alter* or *use* any *building* or *structure* except in accordance with Table 8.3.

Requirement	E1	E2	
Minimum Lot Area	1,400.0 m ²	1,400.0 m ²	
Minimum Lot Frontage	30.0 m	30.0 m	
Minimum Front Yard	6.0 m	6.0 m	
Minimum Rear Yard	11.0 m	11.0 m	
Minimum Interior Side Yard	6.0 m	6.0 m	
Minimum Exterior Side Yard	6.0 m	6.0 m	
Maximum Lot Coverage	50%	50%	
Maximum Height	11.0 m	11.0 m	

Table 8.3 – Lot and Building Requirements for the Employment Zones

8.4 Employment Zone Provisions

8.4.1 Parking Restricted

- a) Notwithstanding any other provision of this By-law, in any E1 or E2 *zone*, a *parking area* or *loading space* as required by this By-law shall not be permitted within:
 - i) the required minimum front yard;
 - ii) the required minimum exterior side yard; and
 - iii) on *lots* less than 0.8 ha in *lot area, parking areas* and *loading spaces* shall not be permitted in the *front yard*.
- b) The provisions of clause a) of this subsection shall not be construed so as to restrict the location of a *driveway*, bicycle parking or pedestrian walkways.

8.4.2 Yard Abutting Residential Zone

Notwithstanding any other *yard* requirement in this By-law, where an E1 or E2 *zone* abuts a Residential *zone*, then a *yard* of 30.0 m minimum shall be provided where the *zones* so abut, of which not less than 6.0 m shall be provided and maintained as *landscaping* in accordance with the requirements of section 3.26 (Planting Strips).

8.4.3 Residential Use Prohibited

Notwithstanding any other provision of the By-law, no *building* shall be *erected*, *altered* or *used* for residential purposes in an E1 or E2 *zone* unless such *building* was legally *used* for that purpose at the date of passing of this By-law.

8.4.4 Gate House (E2 Zone Only)

Notwithstanding the *yard* and *setback* provisions of this By-law, in an E2 *zone*, a gate house shall be permitted in a *front* or *side yard* or in the area between the *street line* and the required *setback*.

8.5 Employment Zone Exceptions

Notwithstanding any other provision of this By-law, the following special provisions shall apply to lands referenced in this table and delineated on Schedule "A". Unless otherwise stated in the table, all other provisions of this By-law shall apply, including the provisions of the parent *zone*.

No.		Exception Schedule "A")	By-law Number(s)	Urban Area	
8.5.1	E	1 Zone Exceptio	ns		
8.5.1.	.1	E1-1	84-88	Schomberg	LPAT Appeal: PL170869
a)	The	e minimum <i>front y</i> a	ard shall be 7.5 i	m.	Section 9 E 1 1 as it relates
b)	The	e <i>yard</i> abutting a F	Future Use (F) zo	one shall be 9.0 m.	Section 8.5.1.1, as it relates to the F (Future Use) zone.
8.5.1.	2	E1-2	86-67	Schomberg	
a)	The	minimum numbe	r of parking spa	ces shall be 17.	
b)	The	e minimum <i>front y</i> a	ard shall be 18.9) m.	
C)	The	e minimum <i>rear ya</i>	ard shall be 10.0	m.	
8.5.1.	.3	E1-3	91-5	Schomberg	
a)	Per	mitted uses shall	be limited to one	e of the uses permitted in the E	1 zone.
b)	A minimum of 61 <i>parking spaces</i> are to be provided based upon a ratio of 1 <i>parking space</i> for each 24.0 m ² of <i>gross floor area</i> for a permitted industrial <i>use</i> , up to a maximum of 1,462.0 m ² and at a ratio of 1 <i>parking space</i> for each 27.0 m ² of <i>gross floor area</i> thereafter.				
8.5.1.	.4	E1-4	91-5	Schomberg	
a)	Per	mitted uses shall	be limited to one	e of the uses permitted in the E	1 zone.
b)	The minimum side yard on the west side only shall be 1.8 m.				
C)	A minimum of 55 <i>parking spaces</i> are provided based upon a ratio of 1 <i>parking space</i> for each 40.0 m ² of <i>gross floor area</i> for a permitted industrial <i>use</i> , up to a maximum of 2,200.0 m ² and at a ratio of 1 <i>parking space</i> for each 270.0 m ² of <i>gross floor area</i> .				

No.		Exception Schedule "A")	By-law Number(s)	Urban Area	
8.5.1.	5	E1-5	2000-71	Schomberg	
a)	Permitted uses are limited to:				
	 manufacturing or industrial undertaking that is conducted and wholly contained in an enclosed <i>building</i> and is not a prohibited <i>use</i> by this By-law; 				
	ii)	commercial u	se incidental to r	manufacturing including warehousing and storage;	
	iii)	business and	professional off	ice;	
	iv)	service indust	ries, excluding p	oublic garage, engine and body repair or paint shop;	
	V)	•	ectrical systems,	master electrician or plumber, the servicing or repair of furnace and oil burners, water and air coolers and	
b)	The	minimum lot fror	<i>tage</i> shall be 15	5.0 m.	
C)		-		side for a <i>structure</i> legally <i>existing</i> shall be 0.6 m. Any a minimum <i>side yard</i> of 6.0 m.	
d)	The	maximum floor a	rea shall be 185	5.0 m ² .	
8.5.1.	6	E1-6	2009-61	Schomberg	
a)	con or h <i>con</i>	The <i>uses</i> permitted are limited to any manufacturing or industrial undertaking that is conducted and wholly contained within an enclosed <i>building</i> and is not considered obnoxious or hazardous by reason of sound, odour, flammability, dust, fumes or smoke and a <i>commercial use</i> incidental to manufacturing including warehousing and indoor storage, an <i>office</i> , or a plumbing shop, sheet metal shop, <i>printing establishment</i> and similar <i>uses</i> .			
b)	The	minimum front y	ard measured fro	om Magnum Drive shall be 7.5 m.	
C)	The	minimum numbe	r of <i>loading spa</i>	ces shall be 0 (zero).	
d)	Any	parking space st	nall be a minimu	m of 16.2 m ² (2.7 m by 6 m).	
e)	The	minimum numbe	r of <i>parking spa</i>	ces shall be 1.0 for each 37.2 m ² of <i>gross floor area</i> .	
8.5.1.	7	E1-7	2007-58	Schomberg	
a)	Per	mitted uses shall	include the uses	s permitted in the E1 zone and the following:	
	i)	Automobile se	ervice station;		
	ii)	Automobile w	ashing establish	iment;	
	iii)				
	iv)	 <i>Retail stores</i> directly related to industry or serving the industrial function and employees of the industrial area; 			
	v) Light service shops;				
	vi)	Personal serv	ice shops;		
	vii)			nich conducts retail sales on the same premise and is serves the industrial function and employees of the	

No.	Exception By-law Urban Area							
	(Schedule "A") Number(s)							
	industrial area;							
	viii) A private or commercial <i>club</i> ;							
	ix) <i>Custom workshop</i> including woodworking or furniture manufacturing;							
	x) Convenience retail store; and							
	xi) Restaurants, including drive-in and take-out.							
b)	Notwithstanding the provisions of this By-law, heavy service shops and automobile body and engine repair shops shall not be permitted.							
C)	Parking areas shall be permitted in the front yard or exterior side yard.							
d)	A minimum <i>planting strip</i> of 6.0 m shall be provided along a <i>Regional street</i> , which shall be provided within and along the entire <i>lot frontage</i> and shall be used for no purpose other than <i>landscaping</i> , but shall not prevent an access <i>driveway</i> .							
e)	Minimum <i>planting strip</i> of 3.0 m shall be provided along a local <i>street</i> , which shall be provided within and along the entire frontage of the <i>lot</i> and shall be used for no purpose other than <i>landscaping</i> , but shall not prevent an access <i>driveway</i> .							
f)	Notwithstanding the provisions of this By-law, the minimum <i>setback</i> for <i>lot lines</i> opposite a public <i>street</i> for all <i>buildings, structures</i> and <i>uses</i> including a <i>parking area</i> shall be 3.0 m except where such yard <i>abuts</i> an existing residential <i>use</i> , in which case the <i>planting strip</i> provisions of this By-law shall apply. Notwithstanding these provisions, any <i>yard</i> or <i>planting strip strip</i> required above shall be maintained.							
g)	All parking areas and driveways shall be surface treated with asphalt.							
h)	The minimum <i>lot area</i> shall be 0.5 ha.							
i)	The minimum <i>lot frontage</i> shall be 40.0 m.							
j)	The minimum <i>exterior side yard</i> shall be 15.0 m.							
k)	The <i>front lot line</i> shall be the <i>lot line</i> that divides the <i>lot</i> from the <i>street</i> but in the case of a <i>corner lot</i> the shorter of the two lines shall be deemed the <i>front lot line</i> , and provided further that in the case of a <i>corner lot</i> which has an abutting <i>sight triangle</i> the centre point of the <i>sight triangle</i> shall be deemed to be the point of intersection of <i>the front lot line</i> and <i>side lot line</i> ; or with two <i>street lines</i> of equal lengths, the <i>lot line</i> that abuts the wider <i>street</i> or abuts a Regional or Provincial road or highway shall be deemed to be the <i>front lot line</i> , and in the case of both <i>streets</i> being under the same jurisdiction and of the same width, the <i>lot line</i> where the principal access to the <i>lot</i> is provided shall be deemed to be the <i>front lot line</i> .							
1)	Where a zone symbol is followed by the Holding (H) provision, no <i>person</i> shall <i>use</i> the land, <i>erect, alter</i> or <i>use</i> any <i>building</i> or <i>structures</i> to which the (H) applies for any <i>use</i> other than the <i>use</i> which existed on the date this By-law was passed, until the (H) is removed in accordance with the <u>Planning Act</u> .							
m)	Council for the <i>Municipality</i> may amend this By-law to remove the (H) Holding symbol from all or parts of the land which are zoned with a Holding (H) symbol, to permit the <i>development</i> of the lands in accordance with the provisions of this By-law, at such time that the following							

No.	(Exception Schedule "A")	By-law Number(s)	Urban Area					
	-			/ant lands/zone(s), have been fulfilled.					
n)	The Holding (H) symbol shall remain for any lands/zone(s) which have not been assigned water and sanitary sewer servicing allocation.								
o)	Тог	emove the Holdir	ng (H) symbol, f	the Region shall have advised the Municipality in writing:					
	i)	 that it is no earlier than six (6) months prior to the expected completion of the Schomberg Sewage Treatment Plant Expansion and the Schomberg Water Supply System Expansion; or, 							
	ii)			<i>nicipality</i> has approved a transfer of servicing allocation to dependent upon the construction of infrastructure; or,					
	 that the Regional Commissioner of Transportation and Works has confirmed servicing allocation for this development by a suitable alternative method; 								
	iv) A Site Plan has been approved by the Municipality and a Site Plan Development Agreement respecting the development of and use of the lands has been executed between the owner(s) and encumbrance(s), if any, of these lands and the Municipali and that such Agreement is registered on title to the lands.								
	v)	Industrial Fac may be requir satisfied that a the by-law an matters detern Site Plan and	ilities and Sens red by the <i>Muni</i> any special/add d/or other meas mined to be neo	of Environment Guidelines for Compatibility between attive Land Uses for the specific use of any lot/block, as <i>icipality</i> , has been completed. The <i>Municipality</i> shall be ditional setbacks or yards above the minimum required by sures to mitigate noise, dust, odour, vibration and similar cessary by the evaluation have been incorporated into the Development Agreement, as required by and to the <i>ty</i> .					
8.5.1	.8	E1-8	2007-58	Schomberg					
a)	Per	mitted uses shall	include uses pe	ermitted in the E1 zone and:					
	i)	A private or c	ommercial <i>club</i>	,					
	ii)	Custom works	shop including v	woodworking or furniture manufacturing; and					
	iii) Light service shops.								
b)	All µ	parking areas and	l <i>driveway</i> s sha	Il be surface treated with asphalt or similar material.					
C)	Requirements for <i>planting strips</i> shall not apply except where this <i>zone</i> abuts a residential <i>use</i> .								
d)	Par	Parking areas shall be permitted in the front yard or exterior side yard.							
	A minimum <i>planting strip</i> of 3.0 m shall be provided along a local <i>street</i> , which shall be provided within and along the entire frontage of the <i>lot</i> and shall be used for no purpose other than <i>landscaping</i> , but shall not prevent an access <i>driveway</i> .								
e)	prov	vided within and a	s <i>trip</i> of 3.0 m sh along the entire	nall be provided along a local <i>street</i> , which shall be frontage of the <i>lot</i> and shall be used for no purpose other					
e) f)	prov thar	vided within and a	s <i>trip</i> of 3.0 m sh along the entire t shall not preve	nall be provided along a local <i>street</i> , which shall be frontage of the <i>lot</i> and shall be used for no purpose other ent an access <i>driveway</i> .					

g) The minimum *lot frontage* shall be 50.0 m.

No.		Exception (Schedule "A")	By-law Number(s)	Urban Area					
h) i)	 Where retail sales accessory to a permitted principal industrial or manufacturing use are permitted, the floor area of the accessory <i>retail use</i> shall not exceed 30% of the <i>gross floor area</i> of the entire unit devoted to the industrial or manufacturing use or a maximum of 930.0 m², whichever is the lesser, and this floor area shall be separated from the rest of the unit by a solid partition. Where a holding (H) symbol is shown, the holding provisions of E1-7 shall apply. 								
-	8.5.1.9 E1-9 (H) N/A King City								
a)	Permitted uses shall include only: i) offices; ii) research, education and training uses; iii) data processing and related facilities; iv) light industrial uses and light manufacturing uses; and v) parks, trails and conservation uses.								
b)		•	•	ted, up to a maximum of the lesser of 465.0 m ² or 10% of nitted <i>industrial</i> or employment <i>uses</i> .					
c)	A p me	harmacy or drug o dical office buildin	dispensary shall g, and the maxi	be permitted provided it is located on the <i>first storey</i> of a mum <i>gross floor area</i> shall be limited to the lesser of <i>rea</i> of the medical <i>office use</i> .					
d)	of 2	79.0 m ² , provided	the hardware r	tore shall be permitted up to a maximum gross floor area tetail store is tied to a principal use or uses within the e retail store is accessory.					
e)	 Accessory restaurants shall be permitted up to a maximum gross floor area of 139.0 m², provided that: i) The restaurant is located in the <i>first storey</i> of the <i>building</i>; ii) There is a maximum of one <i>restaurant</i> in each <i>building</i>; iii) The <i>restaurant</i> is only permitted in a <i>building</i> with <i>office uses</i>; and 								
f)	 iv) Exterior access to the <i>restaurant</i> is not provided. f) Employment <i>uses</i> shall be subject to a Holding (H) symbol. Until such time as the Holding symbol is lifted, only <i>existing uses</i> are permitted. The Council for the <i>Municipality</i> may amend this By-law to remove the Holding – "H" symbol provided the <i>Municipality</i> has confirmed that satisfactory arrangements have been made with respect to the sanitary servicing of the use, and Site Plan Control Approval under Section 41 of the <i>Planning Act</i> has been obtained, together with a related Site Plan Development Agreement. 								
8.5.1	.10	E1-10 (H)	N/A	King City					
a)	Per	mitted uses shall	include only:						

No.		cception By-law Urban Area chedule "A") Number(s)
	i)	offices;
	ii)	research, education and training <i>uses</i> ;
	iii)	data processing and related facilities;
	iv)	light industrial uses and light manufacturing uses; and
	iv)	parks, trails and conservation uses.
b)	of gro	dition to the permitted uses under clause a) of this subsection, a maximum of 3,716.0 m ² oss <i>floor area</i> for <i>commercial uses</i> shall be permitted on lands zoned E1-10. Of this mum:
	i)	A maximum of 279.0 m ² shall be permitted for <i>convenience retail stores</i> .
	ii)	A maximum of 279.0 m ² shall be permitted for computer software stores.
	iii)	An office supply store shall be permitted.
	iv)	A maximum of 372.0 m ² shall be permitted for no more than one <i>financial institution</i> .
	V)	A maximum of 372.0 m ² shall be permitted for <i>print establishments</i> .
	vi)	A maximum of 372.0 m ² shall be permitted for <i>child care centres</i> .
	vii)	A fitness centre shall be permitted.
	viii)	A maximum of 465.0 m ² shall be permitted for a maximum of three <i>restaurants</i> . Of this, only one <i>restaurant</i> shall be permitted to include a <i>drive-through</i> .
	ix)	A maximum of 372.0 m ² shall be permitted for personal service shops.
	x)	Automated banking machines shall be permitted.
C)	For th perm	ne purposes of clarifying clause b) of this subsection, the following <i>uses</i> shall not be itted:
	i)	food stores, grocery stores and supermarkets;
	ii)	department stores or other general merchandise stores, and retail warehouse uses;
	iii)	retail stores;
	iv)	service commercial uses;
	v)	home improvement centres, building centres, garden centres, or any combination of these <i>uses</i> ;
	vi)	tires, batteries, automotive parts and/or accessories stores;
	vii)	automobile service stations, automobile repair garages, automobile body repair garages, automobile sales and service establishments and automobile washing establishments;
	viii)	open storage and open product display;
	ix)	storage depots; and
	x)	new uses which include the storage or manufacture of materials or use of petroleum- based fuels and/or solvents; pesticides, herbicides, fungicides or fertilizers; construction equipment; inorganic chemicals; road salt and contaminants as identified

No.		Exception Schedule "A")	By-law Number(s)	Urban Area			
		by the Provinc waste, and wa storage and a	ce; the generations the generation of the genera	on and storage of hazardous waste or liquid industrial es and facilities; organic soil conditioning sites and the icultural and non-agricultural source organic materials; al facilities.			
d)	d) Employment uses and ancillary uses shall be subject to a Holding (H) symbol. Until such tin as the Holding symbol is lifted, only existing uses are permitted. The Council for the <i>Municipality</i> may amend this By-law to remove the Holding – "H" symbol in accordance with the following provisions:						
	i)	that satisfacto of the use, an	ry arrangements d Site Plan Cont	emoved at such time as the <i>Municipality</i> has confirmed s have been made with respect to the sanitary servicing trol Approval under Section 41 of the <u>Planning Act</u> has a related Site Plan Development Agreement.			
	ii)	•	ymbol may be re ith the following	emoved to permit the ancillary <i>commercial uses</i> in provisions:			
		to two 1,858.	restaurants, sha	m ² of permitted ancillary <i>commercial uses</i> , including up all be permitted only upon construction and occupation of <i>mployment</i> and <i>institutional uses</i> on lands zoned E1-9,			
		only u	pon construction	permitted ancillary <i>commercial uses</i> shall be permitted and occupation of a further 1,858.0 m ² of employment E1-9, E1-11 or E1-12.			
		permit	ted to be constru	m ² of permitted ancillary commercial <i>uses</i> shall be ucted only upon construction and occupation of a further ment <i>uses</i> on lands zoned E1-9, E1-11 or E1-12.			
8.5.1	.11	E1-11 (H)	N/A	King City			
a)		of the provisions α itional permitted ι		shall apply, except that institutional uses shall be			
b)	The	provisions of the	E1-9 zone shall	apply with respect to the holding symbol.			
8.5.1	.12	E1-12 (H)	N/A	King City			
a)	All (i)	•	ness centre and	shall apply, except that: recreational facilities for private use shall be additional			
	ii)	•	n <i>height</i> shall be	20.0 m.			
	iii)	The minimum	interior side yar	d shall be 4.5 m.			

No.		Exception Schedule "A")	By-law Number(s)	Urban Area				
8.5.2 E2 Zone Exceptions								
8.5.2.1		E2-1	2007-58	Schomberg				
a)	Permitted uses shall include those uses in the E2 zone, as well as <i>light service shops</i> , private or commercial <i>clubs</i> and <i>custom workshops</i> including woodworking or furniture manufacturing.							
b)	All į	parking areas and	l <i>driveway</i> s shall	be surface treated with asphalt.				
c)	Pla	nting strip require	ments shall not a	apply except where the <i>zone</i> abuts a residential use.				
d)	with	in and along the	entire frontage o	be provided along a local <i>street</i> , which shall be provided of the lot and shall be used for no purpose other than access driveway.				
e)	The	minimum lot are	a shall be 0.35 h	a.				
f)	The	minimum lot fror	ntage shall be 50	.0 m.				
g)	The	minimum exterio	or side yard shall	be 15.0 m.				
h)	The front lot line shall be the lot line that divides the lot from the street but in the case of a corner lot the shorter of the two lines shall be deemed the front lot line, and provided further that in the case of a corner lot which has an abutting sight triangle the centre point of the sight triangle shall be deemed to be the point of intersection of the front lot line and side lot line; or with two street lines of equal lengths, the lot line that abuts the wider street or abuts a Regional or Provincial road or highway shall be deemed to be the front lot line, and in the case of both streets being under the same jurisdiction and of the same width, the lot line where the principal access to the lot is provided shall be deemed to be the front lot line.							
i)	Where retail sales <i>accessory</i> to a permitted principal industrial or manufacturing use are permitted, the <i>gross floor area</i> of the <i>accessory retail use</i> shall not exceed 30% of the <i>gross floor area</i> of the entire unit devoted to the industrial or manufacturing use or a maximum of 930.0 m ² , whichever is the lesser, and this <i>gross floor area</i> shall be separated from the rest of the unit by a solid partition.							
j)	Wh	ere a holding (H)	symbol is shown	n, the holding provisions of E1-7 shall apply.				
8.5.2.2		E2-2	2007-58	Schomberg				
a)	The provisions of E2-1 shall apply, except that the minimum <i>lot area</i> shall be 1.0 ha.							
L-)	A community control shall be permitted							

b) A *community centre* shall be permitted.

Part 9 | Other Zones

9.1 List of Other Zones

For convenience purposes, the Other *zones*, as defined in Table 5.1, are also shown in Table 9.1.

Table 9.1 – Other Zones

Zone		Zone Symbol
Other Zones		
i)	Institutional	I
ii)	Future Use	F
iii)	Open Space	OS
iv)	Environmental Protection	EP

LPAT Appeal: PL170869

Table 9.1 (ii)

Table 9.2 as it relates to the F (Future Use zone only.

9.2 Permitted Uses

No *person* shall *use* any *lot*, *building* or *structure* for any purpose except for one or more of the *uses* as permitted in accordance with Table 9.2. *Uses* permitted in the Other *zones* are denoted by the symbol "•" in the column applicable to that *zone* and corresponding with the row for a permitted *use* in Table 9.2.

Table 9.2 – Uses Permitted in the Other Zones

Use		I	F	os	EP (4)
Agricultural use	(1) (2)		•	•	
Cemetery		•			
Child care centre		•			
Club		•			
Commercial greenhouse	(1) (2)		•		
Community centre		•			
Community garden	(3)	•		•	
Farmer's market		•			
Farm greenhouse	(1) (2)		•		
Hospital		•			

Part 9 | Other Zones

Use		-	F	OS	EP (4)
Institutional residence	(3)	•			
Institutional uses		•			
Long-term care home		٠			
Nursery	(1)		•		
Place of assembly		٠			
Place of worship		٠			
Private park		٠		•	
Private school		•			
Public park		•		•	
Public school		•			
Recreational use		•		•	
Retirement home		•			
Single detached dwelling	(1) (4)		•		
Tourist information centre		•			
Conservation uses		•	•	•	•
Trail		•	•	•	•
Specified Accessory Uses					
Accessory dwelling unit	(3)	•			
Accessory retail	(3)	٠			
Bed and breakfast	(1) (3)		•		
Farm produce stand	(1)		•		
Home occupation	(1) (3)		•		
Private home day care	(1) (3)		•		

Special Provisions:

- (1) Only legally *existing uses* are permitted.
- (2) This use or activities associated with this use may be subject to restrictions under the provisions of section 3.41 – Wellhead Protection Areas, where included on Schedule "B".

- (3) This use is subject to special provisions under Part 3.
- (4) Permitted uses in the EP Zone as it applies to portions of King City may include other uses, as provided in accordance with the provisions for the Oak Ridges Moraine Conservation Plan Area under Section 3.21. This may include previously authorized single detached dwellings in accordance with this Bylaw and Part 1, Section 7 of the Oak Ridges Moraine Conservation Plan.

9.3 Lot and Building Requirements

No *person* shall within any Other *zone use* any *lot*, or *erect*, *alter* or *use* any *building* or *structure* except in accordance with Table 9.3.

Requirement	I	F	OS	EP
Minimum <i>Lot Area</i> 1,900.		10.0 ha	N/A	N/A
Minimum Lot Frontage	30.0 m	180.0 m	N/A	N/A
Minimum Front Yard	7.5 m	15.0 m (<i>detached</i> <i>dwelling</i>) 18.0 m (other <i>uses</i>)	9.0 m	N/A
Minimum Rear Yard	15.0 m	23.0 m	9.0 m	N/A
Minimum Interior Side Yard 4.5 m or ½ height of main building, whichever is greater		9.0 m	9.0 m	N/A
Minimum Exterior Side Yard	7.5 m	15.0 m	9.0 m	N/A
Maximum <i>Lot Coverage</i> 30%		20% (60% for commercial or farm green- houses)	20%	N/A
Maximum Height	11.0 m	11.0 m	N/A	N/A

Table 9.3 – Lot and Building Requirements for the Other Zones

LPAT Appeal: PL170869

Table 9.3 as it relates to the F (Future Use zone only.

9.4	Other Zone Provisions	LPAT Appeal: PL170869	
9.4.1	Existing Uses in the F Zone	Section 9.4 as it relates to the F (Future Use zone	
	In the F zone, only legally existing uses are permitted.	only.	

9.4.2 Existing Uses to Continue (EP Zone)

Where a *building* or *structure* had previously been legally *erected* and/or land legally *used* at the date of the passing of this By-law, such *buildings* and lands may continue to be *used* for the same purposes, but shall not be *enlarged*. Where these *zones* are regulated by a Conservation Authority, any proposed works may be subject to the applicable regulation as described under section 3.38.

9.5 Other Zone Exceptions

Notwithstanding any other provision of this By-law, the following special provisions shall apply to lands referenced in this table and delineated on Schedule "A". Unless otherwise stated in the table, all other provisions of this By-law shall apply, including the provisions of the parent *zone*.

No.	Exception (Schedule "A")	By-law Number(s)	Urban Area				
9.5.1	I Zone Exceptions	;					
9.5.1.1	I-1	95-104	Schomberg				
a)	The minimum <i>side ya</i>	ard on the east s	side shall be 1.7 m.				
	b) The <i>parking spaces</i> shall be provided on the basis of one space for each 17.8 m ² of ground floor area for the initial 250.0 m ² of ground floor area and in accordance with the provisions of this By-law for any additional floor area.						
9.5.1.2	I-2	88-86	Schomberg				
	<i>ment home</i> and <i>acce</i> g requirements:	essory uses, bui	Idings and structures shall be permitted subject to the				
a) ·	The minimum <i>lot area</i>	a shall be 6.8 ha	a.				
b)	The minimum lot from	ntage shall be 18	3 0 m.				
c) .	The minimum <i>front y</i> a	ard for a principa	al <i>building</i> or <i>structure</i> shall be 13 0 m.				
d) .	The minimum <i>rear ya</i>	ard for a principa	al <i>building</i> or <i>structure</i> shall be 35.0 m.				
e)	The minimum side yard for a principal building or structure on the west side only, shall be 3.0 m.						
	The minimum <i>side yard</i> for a principal <i>building</i> or <i>structure</i> , on the east side only, shall be 20.0 m.						
g) .	The maximum <i>floor a</i>	area for a princip	al <i>building</i> or structure shall be 1,400 m ² .				
h) [·]	The maximum <i>lot co</i> u	/erage shall be a	850.0 m ² .				

No.	Exception (Schedule "A")	By-law Number(s)	Urban Area		
i)	· ·		and structures shall be 11.0 m.		
j)	The maximum number of persons boarded and lodged shall be 32.				
k)	Each habitable suite shall have a minimum floor area of 18.0 m^2 and each habitable suite shall provide a minimum floor area of 9.0 m^2 per person.				
I)	Notwithstanding the provisions above, <i>accessory buildings</i> or <i>structures</i> may be located closer to the <i>front lot line</i> and <i>side lot line</i> than a principal <i>building</i> or <i>structure</i> provided that:				
	i) The minimum <i>front yard</i> shall be 75.0 m;				
	ii) The minimum <i>rear yard</i> shall be 15.0 m; and				
	iii) The minimum <i>side yard</i> shall be 10.0 m.				
m)	Notwithstanding the provisions above, no habitable <i>buildings</i> or <i>structures</i> shall be located within 9.0 m from the top-of-bank or 15.0 m measured horizontally, whichever is the greater, from the edge of any watercourse or body of water.				
n)	The minimum number of <i>parking spaces</i> shall be 34.				
9.5.1.3	3 I-3	88-14	Schomberg		
a)	The uses permitted shall include a sewage pumping station, standby generator, parking area and accessory uses.				
b)	For the purposes of calculating the <i>lot</i> and <i>building</i> requirements under the I-5 zone, abutting lands which are under the same ownership as the subject lands may be used in any calculation to satisfy these requirements.				
c)	The minimum <i>lot area</i> shall be 1,800.0 m ² .				
d)	The minimum <i>front yard</i> shall be 5.0 m.				
e)	The minimum <i>rear yard</i> shall be 4.5 m.				
f)	The minimum <i>side yard</i> shall be 3.0 m.				
9.5.2	F Zone Exceptions				
9.5.2.1	F-1	2012-157	King City		
a)	Two existing single detached dwellings shall be permitted.				
b)	The minimum <i>lot area</i> shall be 2.5 ha.				
c)	The minimum <i>lot frontage</i> shall be 70.0 m.				
d)	The location of the <i>buildings</i> , <i>structures</i> and <i>dwellings</i> existing on the day of the passing of this By-law shall be permitted to continue, and may be expanded, <i>enlarged</i> , or reconstructed, but all other provisions of this By-law shall apply.				
9.5.2.2	2 F-2	N/A	King City		
9.5.2.2 a)	F-2 Agricultural uses sha		King City		

No.	Exception (Schedule "A")	By-law Number(s)	Urban Area		
9.5.3	OS Zone Exceptions				
None at this time					
9.5.4	EP Zone Exceptions				
None at this time					

Part 10 | Effective Date

10.1 By-laws Repealed

All existing Zoning) By-laws adopted under the <u>Planning Act</u>, as amended, as they apply to any part of the *defined area*, are hereby repealed.

10.2 Effective Date

The By-law shall come into force on the date of its final passing.

READ a **FIRST** and **SECOND** time this 26th day of June, 2017.

READ a **THIRD** time and **FINALLY PASSED** this 26th day of June, 2017.

Steve Pellegrini Mayor

Kathryn Moyle Clerk